

Government of Nepal Ministry of Urban Development



NEPALNational Report



October 2016



Government of Nepal Ministry of Urban Development

Third United Nations Conference on Housing and Sustainable Urban Development (Habitat III)

NEPAL

National Report

©2016 Government of Nepal, Ministry of Urban Development.

Citation:

MoUD, 2016. Third United Nations Conference on Housing and Sustainable Urban Development (Habitat III) – Nepal National Report. Kathmandu: Government of Nepal, Ministry of Urban Development.

Cover photo: Residential development in Lalitpur district of Kathmandu Valley (by Kirti K. Joshi).

Government of Nepal

Hon'ble Arjun Narasingha K C Minister Ministry of Urban Development Singhadurbar, Kathmandu, Nepal



Phone: 977-1-4211792 (Off.) Fax: 977-1-4211873 (Off.) Phone: 977-1-4353270 (Res.) Website: www.moud.gov.np

Ref .No.:

Message



The Third United Nations Conference on Housing and Sustainable Urban Development (Habitat III) is taking place two decades after Habitat II held in 1996 in Istanbul where member states, including Nepal,

pledged to work towards achieving adequate shelter for all and ensuring sustainable human settlements development in an urbanizing world, and reaffirmed their commitment to the realization of the right to housing. It is time to assess our progress against the commitments we then made.

For the past few decades, Nepal has been experiencing rapid pace of urbanization, driven primarily by the rural-to-urban migration of the people in search of better livelihoods and economic opportunities. Since urbanization of the rural areas unleashes development potentials by making yet untapped resources available, the Government of Nepal recognizes this process as an opportunity for the overall economic development of the country.

There are, however, a host of challenges to overcome including housing supply and affordability; provision of adequate urban infrastructure and services; employment opportunities; safety and security; protection of environment; and inclusiveness, among others.

With the promulgation of the Constitution of Nepal in 2015, the country is on a new journey towards equality, prosperity and justice. Implementation of the new Constitution will depend on the role that cities and human settlements will be playing. They ought to shoulder bigger responsibilities including, for instance, ensuring right to housing, which is now enshrined in the Constitution as a fundamental right. With social and political achievements on hand, it is also high time to focus our collective energy on physical planning and development. Planned and strategic investments in cities are not only important for urban dwellers but also instrumental in harnessing rural-urban linkage potentials in reducing poverty and regional disparity. Besides implementing the new Constitution, we are also moving towards achieving the Sustainable Development Goals with lessons learnt from our experiences with the Millennium Development Goals, I am pleased to see that the National Report has dwelt on our domestic priorities while addressing international commitments.

It is a matter of pride that the National Report has been prepared after a series of intensive consultation with key stakeholders. I congratulate Mr. Deependra Nath Sharma, Secretary at the Ministry of Urban Development and his entire team, for their dedicated efforts in producing the National Report which, I am sure, will guide us in our pursuit of sustainable urban development in the coming decades.

Arjun Narasingha KC

Minister for Urban Development



Ref. No .:-

MINISTRY OF URBAN DEVELOPMENT

Phone : \[\begin{cases} 4211693 \\ 4211883 \\ 4211673 \end{cases} \]

Fax: 977-1-4211873

Singhadurbar, Kathmandu, Nepal

Foreword



Today more than half of the world population live in cities. In Nepal, nearly two persons out of five now live in municipalities. The urban share in the national population has increased rapidly with the rural-to-urban

migration and declaration of new municipalities as the major driving factors.

With the increasing role of cities and human settlements in the overall development of the nation, our municipal areas require and deserve more strategic investments than ever before. With this on mind, the Ministry of Urban Development (MoUD) prepared National Urban Development Strategy (NUDS) to realize the vision of achieving balanced and prosperous national urban system following the National Urban Policy, 2007. Building on these policy documents, learning from the past experiences, and addressing national and international commitments, this National Report has evolved, and the MoUD proudly presents it to the Third United Nations Conference on Housing and Sustainable Urban Development, 2016 (Habitat III).

The Habitat Agenda of Istanbul (Turkey, 1996) set twin goals of achieving adequate shelter for all and ensuring sustainable human settlements development in an urbanizing world. The National Report for Habitat III begins with the review of Nepal's progress on the Habitat Agenda; identifies key issues and challenges;

and presents Nepal's New Urban Agenda. The New Urban Agenda is guided by national and international commitments, in particular to the Sustainable Development Goal 11 ("make cities and human settlements inclusive, safe, resilient and sustainable") of the 2030 Agenda for Sustainable Development.

The National Report has been prepared through rigorous consultations with various stakeholders and experts. It is now time to move towards realization of the New Urban Agenda, which requires partnerships based on multi-sectoral engagement, participation, and collaboration. Sustainable urban development is our national goal and shared responsibility. I am confident that the implementation of the New Urban Agenda receives the same level of enthusiastic support from all stakeholders as was received during its formulation stage.

As the Chair of the Steering Committee formed for the preparation of the National Report, I feel fortunate to have a competent and hardworking team to successfully accomplish the task. I would like to thank Mr. Shiva Hari Sharma, Joint Secretary and Mr. Suman Salike, Senior Divisional Engineer at the MoUD, for bringing stakeholders and experts together for the formulation of our New Urban Agenda and producing the National Report. Thanks are also due to the team led by Dr. Jibgar Joshi and all other contributors to the preparation of the Report.

Deependra Nath Sharma

Secretary, Ministry of Urban Development



Government of Nepal MINISTRY OF URBAN DEVELOPMENT

Phone : 4211693 4211883 4211673

Ref. No .:-

Singhadurbar, Kathmandu, Nepal

Acknowledgement



In resolution 66/207 and in line with the bi-decennial cycle (1976, 1996 and 2016), the United Nations General Assembly decided to convene the Third United Nations Conference on Housing and Sustainable Urban Development (Habitat III) in 2016

in Quito, Ecuador to reinvigorate the global commitment to sustainable urbanization, and to focus on the implementation of a New Urban Agenda, building on Habitat II Agenda and Istanbul Declaration, 1996.

A 30-member National Habitat Committee was formed under the Chair of Honorable Minister for Urban Development for the preparation of Habitat III. A 16-member Steering Committee was formed under the leadership of the Secretary at the Ministry of Urban Development (MoUD). Likewise, a Technical Committee comprising eight members was formed with myself as its chair. The National Report has been prepared under its guidance.

The process of preparing the Report has been consistently interactive and consultative, involving key stakeholders. Five Consultative Forums (professional organizations; NGOs, CBOs and civil society; local authorities; youth; and private sector) were formed to make the overall process as consultative and inclusive as possible. Discussions held in these forums contributed to the creation of knowledge base and helped obtain views of the various sectors of the society. A national workshop was organized on 8 July 2016 to consolidate feedback from the key stakeholders received on earlier drafts. The drafts were also shared on the MoUD website for wider feedback. A validation workshop was organized on 26 August 2016. The National Report for Habitat III is thus a product of the collective effort of many agencies and individuals.

The Report documents overall achievements of the Habitat II Agenda, and focuses on the issues and

future challenges in the implementation of New Urban Agenda for the next 20 years.

I am indebted to Mr. Deependra Nath Sharma, Secretary at the MoUD for his guidance and directives throughout the process. I am thankful to Mr. Padma Kumar Mainalee, Joint Secretary and Mr. Suresh Prakash Acharya, Former Secretary who chaired the Technical Committee prior to my assumption of the position. My special thanks go to Mr. Suman Salike, Senior Divisional Engineer, who has worked as Habitat III program officer in Habitat III secretariat at the MoUD and for his tireless effort and dedication from the very beginning of the report preparation, and to Ms. Monika Maharjan, Engineer, for providing excellent support in event organization, knowledge management, and communication. I would like to thank Mr. Padma Sunder Joshi, National Programme Manager, UN-Habitat Nepal for his cooperation.

A team of experts led by Dr. Jibgar Joshi has prepared and finalized the National Report. The team consisted of Dr. Kirti Kusum Joshi (expert, Urban Planning and Urban Governance), Ms. Sangeeta Singh and Dr. Sunil Babu Shrestha (experts, Urban Environment and Housing), and Mr. Sanjaya Uprety and Mr. Dibyeshwor Shrestha (experts, Urban Demography and Urban Economy). The experts' team was supported by urban planners Mr. Rajendra Man Shrestha and Ms. Barsha Chitrakar. The team deserves special thanks. I would also like to appreciate the role played by the five Consultative Forums, in particular, their respective coordinators and member secretaries, in making the process participatory.

Finally, I would like to thank all those who were involved directly or indirectly in the preparation of the National Report with a belief that this collaboration will continue during the implementation of the New Urban Agenda.

Shiva Hari Sharma

Chair, Technical Committee
Joint Secretary, Ministry of Urban Development

Table of Content

List (of Tables	iii
List	of Figures	iii
Acro	onyms	iv
Exec	cutive Summary	1
सारां	रा	7
I. IN	TRODUCTION	13
II. IS	SSUES AND CHALLENGES FOR A NEW URBAN AGENDA	17
1.	URBAN DEMOGRAPHY	18
1.1	Managing rapid urbanization	18
1.2	Managing rural-urban linkages	19
1.3	Addressing urban youth needs	20
1.4	Responding to the needs of the aged	21
1.5	Integrating gender in urban development	22
1.6	Challenges experienced and lessons learnt	23
1.7	Future challenges and issues to be addressed by a New Urban Agenda	25
2.	LAND AND URBAN PLANNING	28
2.1	Ensuring sustainable urban planning and design	28
2.2	Improving urban land management, including addressing urban sprawl	29
2.3	Enhancing urban and peri-urban food production	30
2.4	Addressing urban mobility challenges	31
2.5	Improving technical capacity to plan and manage cities	32
2.6	Challenges experienced and lessons learnt	33
2.7	Future challenges and issues to be addressed by a New Urban Agenda	34
3.	ENVIRONMENT AND URBANIZATION	37
3.1	Addressing climate change	37
3.2	Reducing disaster risk	38
3.3	Reducing traffic congestion	39
3.4	Reducing air pollution	40
3.5	Challenges experienced and lessons learnt	41
3.6	Future challenges and issues to be addressed by a New Urban Agenda	44
4.	URBAN GOVERNANCE AND LEGISLATION	47
4.1	Improving urban legislation	47
4.2	Ensuring decentralization and strengthening local authorities	48
4.3	Improving participation and human rights in urban development	49

4.4	Enhancing urban safety and security	50
4.5	Improving social inclusion and equity	52
4.6	Challenges experienced and lessons learnt in these areas	53
4.7	Future challenges and issues to be addressed by a New Urban Agenda	54
5.	URBAN ECONOMY	57
5.1	Improving municipal/local finance	57
5.2	Strengthening and improving access to housing finance	58
5.3	Supporting local economic development	59
5.4	Creating decent jobs and livelihoods	60
5.5	Integrating urban economy into national development policy	61
5.6	Challenges experienced and lessons learnt	61
5.7	Future challenges and issues to be addressed by a New Urban Agenda	62
6.	HOUSING AND BASIC SERVICES	65
6.1	Upgrading and preventing slums	65
6.2	Improving access to adequate housing	66
6.3	Ensuring sustainable access to safe drinking water	67
6.4	Ensuring sustainable access to basic sanitation and drainage	69
6.5	Improving access to clean domestic energy	70
6.6	Improving access to sustainable means of transport	
6.7	Challenges experienced and lessons learnt	73
6.8	Future challenges and issues to be addressed by a New Urban Agenda	74
III. (CONCLUDING REMARK	77
Anno	ex A: CASE STUDIES	83
Anno	ex B: PLAN OF ACTION	103
I.	Urban Demography	104
II.	Land and Urban Planning	107
III.	Environment and Urbanization	111
IV.	Urban Governance and Legislation	115
V.	Urban Economy	116
VI.	Housing and Basic Services	119
Anno	ex C: INDICATORS	125
Refe	rence and Bibliography	128
Natio	onal Steering Committee for the Preparation of Habitat III Nepal National Report	131
Tech	nical Committee for the Preparation of Habitat III Nepal National Report	132
Cons	sultative Forums for the Preparation of Habitat III Nepal National Report	132
Habi	tat III Nepal National Report Preparation Team	133

List of Tables

Table 1: Urbanization in Nepal	18
Table 2: Some aspects of urban management in the context of inclusiveness and susta	
Table 3: Road length and road density in urban area by development regions, 2011	72
Table 4: Status of People's Housing Program	88
List of Figures	
Figure 1: Urbanization promotion and restriction area	35
Figure 2: Comparative advantages of economic regions	60
Figure 3: The results chain	81
Figure 4: Institutional framework	85
Figure 5: Program implementation process	86
Figure 6: Plot division in Gongabu Land Pooling Project	96
Figure 7: Official process of land pooling	97

Acronyms

ADB Asian Development Bank
BOT Build-operate-transfer
BRT Bus rapid transit
BS Bikram Samvat

CBO Community-based organization

CCC Climate Change Council

CCED City Cluster Economic Development

CDR Central Development Region
CWG Cross-cutting working group
DDC District Development Committee
DoA Department of Archaeology
DRR Disaster risk reduction

DUDBC Department of Urban Development and Building Construction

DWIDP Department of Water Induced Disaster Prevention

EAP Economically active population
EbA Ecosystem-based adaptation
EDR Eastern Development Region

EFLG Environment-Friendly Local Governance

EPF Employee Provident Fund

EPI Environment Performance Index

EST Environmentally Sustainable Transport

FNCCI Federation of Nepalese Chamber of Commerce and Industry

FWDR Far-Western Development Region

FY Financial year

GDP Gross Domestic Product

GESI Gender equality and social inclusion

GRBPG Gender Responsive Budget Preparation Guidelines

HALT House and land tax

HUB Housing, urban development, and building

IAP Integrated action planning

ICT Information and communication technology

IPT Integrated property tax

IUDP Integrated Urban Development ProjectJICA Japan International Cooperation Agency

KSUTP Kathmandu Sustainable Urban Transport Project

KUKL Kathmandu Upatyaka Khanepani Limited KVDA Kathmandu Valley Development Authority

LAPA Local Adaptation Plans of Action

LDC Least developed country

LDF Local development fee

LED Local economic development

LGDCP Local Governance and Community Development Programme

lpcd liter per capita per day
LRN Local road network
LRT Land revenue tax
LSG Local Self-Governance

MCCICC Multi-stakeholder Climate Change Initiative Coordination Committee

CCPCC Climate Change Program Coordination Committee
MCPM Minimum Conditions and Performance Measures

MDG Millennium Development Goal

MLD Million liter per day
MoEn Ministry of Energy
MoF Ministry of Finance

MoFALD Ministry of Federal Affairs and Local Development

MoGA Ministry of General Administration

MoHA Ministry of Home Affairs

MoHPP Ministry of Housing and Physical Planning

MoI Ministry of Industry

MoLRM Ministry of Land Reform and Management MoPE Ministry of Population and Environment

MoPIT Ministry of Physical Infrastructure and Transport

MoST Ministry of Science and Technology MoUD Ministry of Urban Development

MoWCSW Ministry of Women, Children and Social Welfare

MoPPW Ministry of Physical Planning and Works MoWSS Ministry of Water Supply and Sanitation

MRT Mass rapid transit

MSIP Multi-sectoral investment plan
MTMP Municipal Transport Master Plan
MWDR Mid-Western Development Region

NAP National Adaptation Plan

NAPA National Adaptation Programme of Action

NBC National Building Code

NCCSP Nepal Climate Change Support Program

NHDFC Nepal Housing Development and Finance Company

NUDS National Urban Development Strategy

NUP National Urban Policy, 2007 NWSC Nepal Water Supply Corporation

ODF Open Defecation Free

OSR Own source revenue

PEDP Physical and environment development plan

PPP Public-private partnership

PPPP People-public-private partnership
PRSP Poverty Reduction Strategy Paper

PWD Person with disability
R&D Research and development

Rs. Nepali Rupee(s)

RSLUP Risk sensitive land use plan

RUPP Rural Urban Partnership Programme SDG Sustainable Development Goal

SPCR Strategic Program for Climate Resilience

SRN Strategic road network

STUEIP Secondary Towns Urban Environment Improvement Project

TDC Town Development Committee
TDF Town Development Fund
TOD Transit-oriented development

TPIC Town Planning Implementation Committee

TWG Thematic working group
TYIP Three-Year Interim Plan

udle Urban Development through Local Effort UEIP Urban Environment Improvement Project

UER Urban economic region

UGDP Urban Governance and Development Program
UNCRD United Nations Centre for Regional Development

UNFCCC United Nations Framework Convention on Climate Change

USD United States Dollar

VDC Village Development Committee
WASH Water, sanitation and hygiene
WDR Western Development Region
WHO World Health Organization

YSEF Youth and Small Entrepreneur Self Employment Fund

EXECUTIVE SUMMARY

Habitat III is the 2016 United Nations Conference on Housing and Sustainable Urban Development. In resolution 66/207 and in line with the bi-decennial cycle (1976, 1996 and 2016), the United Nations General Assembly decided to convene the Habitat III conference to reinvigorate the global commitment to sustainable urbanization, and to focus on the implementation of a New Urban Agenda, building on the 1996 Habitat Agenda of Istanbul adopted in Habitat II (3-14 June 1996).

The 1996 Habitat (Habitat II) Agenda set the twin goals of "achieving adequate shelter for all" and "ensuring sustainable human settlements development in an urbanizing world".

This National Report of Nepal has been primarily prepared for Habitat III following the given guidelines. The Report makes an assessment of the overall achievements of the 1996 Habitat Agenda, focuses on the issues and challenges in relation to six key areas, provides a Plan of Action as a transformative response to future challenges, and presents a New Urban Agenda for the next 20 years. The six key areas are: urban demography; land and urban planning; and urbanization; environment urban governance and legislation; urban economy; and housing and basic services.

The process of report preparation has been consistently participatory, interactive and consultative, involving key stakeholders including government agencies, local bodies, private sector, civil societies, and academia. The draft report was presented and discussed in a workshop widely participated by stakeholders; and first-hand feedbacks were received. The final validation workshop was organized on August 26, 2016.

Habitat III

Habitat III builds on the work from Habitat II to the recently agreed global frameworks, including the 2030 Agenda for Sustainable Development, the Sendai Framework for Disaster Risk Reduction 2015-2030, the Paris Agreement on Climate Change, and the Addis Ababa Action Agenda of the Third International Conference on Financing for Development.

The Habitat II Agenda on "Sustainable human settlements development in an urbanizing world"

covered issues related to, among others, sustainable land use; social development; environmental sustainability; sustainable energy use; sustainable transport and communication systems; conservation and rehabilitation of historical and cultural heritage; improvement of urban economies; balanced development of settlements in rural regions; and disaster prevention, mitigation and preparedness, and post-disaster rehabilitation capabilities.

The Millennium Development Goals (MDGs) aimed at addressing the concerns of human settlements. Part of the MDG 7 dealt with reducing the number of slum dwellers by half. The Johannesburg Plan of Implementation adopted by the World Summit on Sustainable Development, 2002 calls for achieving a significant improvement in the lives of at least 100 million slum dwellers by 2020, as proposed in the Cities Without Slums Initiative.

The 2030 Agenda for Sustainable Development includes 17 Sustainable Development Goals (SDGs) and 169 associated targets. The SDG 11 addresses urban areas, aiming to "make cities and human settlements inclusive, safe, resilient and sustainable." Targets by 2030 include, among others, ensure access for all to adequate, safe and affordable housing and basic services and upgrade slums; provide access to safe, affordable and sustainable transport systems for all, improving road safety and expanding inclusive public transport; enhance inclusive and sustainable urbanization and capacity for participatory development; reduce the adverse per capita environmental impact of cities; and provide universal access to safe, inclusive, accessible, and green public spaces.

The SDG 11 is interlinked with other goals: ending poverty; ending hunger; ensuring healthy ensuring education opportunities: achieving gender equality; availing water and sanitation for all; ensuring inclusive and sustainable economic growth with decent work for all; building infrastructure for sustainable industrialization: ensuring sustainable consumption and production patterns: combating climate change; promoting peaceful and inclusive societies; and strengthening means of implementation.

The New Urban Agenda

Cities are human creations; places in which we enable ourselves to lead peaceful, healthy, prosperous, and free lives with full respect of human rights for all. They are places in which we aim to achieve gender equality, reduce poverty, create jobs, and generate equitable prosperity.

Cities present an opportunity for everyone to commit to share resources and space in a way that ensures lasting protection of the planet and its natural resources. Cities are the embodiment of the human spirit, where we determine our rights and responsibilities, both as individuals and collectively. However, people and their activities are increasingly concentrated in cities with growing environmental impact that has threatened the very existence of the planet Earth.

The New Urban Agenda for Nepal is expected to harness urban areas as a critical means to banish poverty, promote inclusive growth, and achieve sustainable development. While harnessing and unlocking rural resources and potentials, cities have extended markets and provided services and goods to the outlying villages and remote areas.

To be sustainable, urbanization ought to be based on the judicious and equitable extraction of resources from the outlying regions to create employment and improve social opportunities. The distributive role of cities should be enhanced through providing services broadly, including to the population of associated regions through sustainable transport networks, systematic integration of migrants into the urban economy, regulating access to outside entrepreneurs, and investments with cost recovery in environmental services for their sustainable provision. Cities can create enormous wealth at the cost of natural resources of the larger areas outside their boundaries.

Balanced development becomes possible only when we enhance the distributive role of major cities. Recognizing this, the New Urban Agenda has underscored the transformative role of cities, and has projected cities as instruments in unleashing local and regional potentials to strengthen regional and national economy through the functioning of well-articulated urban systems at federal and provincial levels. Cities can provide safe and secure environment so that everyone can live, work, and participate in urban life without fear of violence and intimidation.

The New Urban Agenda is expected to transform Nepal by paving way to sustainable development, and aims to integrate SDG 11 with the overall development perspective. Nepal is committed to sustainable urbanization. The Approach Paper of the 14th Plan envisions to achieve socio-economic transformation through planned urbanization. In compliance with the Approach Paper, the New Urban Agenda focuses on removing urban deprivation for realizing urban prosperity following an inclusive approach. Since Nepal will be engaged in the implementation of the SDGs, this Agenda will be an effective tool for implementing SDGs – in particular, the SDG 11.

Nepal's response to urbanization started with the planning and development of Kathmandu Valley during the late 1960s. A comprehensive regional plan was prepared and published in 1969. The Fourth Plan (1970-1975) envisaged the development of regional centers and other nodal points of road networks as urban centers. The Seventh Plan (1985-1990) put urbanization and housing policy in the national development agenda for the first time. Basic Housing Plan, 1986 recognized housing as the basic need of people. The Eighth Plan (1992-1997) highlighted the need for making urban and rural areas complementary to each other.

The significance of human settlements development in Nepal has been changing rapidly. This is evident from the study of policy shift over the period. Initially it was considered to be an unproductive sector, and later priority was laid on rural development in isolation. The failure of such policies led to a growing convergence of urbanization with the process of overall development. Now, urbanization is recognized as the best way to sustainable development. Priority of any government in Nepal in recent times has invariably been urban development.

Prior to Habitat II, Nepal had a relatively favorable political climate. There were substantial efforts on human settlements development. Habitat II process helped formulate relevant policies. Nepal prepared a 20-year Action Plan. Nepal also organized the Conference of the South Asian Mayors as a regional event of Habitat II.

Nepal's success in terms of local national partnership as well as local empowerment has been remarkable. Other achievements in Nepal since 1996 include: the new Constitution; innovations in planning approaches; increased

awareness on risk sensitive land use planning; response to climate change; and preparation of relevant legislation and policy documents including National Urban Policy, 2007 and National Urban Development Strategy (draft).

The common feature of successful experiences, such as integrated action planning, land pooling, and housing and real estate financing, is that they helped to mobilize resources from the beneficiaries and communities, and from the free market. These are based on the principle of generating resources and capturing the unearned income. Housing finance draws resources from the market. Land readjustment projects are self-financing.

Successful cases are also linked with their ability to increase the access of the poor to the opportunities created. Investment made in housing sector in Nepal has been substantial. However, scaling up of the good experiences could not be done due to frequent changes in leadership, political transition, and external influence. Investments in the coming years are likely to increase in a dramatic way. There is a need for enhancing capacity.

Nepal has made remarkable progress in terms of policy formulation. Strategies for responding to urbanization are more or less in place. However, the response was not sufficient to offset the challenges created by a dramatic shift in urban driven demands. The overall urban perspective has greatly widened without adequate deepening. Achievement in terms of service delivery or in protecting and upholding the rights of service takers is far from being satisfactory.

The problem of coordination increased all the more during and after the 2015 Earthquakes. The need for an apex-level body was identified and created for mobilizing resources as well as for paving the process of rebuilding. The scale of rebuilding is so huge that whatever is done and practiced during the rebuilding process will have lasting effect. It will be difficult to make any changes in land use. Adherence to sustainability as a result of the lessons learnt from the 2015 Earthquakes will lead to austerity in the consumption of urban space with reduction in individual space needs for housing and related activities.

This New Urban Agenda of Nepal is expected to secure renewed political commitment for sustainable urban development. It accords high priority to adequate shelter for all. The Agenda is also based on the notion that sustainable urban development can help reduce total housing needs through the creation and collective consumption of shared public space for meeting housing related needs, and ensuring sustainable urban mobility.

Urban areas of Nepal have low densities, which is creating difficulty in providing urban services. The per capita investment cost for the services is becoming expensive and unaffordable. Informal settlements are increasing in urban areas.

The inter-ministerial conflicts on several issues rest on the question of jurisdiction which undermined the significance of social good. The strategy to make all implementing agencies responsible for planned urbanization is a critical element in achieving sustainable urban development.

Our common public open spaces are mostly dirty, water-logged, and inhabitable. Water sources are not well maintained and clean. Streets are crammed with improper garbage disposal, and access for escape is not easy. Most open spaces remained underutilized during the time of last earthquakes. The main reasons behind this are that they are not well-serviced and not appropriately located; information is lacking; and there is lack of security with fear of theft and criminal activities.

In specific terms, this Agenda has addressed the following problems and issues identified through intensive research on the given key areas:

- Decreasing access of the poor to shelter in urban areas, with lack of access to land and services
- Rising prices of housing, making it unaffordable to increasing number of families
- Limited role of the private sector in social housing due to institutional constraints and low purchasing power, resulting in low profit
- Lack of affordable finance (high interest rate) for housing – how to avail affordable housing finance is a challenge
- Limited research and design (R&D) and communication support programs on affordable housing materials and technology
- Increasing urban risks and threats
- Low-income settlements located in disasterprone areas
- Increasing pressure on the existing limited facilities and services in municipalities

- Inadequate investment, despite needs, in infrastructure development due to low revenue base in municipalities
- Growing disparity in access and service levels of basic services with limited access of the poor to higher standard infrastructure and services
- Increasing non-climate stresses such as poverty and incidence of diseases, leading to vulnerability to climate change with reduced adaptive capacity
- Increasing consumption of fossil fuels for electricity, transport or industry
- Increasing number of vehicles, buildings and infrastructure, producing large amounts of greenhouse gases; urban form and the urban economy not considered as key factors influencing emissions at the city level
- Increasing demand on ecosystem services, affecting the poorest and most vulnerable people the most
- Municipalities suffering from the loss of agriculture land and inadequate green areas with increasing food production in the cities and increasing food miles
- High densities of informal settlements and slums, resulting in increased health risks, and high levels of vulnerability to climate change and extreme events
- Weak institutional capacity of municipalities to mobilize potential revenue sources
- Limited integration of local economies into national development policies
- Comparative and competitive advantages of cities yet to be explored
- Limited availability of jobs in the formal economies, and problem of livelihood due to increasing cost of living; exclusion of informal economies in the provision of employment in urban areas
- Lack of adequate entitlements including vocational skills and training opportunities for the youth in order to enhance their engagement in transformative movements for asserting human rights
- Complex and inadequate legal procedures, limiting people's access to services.

The Goal of the New Urban Agenda is to: Make cities and human settlements inclusive, safe, resilient, sustainable, and smart in order to enhance their ability to provide decent jobs and adequate housing, infrastructure and services to the growing urban population.

The expected impact of the Agenda is enhanced ability of cities and human settlements in realizing the goal of the Agenda. The following outcomes are envisaged for the realization of the impact:

- Sustainable and inclusive prosperity and opportunities for all
- Sustainable urban development for inclusion and poverty eradication
- Environmentally sound and resilient cities and human settlements.

For the realization of the outcomes, the following outputs will be pursued:

- Opportunities and benefits equally shared
- Business environment improved; jobs created
- Urban economic transformation achieved
- Migrants integrated into the urban economy
- Supply of land enhanced
- Mixed-income development enhanced
- Slum upgraded
- People-centered development promoted
- Human rights enhanced
- Equitable access to information and services ensured
- Culture protected; diversity recognized; safety ensured
- · Public health improved
- Urban ecosystem sustained
- Accessible public space provided
- Resilience to disasters and climate change ensured
- Sustainable urban mobility ensured.

The outputs can be obtained through the implementation of the Plan of Action designed for implementing the response strategies to alleviate the problems and overcome challenges in the following thirty strategic issues pertaining to the six key areas mentioned earlier:

- 1. Managing rapid urbanization
- 2. Managing rural-urban linkages
- 3. Addressing urban youth needs
- 4. Responding to the needs of the aged
- 5. Integrating gender in urban development
- 6. Ensuring sustainable urban planning and design
- 7. Improving urban land management, including addressing urban sprawl
- Enhancing urban and peri-urban food production
- 9. Addressing urban mobility challenges
- 10. Improving technical capacity to plan and manage cities

- 11. Addressing climate change
- 12. Reducing disaster risk
- 13. Reducing traffic congestion
- 14. Reducing air pollution
- 15. Improving urban legislation
- Ensuring decentralization and strengthening local authorities
- 17. Improving participation and human rights in urban development
- 18. Enhancing urban safety and security
- 19. Improving social inclusion and equity
- 20. Improving municipal/local finance
- 21. Strengthening access to housing finance
- 22. Supporting local economic development
- 23. Creating decent jobs and livelihoods
- 24. Integrating urban economy into national development policy
- 25. Upgrading and preventing slums
- 26. Improving access to adequate housing
- 27. Ensuring sustainable access to safe drinking water
- 28. Ensuring sustainable access to basic sanitation and drainage
- 29. Improving access to clean domestic energy
- Improving access to sustainable means of transport.

The Plan of Action is prepared as a transformative response to the challenges and for the realization of the outputs. Implementation is recognized as the critical issue, and inputs drawn from all the stakeholders will be managed carefully. Three pillars for effective implementation are identified as follows:

I. Urban Governance Structure: Urban governance will be shaped as a renewed local-national partnership through multi-level governance structure consistent with a strong national system of cities and spatial balance. Effective decentralization will be ensured following the principles of subsidiarity and the recognition of local self-governance.

Several local governments are being proposed in the course of implementing the new Constitution. Power will be devolved deeper down to the ward level. Federal structure and spatial development will be linked to promote mixed, connected and cohesive communities through integrated and participatory planning. Stakeholder engagement framework and partnership will be developed.

II. Managing Urbanization: Strategic and integrated urban and territorial planning and management framework will be instituted to respond to rapid urbanization and sustainability challenges, strengthening rural-urban linkages,

and promoting connected and compact cities and towns. This will be done through intensive research on the viability of concepts such as *city cluster economic development* (CCED), *economic region*, *growth corridor*, and *city region*.

Synergies and interactions among urban centers will be encouraged with the development of regional infrastructure projects that stimulate sustained productivity; promote inter-municipal cooperation and rural-urban partnerships; and promote local development. Urban and territorial planning will aim for efficient use of land and natural resources, ensuring adequate density, connectivity and mixed uses in the built-up areas to prevent sprawl; to reduce mobility needs and per capita service delivery costs; and to utilize agglomeration economies.

Each of the municipalities will have a zoning plan with three categories of land use – urban; would-be urban, and conservation areas.

III. Enhancing Means of Implementation: Financing will rely on availing better services to the people and business since the only way to generate resources in a sustainable way is through the sale and cost recovery of urban goods and services. Public private partnerships will be extensively used as a means of financing.

Local governments will be entrusted to the whole process of partnership formation in order to attract and motivate stakeholders to participate. National guidelines and frameworks for implementation at the local level will be prepared to unlock international financial resources.

Improved urban tax system will be supported by effective delivery of urban services. People will be encouraged to assert their rights as buyers of the services. Performance indicators for the services will be developed in an objective way to ensure that such services are actually being provided.

Domestic public resources will be mobilized through the formulation of a sound financial policy framework with financial management (revenue and expenditure, borrowing, climate finance), enabling strengthened municipal finance and local fiscal systems. Partnerships, productivity, competitiveness, and rational prioritization in the allocation of financial resources will make urban financing self-sustaining.

Nepal's recent experience has shown that the gap in resources could be managed by exploring

all possible sources including donors. Least Developed Countries (LDCs) should receive financial support in availing shelter for all, and the new Agenda underscores the need to mobilize outside support for the implementation of the agenda similar to the one mentioned in SDG 11.c or climate finance related funds, besides mobilizing bilateral supports.

The main purpose of capacity development is to make goods and services easily accessible to all. One of the expected outcomes of the new Agenda is by 2030, all the municipalities will have the fiscal, technical and planning capacity to carry out planned development for sustainable urbanization.

Capacity enhancement at municipal and ward level will enhance sustainable productivity, and will provide goods and services to the residents. Situation-specific rules and regulations will be developed with commitment to decentralized government action promoting participatory development.

Knowledge management activities will be encouraged utilizing academic expertise and know-how for implementation and monitoring. A paradigm shift in terms of the new type of competence aimed at scaling up of the good experiences for making a greater impact is advocated. Information and communication technology (ICT) will be integrated into governance and service delivery to transpire the concept of 'smart' cities.

Reliable urban data collection and analysis will be ensured with engagement of all stakeholders. Sound monitoring systems will be put in place for a transparent and participatory data collection and management. Open access to data will be promoted, which is critical for informed decision-making, including the appropriate allocation of opportunities, and equal and fair distribution of resources.

Indicators should be formulated to understand what makes a city sustainable. For effective implementation, it is necessary to develop indicators for performance monitoring based on the results chain. A rigorous participatory exercise is recommended to ensure effective implementation of the Agenda.

The New Urban Agenda will serve as an indicative umbrella framework for key sectors to work in a more coordinated and collaborative way for sustainable development through unified and collective commitment to sustainable

urbanization with due consideration to the postearthquake rebuilding. Urbanization has been projected as a cross-cutting issue; and related ministries will be pursued to integrate urbanization in the preparation of their sectoral plans for fulfilling SDGs.

<u>सारांश</u>

मानवबस्ती सम्बन्धी संयुक्त राष्ट्र संघीय सम्मेलन सन् १९७६ मा सम्पन्न भएदेखि हरेक दुई दशकको अन्तरालमा आयोजना हुँदै आएको छ। सन् १९९६ मा टर्कीको इस्तानबुलमा सम्पन्न दोश्रो सम्मेलन (ह्याबिटाट २) ले "सबैका लागि पर्याप्त आवास" र "बढ्दो शहरीकरण भइरहेको विश्वमा मानवबस्तीको दिगो विकास" गरी दुई मुख्य लक्ष्य लिएको थियो। तेस्रो संस्करणको रुपमा रहेको ह्याबिटाट ३ (सन् २०१६) ले ह्याबिटाट २ को एजेण्डालाई अघि बढाउनुको साथै नयाँ शहरी एजेण्डाको कार्यान्वयन गर्ने र दिगो शहरीकरणप्रति विश्वव्यापी प्रतिवद्धतालाई पुनर्ताजगी प्रदान गर्ने लक्ष्य राखेको छ।

ह्याबिटाट ३ को लागि तयार पारिएको प्रस्तुत राष्ट्रिय प्रतिवेदनमा ह्याबिटाट २ को एजेण्डा कार्यान्वयनमा नेपालले हासिल गरेको प्रगति, मुख्य ६ वटा बिषय (शहरी जनसंख्या, भूमि तथा शहरी योजना, शहरी शासन तथा विधान, शहरी अर्थतन्त्र, र आवास तथा आधारभूत सेवा) संग सम्बन्धित मुद्दा एवम् चुनौतीहरूका साथै भविष्यका चुनौती सामना गर्ने हेतु रुपान्तरणकारी अनुक्रियाको रुपमा प्रतिपादित कार्ययोजना र आगामी दुई दशकको लागि प्रस्तावित नयाँ शहरी एजेण्डा समावेश गरिएको छ।

प्रतिवेदन तर्जुमा कार्यमा सरकारी निकाय, स्थानीय निकाय, निजी क्षेत्र, नागरिक समाज एवम् शैक्षिक संस्था जस्ता विभिन्न सरोकारवालाहरूको सक्रिय सहभागिता रहेको थियो। सरोकारवालाहरूको व्यापक सहभागितामा आयोजित कार्यशालाहरू मार्फत् प्रतिवेदनको मस्यौदालाई थप परिमार्जन गरिएको थियो। यसै क्रममा सन् २०१६ अगस्त २६ मा अन्तिम सहभागितात्मक कार्यशालाको आयोजना गरिएको थियो।

ह्याबिटाट ३

ह्याबिटाट ३ ले यस अधिका सम्मेलनहरूका मुद्दा (मूलतः ह्याबिटाट २ को एजेण्डा) को निरन्तरतामा जोड दिनुका साथै दिगो विकास एजेण्डा २०३०, विपद् जोखिम न्यूनीकरण सम्बन्धी सेन्दाई संरचना २०१५-२०३०, जलवायु परिवर्तन सम्बन्धी पेरिस सहमति, विकासका लागि लगानी सम्बन्धी तेस्रो अन्तर्राष्ट्रिय गोष्ठीले अवलम्बन गरेको अदिसअबाबा एक्सन एजेण्डा जस्ता पिछल्ला अन्तर्राष्ट्रिय सहमतिहरूसंग पिन समन्वय मिलाउने छ।

ह्याबिटाट २ को "बढ्दो शहरीकरण भइरहेको विश्वमा मानवबस्तीको दिगो विकास" सम्बन्धी एजेण्डाले दिगो भू-उपयोग, सामाजिक विकास, वातावरणीय दिगोपन, उर्जाको दिगो उपयोग, दिगो यातायात एवम् संचार व्यवस्था, ऐतिहासिक तथा सांस्कृतिक सम्पदाको संरक्षण एवम् पुन:स्थापना, शहरी अर्थतन्त्रको सुधार, ग्रामिण क्षेत्रका बस्तीहरूको सन्तुलित विकास, र विपद् रोकथाम, न्यूनीकरण, पूर्वतयारी तथा विपद् पश्चातका पुन:स्थापना क्षमता लगायतका मुद्दाहरूलाई सम्बोधन गरेको थियो।

मानवबस्तीका विविध चासोहरूप्रति समर्पित सहस्राब्दी विकास लक्ष्यहरूमध्येको सातौं लक्ष्यले न्यून पूर्वाधारयुक्त अव्यवस्थित बस्तीका बासिन्दाहरूको संख्यामा आधाले कमी ल्याउने ध्येय राखेको थियो। यसै गरी दिगो विकास सम्बन्धी विश्व सम्मेलन (सन् २००२)ले अंगीकार गरेको जोहानेसबर्ग कार्यान्वयन योजनाले "न्यून पूर्वाधारयुक्त अव्यवस्थित बस्तीरहित शहर" अभियानमा प्रस्ताव भए बमोजिम सन् २०२० सम्ममा न्यून पूर्वाधारयुक्त अव्यवस्थित बस्तीका कम्तिमा पनि १० करोड बासिन्दाको जीवनमा उल्लेख्य सुधार ल्याउन आव्हान गरेको धियो।

दिगो विकास एजेण्डा २०३० अन्तर्गत १७ वटा प्रमुख लक्ष्य तथा तीसंग सम्बन्धित १६९ वटा लक्ष्यहरू समाविष्ट छन्। दिगो विकास लक्ष्य ११ ले शहरी क्षेत्रलाई सम्बोधन गरेको छ जसानुसार "शहर तथा मानवबस्तीहरूलाई समावेशी, सुरक्षित, उत्थानशील एवम् दिगो बनाउने" ध्येय रहेको छ। सन् २०३० सम्ममा पर्याप्त, सुरक्षित एवम् किफायती आवास तथा आधारभूत सेवाहरूमा सबैको पहुँच सुनिश्चित गर्ने तथा न्यून पूर्वाधारयुक्त अव्यवस्थित बस्तीहरूको सुधार गर्ने; सडक सुरक्षाको सुधार एवम् समावेशी सार्वजनिक यातायातको विस्तार गर्दै सुरक्षित, किफायती एवम् दिगो यातायात व्यवस्थामा सबैको पहुँच प्ऱ्याउने; समावेशी एवम् दिगो शहरीकरणको प्रवर्द्धन गर्ने तथा सहभागितात्मक विकासको लागि क्षमता अभिवृद्धि गर्ने; शहरजनित प्रति व्यक्ति नकारात्मक वातावरणीय असरहरू घटाउने; र सुरक्षित, समावेशी, सुगम एवम् हरित सार्वजनिक स्थलहरूमा सबैको पहुँच पुऱ्याउने जस्ता लक्ष्यहरू हासिल गर्ने सोच राखिएको छ।

दिगो विकास लक्ष्य ११ गरीबी निवारण, भोकमरी निवारण,स्वस्थ जीवनको सुनिश्चितता, शैक्षिक अवसरहरूको सुनिश्चितता, लैंगिक समानता प्राप्ति, सबैको लागि खानेपानी तथा सरसफाईको उपलब्धता, सबैको लागि शालीन रोजगारी सहित समावेशी एवम् दिगो आर्थिक वृद्धिको सुनिश्चितता, दिगो औद्योगिकीकरणका लागि पूर्वाधारको विकास, दिगो उपभोग एवम् उत्पादन शैलीको सुनिश्चितता, जलवायु परिवर्तनको सामना, शान्त एवम् समावेशी समाजको प्रवर्द्धन, र कार्यान्वयनका साधनहरूको सुदृढिकरण जस्ता अन्य दिगो विकास लक्ष्यहरूसंग पनि आवद्ध रहेको छ।

नयाँ शहरी एजेण्डा

शहरहरू मानवीय सृजना हुन् जहाँ शहरबासीले पूर्ण मानव अधिकारको अनुभूतिसहित शान्त, स्वस्थ, सम्वृद्ध र स्वतन्त्र जीवन व्यतित गर्ने चाहना राख्दछ। एकातिर शहरहरूले लेंगिक समानता, गरीबी न्यूनीकरण, रोजगारी सृजना एवम् न्यायसंगत सम्वृद्धिका अवसरहरू उपलब्ध गराई राखेका छन् भने अर्कोतिर बढ्दो जनसंख्या र मानवीय क्रियाकलापहरूको कारण वातावरणमा नकारात्मक असर पनि पारिरहेका छन्। दिगो शहरीकरणको विश्वव्यापी चासोका बीच नेपालले पनि आफ्नो नयाँ शहरी एजेण्डा अगाडि ल्याएको छ।

नेपालमा शहरीकरणका मुद्दाहरूलाई सम्बोधन गर्ने कार्य काठमाण्डौ उपत्यकाको योजना मार्फत् साठीको दशकको अन्त्यतिर शुरु भएको हो। सन् १९६९ मा उपत्यकाको वृहत क्षेत्रिय योजना तयार पारिएको थियो। चौथौ योजना (सन् १९७०-१९७५) ले क्षेत्रिय एवम् शहरी केन्द्रहरूको विकास अवधारणा ल्याएको थियो भने शहरीकरण एवम् आवास नीतिलाई राष्ट्रिय विकासको एजेण्डामा समावेश गर्ने कार्य सातौं योजना (सन् १९८५-१९९०) मा भएको पाइन्छ। सन् १९८६ को आधारभूत आवास योजनाले आवासलाई जनताको आधारभूत आवश्यकताको रुपमा स्थापित गरेको थियो। आठौं योजना (सन् १९९२-१९९७) ले शहरी तथा ग्रामिण इलाकालाई एक आपसको परिपूरकको रुपमा परिभाषित गरेको पाइन्छ। त्यस अघि शहरी विकासलाई उपेक्षा गर्दै ग्रामिण विकासलाई अलग्गे प्राथमिकताका साथ हेर्ने प्रवृति थियो। त्यस्ता नीतिहरूको असफलताले शहरीकरणका मुद्दालाई समग्र विकासको मूलधारमा ल्याउन मद्दत नै मिलेको मान्न सकिन्छ। हाल शहरीकरणलाई देशको दिगो विकास हासिल गर्ने उत्तम उपायको रुपमा लिइन्छ। पछिल्ला समयमा नेपालमा शहरी विकास हरेक सरकारको प्राथमिकतामा पर्दै आएको छ।

ह्याबिटाट २ भन्दा अगांडि पनि नेपालमा मानव बसोबास सम्बन्धी उल्लेख्य कार्यहरू भएका थिए। ह्याबिटाट २ प्रक्रियाले मानव बसोबास सम्बन्धी नीतिनियम बनाउन मद्दत पुऱ्याएको थियो। ह्याबिटाट २ को लागि नेपालले २० वर्षे कार्यमूलक योजना तयार पारेको थियो। सन् १९९६ (ह्याबिटाट २ सम्मेलन वर्ष) पश्चात् नेपालमा मानवबस्ती योजना तर्जुमा कार्यमा नवीन प्रयोगहरू भएका छन्। जोखिम संवेदनशील भू-उपयोग योजनाको महत्वबोध र जलवायु परिवर्तनप्रतिको सचेतता बढ्दै गएको छ। सान्दर्भिक कानूनी व्यवस्था र नीतिहरू बनेका छन् जसमध्ये राष्ट्रिय शहरी नीति र राष्ट्रिय शहरी विकास रणनीति प्रमुख हुन्। एकीकृत कार्यमूलक योजना, जम्मा एकीकरण र आवास तथा घरजम्माका लागि वित्तीय व्यवस्था नेपालका सफल अनुभवहरू हुन्। यिनको साझा गुण भनेको लाभग्राही तथा समुदायको साथै खुला बजारबाट श्रोतसाधनको परिचालन र लगानी मार्फत् आयआर्जन गर्न सकनु हो। जम्मा एकीकरण स्व-वित्तपोषित हुन्छ।

आवास तथा घरजग्गामा गरिने लगानी बजारका श्रोतसाधनहरूमा आधारित हुन्छ। नेपालमा आवासमा हुने लगानी बढ्दो छ। यी सफल उदाहरणहरू भए पनि विविध सामाजिक राजनीतिक कारणले गर्दा समूचित रूपमा विस्तार गर्न सिकएको छैन। यसका लागि क्षमता बिस्तारको आवश्यकता रहेको छ।

शहरीकरण सम्बन्धी नीति एवम् रणनीति निर्माणमा नेपालले उल्लेख्य प्रगति गरेपनि बढ्दो चुनौतीहरू सामना गर्न प्रयासहरू पर्याप्त हुन सकेका छैनन्। मूलतः सेवाप्रवाह र सेवाग्राहीहरूको नैसर्गिक अधिकारको संरक्षण गर्ने सवालमा सन्तोषजनक अवस्था सृजना हुन सकेको छैन। सन् २०१५को महाभूकम्पको समयमा र पछि पनि संस्थागत संयोजनको अभावको कारण जनताले कतिपय समस्याहरू भोन्नु परिरहेको छ। पुनर्निर्माण कार्यलाई व्यवस्थित ढंगले श्रोतसाधन परिचालन मार्फत् अधि बढाउन राष्ट्रिय पुनर्निर्माण प्राधिकरणको रूपमा एक उच्च स्तरीय निकाय गठन भई कार्यरत रहेको परिप्रेक्ष्यमा पुनर्निर्माण कार्यलाई पहिले भन्दा राम्रो र सुरक्षित बनाउन सबै निकायले व्यवस्थित शहरीकरणको लागि सहकार्य गर्ने रणनीति अपनाउनु पर्ने अवश्यकताबोध गरिएको छ। पुनर्निर्माण कार्य वृहत् भएकोले त्यसको प्रभाव दीर्घकालिन हुनेछ। मूलतः अबको भू-उपयोग बढी योजनावद्ध हुनेछ।

यस पृष्ठभूमिमा तयार पारिएको नेपालको नयाँ शहरी एजेण्डाले गरीबी न्यूनीकरण, समावेशी विकास र दिगो विकासका लक्ष्य हासिल गर्न शहरहरूलाई माध्यम बनाउने सोच राखेको छ। शहरको विकासले ग्रामिण इलाकामा भएका श्रोतसाधनको उपयोग मार्फत् ग्रामिण एवम् क्षेत्रिय विकासमा समेत योगदान दिनेछ। वरपरका क्षेत्रमा विद्यमान प्राकृतिक श्रोतसाधनको एकलौटी उपभोग गरेमा शहरको विकास दिगो हुन सक्दैन। प्राकृतिक श्रोतसाधनको न्यायोचित एवम् समान उपभोग र अवसरहरूको सृजना मार्फत् शहरहरूले सन्तुलित प्रादेशिक विकासमा योगदान दिन सक्नेछन।

दिगो यातायात संजालको विकास, शहरी अर्थतन्त्रमा नयाँ कामदारहरूको व्यवस्थित समायोजन, र वातावरणीय सेवाहरूको दिगोपनाको लागि वाह्य उद्योगी एवम् व्यवसायीहरूको लगानी मार्फत् शहरहरूले वितरणमुखी भूमिका खेल्न सक्छन्। नयाँ शहरी एजेण्डाले स्थानीय र प्रादेशिक विकासमा शहरहरूको रुपान्तरणकारी भूमिकालाई विशेष जोड दिएको छ।

चौधौं योजनाको अवधारणा-पत्रमा उल्लेख भए बमोजिम समावेशी विकास मार्फत् शहरी सम्वृद्धि हासिल गर्ने सोचलाई नेपालको नयाँ शहरी एजेण्डाले पनि अघि बढाएको छ। साथै दिगो विकास एजेण्डा र त्यसमा पनि लक्ष्य ११ लाई नेपालको विकास प्रयासमा समाहित गर्ने राष्ट्रिय प्रयासमा पनि नयाँ शहरी एजेण्डा महत्वपूर्ण साधन बन्नेछ। दिगो शहरी विकासप्रतिको राजनीतिक

प्रतिवद्धतालाई पुनर्ताजगी दिन पनि नयाँ शहरी एजेण्डाले सहयोग पुऱ्याउनेछ। दिगो शहरी विकासको माध्यमबाट आवासको कूल माग घटाउन सिकने सिद्धान्तलाई नयाँ शहरी एजेण्डाले पछ्याएको छ जुन दिगो शहरी गतिशिलता एवम् सार्वजनिक स्थलको साझा उपयोग मार्फत् सम्भव छ।

नयाँ शहरी एजेण्डाले मूलतः निम्न समस्या र मुद्दाहरूलाई सम्बोधन गरेकोछ :

- आवासमा शहरी गरीबहरूको पहुँचमा कमी
- आवासको मूल्यवृद्धिसंगै क्रय-शक्ति बाहिरका परिवारहरूको बढ़दो संख्या
- संस्थागत व्यवधान र सेवाग्राहीको कमजोर आर्थिक क्षमताका कारण नाफा न्यून हुने सामाजिक आवास कार्यक्रममा निजी क्षेत्रको कम चासो
- आवासका लागि सुलभ वित्तीय व्यवस्थाको कमी (चर्को ब्याजदर)
- सुलभ आवास सामग्री एवम् प्रविधिका बारेमा सीमित अनुसन्धान एवम् जानकारी प्रवाह
- बढ्दो शहरी जोखिम एवम् खतरा
- विपद् जोखिम क्षेत्रमा आर्थिक रूपले कमजोरहरूको बसोबास
- नगरपालिकाहरूमा विद्यमान सीमित सेवासुविधाहरूमा बढ़दो चाप
- कमजोर राजस्व श्रोतका कारण नगरपालिकाहरूका पूर्वाधारमा माग भन्दा कम लगानी
- आधारभूत सेवासुविधाको पहुँचमा बढ्दो विभेद हुनुको साथै स्तरीय पूर्वाधार एवम् सेवासुविधामा गरीबहरुको पहुँचमा सीमितता
- गरीबी र रोगव्याधिका कारणले जलवायु परिवर्तन विरुद्धको अनुकुलन क्षमतामा कमी र बढ्दो संकटासन्नटा
- बिजुली, यातायात वा उद्योगका लागि जीवाश्म इन्धनको बढ्दो प्रयोग
- बढ्दो सवारीसाधन र भवन तथा पूर्वाधार निर्माणका कारण हरितगृह ग्यासको उत्सर्जनमा वृद्धि
- शहरी क्षेत्रमा हुने उत्सर्जनमा शहरको बनावट र शहरी अर्थतन्त्रको प्रभावको बारेमा कम ध्यान
- पारिस्थितिक प्रणालीजन्य सेवाहरूको बढ्दो माग र यसबाट अति गरीब र संकटासन्न व्यक्तिहरूमाथि थप असर
- नगरपालिकाहरूमा घट्दो कृषि तथा हरित क्षेत्रका कारण खाद्य उत्पादनमा कमी र अन्यत्रबाट गरिने खाद्य ढुवानीको दूरीमा वृद्धि

- शहरी रोजगारी सृजनामा अनौपचारिक क्षेत्रको भूमिकाको कम मान्यता
- अनिधकृत तथा न्यून पूर्वाधारयुक्त अव्यवस्थित बस्तीहरूमा बढ्दो जनघनत्वका कारण स्वास्थ्य सम्बन्धी जोखिममा वृद्धि र जलवायु परिवर्तन एवम् मौसमी प्रतिकूलताप्रतिको संकटासन्नतामा बढोत्तरी
- राजश्वका सम्भाव्य श्रोतहरूको परिचालन गर्ने क्षमतामा नगरपालिकाहरू कमजोर
- राष्ट्रिय विकासका नीतिहरूमा स्थानीय अर्थतन्त्र कम समाहित
- शहरहरूको तुलनात्मक एवम् प्रतिस्पर्धात्मक लाभहरूको खोजी हुन बाँकी
- औपचारिक आर्थिक क्षेत्रमा रोजगारीको कमी, जीवनयापनको बढ्दो खर्चका कारण जीविकोपार्जनमा कठिनार्ड
- युवा लिक्षत व्यवसायिक सिप अभिवृद्धि तालिमहरूको कमी
- जटिल कानूनी प्रक्रियाहरूका कारण विविध सेवासुविधामा जनताको पहुँचमा कठिनाई।

नेपालको नयाँ शहरी एजेण्डाको उद्देश्य "बढ्दो शहरी जनसंख्याका लागि शालीन रोजगारी, पर्याप्त आवास, पूर्वाधार तथा सेवासुविधाहरू उपलब्ध हुने गरी शहर तथा मानवबस्तीलाई समावेशी, सुरक्षित, उत्थानशील, दिगो र स्फूर्त बनाउनु" रहेको छ।

यस उद्देश्य प्राप्तिका लागि शहर तथा मानवबस्तीको क्षमता अभिवृद्धि गर्ने कार्यमा एजेण्डाले प्रभाव पार्ने अपेक्षा गरिएको छ। एजेण्डाको अपेक्षित प्रभावलाई मूर्तरूप दिन निम्न परिणाम हासिल गर्ने सोच राखिएको छ:

- १. सबैका लागि दिगो र समावेशी सम्वृद्धि एवम् अवसरहरू
- समावेशीकरण र गरीबी निवारणका लागि दिगो शहरी विकास
- वातावरणीय दृष्टिकोणले सबल र उत्थानशील शहर तथा मानवबस्ती।

यी परिणामहरूको प्राप्तिका लागि निम्न प्रतिफलहरू हासिल गर्ने सोच राखिएको छ :

- अवसर एवम् लाभहरूको बराबर बाँडफाँड
- व्यवसायिक वातावरणमा सुधार र रोजगारीका अवसरहरूको सृजना
- शहरी अर्थतन्त्रको रुपान्तरण
- शहरी अर्थतन्त्रमा नयाँ कामदारहरूको सहज सहभागिता
- जग्गा आपूर्तिमा सुधार
- मिश्रित आय लक्षित विकास कार्यमा वृद्धि

- न्यून पूर्वाधारयुक्त अव्यवस्थित बस्तीहरूको स्तरोन्नति
- जनता केन्द्रित विकासको प्रवर्द्धन
- मानव अधिकारको सम्मान
- सूचना र सेवासुविधाहरूमा समान पहुँचको सुनिश्चितता
- संस्कृतिको संरक्षण, विविधतालाई मान्यता र सुरक्षाको प्रत्याभूति
- जनस्वास्थ्यमा सुधार
- शहरी पारिस्थितिक प्रणालीको दिगोपन
- सार्वजनिक स्थलको सुलभता
- विपद तथा जलवायु परिवर्तन विरुद्ध उत्थानशीलताको सुनिश्चितता
- दिगो शहरी गतिशिलताको सुनिश्चितता।

यी प्रतिफल प्राप्तिका लागि ह्याबिटाट ३ राष्ट्रिय प्रतिवेदन तयारीका निम्ति तोकिएका मुख्य ६ वटा विषयसंग सम्बन्धित निम्न ३० वटा रणनीतिक मुद्दाहरूलाई सम्वोधन गरिएको छ जसको लागि कार्य योजना समेत तयार पारिएको छ:

- १. द्रूत शहरीकरणको व्यवस्थापन
- २. ग्रामीण-शहरी अन्तरसम्बन्धको व्यवस्थापन
- ३. शहरी युवाका आवश्यकताहरूको सम्बोधन
- ४. प्रौढहरूका अवश्यकताहरूको सम्बोधन
- ५. शहरी विकासमा लैंगिक मुद्दाको सम्बोधन
- ६. दिगो शहरी योजना तथा डिजाइनको सुनिश्चितता
- ७. कम जनघनत्वको शहरी विस्तारको मुद्दाको सम्बोधन सहित शहरी भूमि व्यवस्थापनमा सुधार
- शहरी क्षेत्र र सोसंग जोडिएको क्षेत्रको खाद्य उत्पादनमा वृद्धि
- ९. शहरी गतिशिलताको सम्बोधन
- शहरी योजना तर्जुमा र व्यवस्थापनका निम्ति प्राविधिक क्षमतामा सुधार
- ११. जलवायु परिवर्तनको सम्बोधन
- १२. विपद जोखिमको न्यूनीकरण
- १३. ट्राफिक जामको न्यूनीकरण
- १४. वायु प्रदूषणको न्यूनीकरण
- १५. शहरी कानूनमा सुधार
- १६. विकेन्द्रीकरणको सुनिश्चितता र स्थानीय निकायहरुको सबलीकरण
- १७. शहरी विकासमा सहभागिता र मानव अधिकारमा सुधार
- १८. गुणस्तरीय शहरी सुरक्षाको प्रत्याभूति
- १९. सामाजिक समावेशीकरण र समतामा सुधार
- २०. नगरपालिका वा स्थानीय निकायमा वित्तीय सुधार
- २१. आवास वित्तमा पहुँचको सबलीकरण
- २२. स्थानीय आर्थिक विकासलाई टेवा
- २३. शालीन रोजगारी र जीविकोपार्जनको सृजना

- २४. राष्ट्रिय विकास नीतिमा शहरी अर्थतन्त्रको संयोजन
- २५. न्यून पूर्वाधारयुक्त अव्यवस्थित बस्तीको स्तरोन्नति र रोकथाम
- २६. पर्याप्त आवासमा पहुँचको सुधार
- २७. सुरक्षित खानेपानीमा दिगो पहुँचको सुनिश्चितता
- २८. आधारभूत सरसफाई र ढलनिकासमा पहुँचको सुनिश्चितता
- २९. स्वच्छ घरेलु उर्जामा पहुँचको सुधार
- ३०. यातायातको दिगो माध्यममा पहुँचको सुधार।

दिगो शहरीकरणप्रति संयुक्त र सामुहिक प्रतिवद्धता मार्फत् दिगो विकासमा सबै क्षेत्रले समन्वय र साझेदारीका साथ योगदान दिई उल्लेखित प्रतिफलहरू प्राप्त गर्न सिकने अपेक्षाका साथ कार्य योजना तयार पारिएको छ। कार्य योजनाको प्रभावकारी कार्यान्वयनका लागि निम्न तीन पक्षहरू महत्वपूर्ण छन् : (क) शहरी शासन संरचना, (ख) शहरीकरणको व्यवस्थापन, र (ग) कार्यान्वयनका साधनहरूमा स्तरवृद्धि।

- (क) शहरी शासन संरचना: शहरहरूको सबल राष्ट्रिय प्रणाली एवम् स्थानगत सन्तुलन हासिल हुने गरी बहु-तहगत शासन संरचनाको अवधारणा अनुरुप शहरी शासन संरचनालाई स्थानीय-राष्ट्रिय साझेदारीको रुपमा नवीकरण गरिनेछ। स्थानीय स्वायत्त शासनको अवलम्वन एवम् स्थानीय नियन्त्रणको सिद्धान्त अनुरुप विकेन्द्रीकरणलाई प्रभावकारी बनाइने छ। नयाँ संविधान कार्यान्वयनको सिलसिलामा थुप्रै स्थानीय सरकारहरू प्रस्तावित हुँदै छन्। वडागत तहसम्म शिक बाँडफाँड हुँदैछ। एकीकृत एवम् सहभागितात्मक योजना तर्जुमा मार्फत् मिश्रित, आवद्ध एवम् एकतावद्ध समुदायहरूको निर्माणार्थ संघीय संरचना र स्थानगत विकासलाई एक आपसमा जोडिने छ। सरोकारवालाहरूको संलग्नताका लागि संरचना र सो अनुरुप साझेदारीको विकास गरिने छ।
- (ख) शहरीकरणको व्यवस्थापन : द्रुतगितमा भइरहेको शहरीकरण र त्यसबाट जिनत दिगोपनाका चुनौतीहरूलाई सम्बोधन गर्न, ग्रामीण-शहरी अन्तर-आवद्धतालाई सुदृढ गर्न, र जिडत एवम् घना शहर तथा नगरहरूको प्रवर्द्धन गर्न रणनीतिक एवम् एकीकृत शहरी तथा प्रादेशिक योजना र व्यवस्थापन संरचनालाई संस्थागत गिरनेछ। यसकालागि शहरी क्लस्टर आर्थिक विकास, आर्थिक प्रदेश, विकास करिडोर, र नगर प्रदेश जस्ता अवधारणाहरू बारे वृहत अनुसन्धान गरिनेछ।

शहरी केन्द्रहरूबीच सहकार्य मार्फत् क्षेत्रियस्तरका पूर्वाधार आयोजनाहरूको विकास गर्न प्रोत्साहन गरिनेछ जसबाट उत्पादनको दिगोपनालाई टेवा पुग्नेछ, ग्रामीण-शहरी साझेदारी एवम् अन्तर-नगरपालिका सहयोगको प्रवर्द्धन हुनेछ, र स्थानीय विकासको प्रवर्द्धन हुनेछ। भूमि र प्राकृतिक श्रोतहरूको विवेकपूर्ण उपयोग गर्ने तर्फ शहरी तथा प्रादेशिक योजना केन्द्रित हुनेछ जस अनुसार बस्ती विकास भएका क्षेत्रमा उचित जनघनत्व, आवद्धता र मिश्रित भू-उपयोग मार्फत् कम जनघनत्वको बस्ती विस्तार कम हुनेछ, सवारी माग र प्रति व्यक्ति सेवाप्रवाह खर्च कम हुनेछ, र आर्थिक गतिविधिहरूको जमघटबाट लाभ लिन सिकनेछ। प्रत्येक नगरपालिकामा भू-उपयोग योजना लागू हुनेछ जस अनुसार नगरलाई शहरी क्षेत्र, शहरीकरण क्षेत्र र संरक्षित क्षेत्र गरी तीन भागमा विभाजन गरिनेछ।

(ग) कार्यान्वयन साधनहरूको स्तरवृद्धि: योजना कार्यान्वयनका लागि वित्तीय व्यवस्था र क्षमता निर्माण दुई प्रमुख पक्ष हुन्। वित्तीय व्यवस्था सेवाग्राही र व्यवसायीहरू समक्ष उपलब्ध सेवासुविधाको स्तरमा भर पर्दछ किनभने शहरी वस्तु तथा सेवाहरूको बिक्री र लागत असुलीद्वारा मात्र श्रोतसाधनहरूको दिगोपन सुनिश्चित हुनसक्छ। वित्तीय व्यवस्थाको लागि सार्वजनिक निजी साझेदारीको अत्यधिक उपयोग गरिनेछ। सरोकारवालाहरूलाई आकर्षित गर्न र संलग्न गराउन साझेदारी निर्माण गर्ने जिम्मा स्थानीय सरकारहरूको हुनेछ। अन्तर्राष्ट्रिय वित्तीय श्रोतसाधनहरू आकर्षित गरी स्थानीय तहमा परिचालन गर्न राष्ट्रिय निर्देशिका एवम् संरचनाहरू बनाइने छ।

शहरी सेवाहरूको कुशल प्रवाहसंगै शहरी कर प्रणालीलाई प्रभावकारी बनाइने छ। सेवाग्राहीहरूलाई आफ्नो हकअधिकारप्रति सचेत हुन प्रोत्साहन गरिनेछ। शहरी सेवाहरू वास्तवमा सही ढंगले उपलब्ध छन्, छेनन् जाँच्न कार्यसम्पादन सूचकहरूको निर्माण गरिनेछ। वित्तीय व्यवस्थापन सहित सबल वित्तीय नीतिमार्फत् देशभित्रका सार्वजनिक श्रोतसाधनहरूको परिचालन गरिनेछ जसबाट नगरपालिकाहरूको वित्तीय स्थिति र स्थानीय वित्त प्रणालीहरू अझ सुदृढ हुनेछन्। वित्तीय श्रोतसाधनको वित्तरणमा साझेदारी, उत्पादनशीलता, प्रतिस्पर्धा, र तार्किक प्राथमिकता भएमा मात्र शहरी वित्त प्रणाली आत्मनिर्भर हुन सक्छ।

नेपालको हालको अनुभवले दातृनिकायको सहयोग लगायत सबै सम्भाव्य श्रोतहरुको परिचालनद्वारा अपुग श्रोतसाधन जुटाउन सिकने देखाएको छ। दिगो विकास लक्ष्य ११ मा व्यवस्था भए जस्तै सबैका लागि आवास अभियानको सफलताका लागि नेपालले अति कम विकसित राष्ट्रको हिसाबले वित्तीय सुविधा पाउनुपर्छ।

क्षमता विकासको प्रमुख उद्देश्य सामग्री र सेवाहरूमा सहज पहुँच पुऱ्याउने हो। नयाँ शहरी एजेण्डाले सन् २०३० सम्ममा सबै नगरपालिकाहरूले दिगो शहरीकरणका लागि विकास योजना कार्यान्वयन गर्न वित्तीय, प्राविधिक र योजना तर्जुमा क्षमता हासिल गर्ने अपेक्षा राखेको छ। परिस्थिति अनुसारका नियमहरू तर्जुमा गरी विकेन्द्रीकरणप्रतिको प्रतिवद्धतालाई कायम राखिनेछ।

शहरी शासन र सेवाप्रवाहमा सूचना तथा संचार प्रविधिको प्रयोग गरी नगरपालिकाहरूमा नयाँ ढंगको क्षमता विकास गरिनेछ। स्मार्ट शहरहरूको अवधारणालाई अगाडी बढाइने छ। सेवाप्रवाहको गुणस्तर सुनिश्चित गर्ने, अवसरहरूमा न्यायोचित पहुँच पुऱ्याउने र श्रोतसाधनहरूको समान र स्वच्छ वितरणमा टेवा पुऱ्याउने लगायतका नीतिगत निर्णयहरूलाई सहयोग पुऱ्याउन सबै सरोकारवालाहरूको संलग्नतामा शहरी तथ्यांक संकलन र विश्लेषणका साथै तथ्यांकमा खुला पहुँचलाई बढावा दिइनेछ।

दिगो शहरलाई परिभाषित गर्न सूचकहरू आवश्यक हुन्छन्। कार्ययोजनाको प्रभावकारी कार्यान्वयनका लागि नतिजा चेन (प्रतिफल, परिणाम र प्रभावबीचको सम्बन्ध) मा आधारित कार्यसम्पादन अनुगमन सूचकहरू तयार पार्न सुझाईएको छ। यसको लागि सरोकारवाला निकायहरूबीच घनिभूत छलफल आवश्यक छ।

यस कार्ययोजनाले अनुगमनको लागि सांकेतिक छाता संरचना प्रस्तुत गरेको छ। यसले भूकम्प पश्चातको पुनर्निर्माणलाई पनि सम्बोधन गरेको छ र पुनर्निर्माण कार्य दिगो शहरीकरणको सिद्धान्त अनुरुप हुनुपर्ने कुरामा जोड दिएको छ। शहरीकरणलाई बहुप्रभावी मुद्धाको रुपमा प्रस्तुत गरिएको छ जस अनुसार सम्बन्धित निकायहरूले दिगो विकास लक्ष्य अनुरुप आ-आफ्ना क्षेत्रगत योजनाहरू तयार पार्दा शहरीकरणलाई पनि सम्बोधन गर्ने अपेक्षा राखिएको छ।

I. INTRODUCTION

Background

Cities are human creations; places in which we enable ourselves to lead peaceful, healthy, prosperous, and free lives with full respect of human rights for all. They are places in which we aim to achieve gender equality, empower women and girls, reduce poverty, create jobs, and generate equitable prosperity.

Cities present an opportunity for everyone to commit to share resources and space in a way that ensures lasting protection of the planet and its natural resources. Cities are the embodiment of human spirit, where we determine our rights and responsibilities, both as individuals and collectively. However, people and their activities are increasingly concentrated in cities with growing environmental impact on the very existence of the planet Earth.

In resolution 66/207 and in line with the bidecennial cycle (1976, 1996 and 2016), the United Nations General Assembly decided to convene the Habitat III Conference in 2016 in Quito, Ecuador to reinvigorate the global commitment to sustainable urbanization, and to focus on the implementation of a New Urban Agenda, building on the Habitat Agenda of Istanbul in 1996.

Habitat III builds on the work from Habitat II, as well as on recently agreed global frameworks, including the 2030 Agenda for Sustainable Development; the Sendai Framework for Disaster Risk Reduction 2015-2030; the Paris Agreement on Climate Change; and the Addis Ababa Action

Agenda of the Third International Conference on Financing for Development.

Habitat II was convened in Istanbul, Turkey (3-14 June 1996) on the 20th anniversary of the Habitat I. The Habitat Agenda of Istanbul set twin goals of achieving adequate shelter for all and ensuring sustainable human settlements development in an urbanizing world. It also reaffirmed the commitment to the full and progressive realization of the right to adequate housing.

The Johannesburg Plan of Implementation adopted by the World Summit on Sustainable Development, 2002 calls for achieving a significant improvement in the lives of at least 100 million slum dwellers by 2020, as proposed in the Cities without Slums Initiative. The Millennium Development Goal (MDG) 7 emphasized on the improvement of the lives of slum dwellers.

The 2030 Agenda for Sustainable Development includes 17 Sustainable Development Goals (SDGs) and 169 associated targets. The SDG 11 addresses urban areas, aiming to "make cities and human settlements inclusive. safe, resilient sustainable". The SDGs, in particular, contain following targets to be achieved by 2030: ensure access for all to adequate, safe and affordable housing and basic services and upgrade slums; provide access to safe, affordable, and sustainable transport systems for all, improving road safety and expanding inclusive public transport; enhance inclusive and sustainable urbanization and capacity for participatory development; reduce the adverse per capita environmental impact of cities; and provide universal access to safe, inclusive, accessible, and green public spaces.

The SDG 11 is interlinked with other SDGs on: ending poverty; ending hunger; ensuring healthy lives; ensuring education opportunities; achieving gender equality; availing water and sanitation for all; ensuring inclusive sustainable and economic growth with decent work for all; building infrastructure for sustainable industrialization; ensuring sustainable consumption and production patterns; combating climate change; promoting peaceful and inclusive societies; strengthening the means of implementation.

Preparation of the National Report

As recommended by the guidelines prepared in response to resolution 24/14 of the UN-Habitat Governing Council titled "Inputs for and support to the preparatory process of the third United Nations Conference on Housing and Sustainable Urban Development (Habitat III)", following steps were adopted for the reporting process:

- Step 1: Organize a National Habitat Committee
- Step 2: Collect and analyze information
- *Step 3:* Hold a national workshop to review plans of action
- *Step 4:* Agree on priorities, issues and challenges for a new urban agenda
- *Step 5:* Prepare Habitat III National Report.

A 30-member National Habitat Committee was formed under the Chair of the Minister for Urban Development. A 16-member Steering Committee was formed with the Secretary at the MoUD as its Chair. Likewise, a Technical Committee

comprising of eight members was formed under the Chair of the Chief of Housing and Building Section at the MoUD.

As per the UN Habitat's guidelines and format, the National Report covers six topics, thirty issues and twelve indicators. The National Report has been prepared under the guidance of the Technical Committee and supported by thematic experts. The Report documents overall achievements of the Habitat Agenda, analyses issues and lessons learnt, and presents Nepal's New Urban Agenda for the next 20 years along with future challenges.

The task of preparing the National Report was interactive and consultative, involving key stakeholders including government agencies, local bodies, private sector, civil societies, and academia. Discussions held in the following consultative forums contributed to the knowledge base creation and helped obtain views of the various sectors of the society:

- Forum of professional organizations
- Forum of NGOs, community-based organizations, and civil society
- Forum of local authorities
- Forum of youth
- Forum of private sector.

A national workshop was organized on 8 July 2016 to consolidate feedback from the key stakeholders received on earlier drafts. A validation workshop was organized on 26 August 2016.

The New Urban Agenda: Vision, Goals, and Objectives

Cities can create enormous wealth at the cost of natural resources of the larger areas outside their boundary. Balanced development ensuring inclusiveness of the population of the larger rural urban areas becomes possible only when we enhance

the distributive role of the major cities. Recognizing this, the New Urban Agenda underscores the transformative role of cities and project cities as instruments in unleashing local and regional potentials.

Vision

- Cities for all; as a common good essential to quality of life
- Putting people in the center and offering quality of life beyond the provision of infrastructure and services
- Inclusive and free from any form of discrimination, all enjoying equal rights and opportunities
- Participatory and engendering a feeling of belonging and ownership among all, practicing civic engagement, and enhancing participation of all, women in particular, in the formulation, implementation, monitoring, and budgeting of urban policies and plans; strengthening effectiveness, transparency, and accountability
- Ensuring equitable access for all to public goods and services, livelihoods, and decent work
- Promoting and ensuring the full and progressive realization of the right to adequate housing
- Constructing quality and accessible public space for enhancing social interactions and political participation
- Promoting socio-cultural expressions, embracing cultural diversity, and fostering safety and social cohesion, while meeting the needs of all
- Resilient to hazards and disasters, promoting disaster risk reduction and conserving ecosystems, natural habitats and biodiversity; and reducing the global environmental and carbon footprint
- Prepared and enabled to meet the challenges and opportunities of future growth, harnessing productive local

- economies through the integration of formal and informal sectors
- Transforming the urban economies and creating high productivity and value-adding activities
- Promoting sustainable urban mobility that links people, places, and opportunities
- Fulfilling territorial functions under a national system of cities and human settlements, promoting rural-urban linkages, ensuring sustainable management of resources within and across territories for balanced and sustainable development.

Goal and Objectives

The goal of this Urban Agenda is to make cities and human settlements inclusive, safe, resilient, sustainable and smart in order to enhance their ability to provide decent jobs and adequate housing, infrastructure and services to the evergrowing urban population.

The objectives are:

- 1. Sustainable and inclusive urban prosperity and opportunities for all
- 2. Sustainable urban development for social inclusion and poverty eradication *leaving no one behind*
- 3. Environmentally sound and resilient cities and human settlements.

II. ISSUES AND CHALLENGES FOR A NEW URBAN AGENDA

1. URBAN DEMOGRAPHY

1.1 Managing rapid urbanization

The level of urbanization in Nepal remains low, but the pace of urbanization has been rapid and is likely to remain so in the future. According to the 2011 census, the country's total population was 26.5 million, and only 17.1% of the total population lived in a total of 58 municipalities. More than one-third of the country's population now live in a total of 217 municipalities (Table 1).

Although the urban growth rate in Nepal is high, the population distribution across municipalities is uneven. Among all the urban centers, Kathmandu Valley is the hub of the Nepal's urbanization. With a population over 1 million, Kathmandu City alone recorded the highest density of 19,726 persons per sq. km. in 2011.

There is imbalance in the distribution of urban population both among development regions and ecological regions, making management of population growth very difficult for the concerned municipalities with limited resources.

Among the three ecological regions, the level of urbanization is highest in the hill region (21.7%) compared to Tarai (15.1%) and the mountains (2.8%). Among the five development regions, the Central Development Region has the highest level of urbanization of 23.5% followed by the Eastern Development Region and Western Development Region, both accounting for 17-18% each. Share of urban population in the remaining two development regions is relatively low.

Table 1: Urbanization in Nepal

Year	Number of municipalities	Urban population	Share of urban population in total population (%)	Growth rate of urban Population (% per annum)	Growth rate of total population (% per annum)
1961	16	336,222	3.6	3.44	1.65
1971	16	461,938	4.0	3.18	2.07
1981	23	956,721	6.4	7.28	2.66
1991	33	1,695,719	9.2	5.72	2.08
2001	58	3,227,879	13.9	6.44	2.25
2011	58	4,523,820	17.1	3.38	1.35
2011*	217	10,057,690	37.0	2.00	1.20
2016**	217	11,104,502	38.8	-	-

Note: *The population of the present 217 municipalities in 2011. **As projected by the Study Team assuming growth of rural population at the rate of 0.48 percent per annum.

¹ Municipalities are designated urban areas (cities and towns) meeting minimum criteria related to population, infrastructure, and revenues.

During the last few decades, most of the efforts to manage rapid urban growth caused by internal migration and natural growth were limited to Kathmandu Valley and a few other towns with better economic opportunities and administrative services. Although various growth management techniques were applied from time to time, rapid urbanization could not be managed. There is increasing pressure on large cities.

The current initiatives to manage rapid urbanization of major towns are largely guided by National Urban Policy (NUP), 2007, and more recently, the National Urban Development Strategy (NUDS), 2015. The latter aims to address regional disparities in development. It, among others, aims to de-concentrate economic activities outside the rapidly urbanizing towns, and direct growth into a number of selected secondary towns or growth points, integrating urban growth with development of the surrounding rural areas. The rationale behind this is to benefit both urban and rural areas through mutual interdependence and synergy, and to develop growth points over time in rapidly developing regions.

Some of the key supporting activities in managing urbanization include:

• Implementation of "Secondary Cities" development programs/ projects such Environment the Urban Improvement Project (UEIP), Secondary Towns Urban Environment Improvement Project (STUEIP), Development Integrated Urban Project (IUDP), Urban and Governance and Development Program (UGDP), and New Town Projects in order to de-concentrate economic activities outside Kathmandu Valley.

- Strengthen Kathmandu Valley Development Authority (KVDA) for coordinated urban growth management in Kathmandu Valley
- Planned urban development initiation in municipalities such as preparation and implementation of Periodic Plans, and Municipal Transport Master Plan (MTMP).

1.2 Managing rural-urban linkages

The majority of Nepal's population still live in rural areas. Rural and urban areas in Nepal are not only interrelated but interdependent in spatial, economic, cultural, social, and financial terms. Urban areas in Nepal are the main source of employment and other opportunities because of which huge number of people migrate from rural areas to cities.

The interdependency and interrelationship between the urban and rural areas can be better explained by the flow of goods, information and knowledge, finance, and services, among others. The management and strengthening of rural-urban linkages takes into consideration these realities, and development efforts are geared to benefit both rural and urban areas as far as possible. In this regard, the role of small and medium sized towns is integral as they frequently act as a bridge between rural dwellers and urban strengthening centers, economic opportunities, and providing access to markets and basic services.

In Nepal, the concept of rural-urban linkage as a strategy to achieve the objectives of urban-based rural development policy was envisaged in the Seventh Plan (1985-1990), and continued in the Eighth Plan (1992-1997). With its goal to achieve sustainable development, poverty alleviation and reduction of regional disparity, the Eighth Plan called for the establishment of national

urban system and market-oriented urban sub-systems. It emphasized sectoral investments to promote self-reliant social, economic and market services in rural areas through road connectivity to facilitate rural-urban linkages for balanced regional development.

In line with the Eighth Plan, the United Nations Development Programme launched Rural Urban Partnership Programme (RUPP) in 1997 with an objective to improve people's livelihoods and strengthen the local economies by taking advantages of the social and economic development opportunities that can be obtained by strengthening the ruralurban linkages. The significance of ruralurban linkages, since then, has been recognized and included in all National Plans as a strategy to regulate urbanization for balanced regional development.

In Nepal, there is a need not only to address the existing disparities in the availability of infrastructure services and facilities between rural and urban areas but also in the socioeconomic fronts between the two so that rural economy could grow and develop visà-vis urban areas, which eventually leads to the strengthening of rural-urban linkages. Some of the notable initiatives include:

- RUPP (1997-2003)
- Small Towns Water Supply and Sanitation Sector Project I, II and III
- Small Towns and Market Center Development Program
- Model Village Development Program
- Regional Development Plans for the Emerging Growth Corridors.

1.3 Addressing urban youth needs

At present, the proportion of economically active population (EAP) is quite high in

Nepal, accounting for 57% in 2011 (54.1% in 2001) due to 'demographic dividend' or 'bonus population'. This situation will continue for two to four decades to come. Nepal aims to reap the full benefits of this 'demographic dividend' by productively employing the EAP in the country's economic development.

In Nepal, the population within the age group of 16 to 40 years is considered as the youth. There are about 2.2 million youth in the country, which constitutes 48.7% of the total urban population in 2011. The Government of Nepal has already enacted National Youth Policy, 2010 to address the issues and needs of the youth. There are 17 working policies covering almost all the important aspects like basic rights to livelihood, education, and employment, as well as empowerment and leadership development, social security, participation in environmental protection.

Similarly, the Youth Vision, 2025 has reviewed the Youth Policy, and has proposed to fix the age of youth as 16-35 years old instead of 16-40 years mentioned in the policy. Further, it emphasizes the need for the provision of education, leadership development and health training to the youth of 16-25 age group. For the youth above 25 years, the Vision recommends, among others, the provision of employment opportunities, and entrepreneurship development.

Inclusive participatory urban planning is advocated as a mechanism to internalize youth involvement in urban development activities. However, cities in Nepal are yet to become youth-friendly as most cities have limited provisions for recreational facilities including inclusive community spaces and sports facilities. Realizing the need to make cities inclusive and to ensure development based on social justice, the Government has formulated important

policies to address the needs of the persons with disability (PWD) of all age groups including youth. Some of the related policies are as follows:

- Disability Identity Card Distribution Guidelines of Government, 2008
- National Policy and Plan of Action on Disability
- Disability Definition, 2006
- Policies and Programs for the disabled in the Three Year Plan (2010/11 – 2012/13).

In order to encourage the youth in selfemployment by providing affordable loan, the Government of Nepal established the Youth and Small Entrepreneur Self Employment Fund (YSEF) in 2009. It is a targeted youth program, which aims at transforming unemployed youth into selfemployed ones by providing concessional loan of up to Rs. 200,000 (approximately 2,000 USD) without collateral, to be invested in agriculture, small business service-oriented enterprises, and enterprises. By lending Rs. 3.2 billion, the YSEF has produced more than 25,000 selfemployed youth. The YSEF has covered 73 districts out of 75 districts (except Manang and Mustang).

Monitoring and evaluation of the YSEF has indicated that cooperatives are more effective than banks and financial institutions in the disbursement of the loans. Regarding fund mobilization and credit risk, the findings are encouraging. There is 90% repayment of loans; 5% of the youth have been able to create employment opportunities for others; and 2% of the youth have employed more than 10 persons in their enterprises by utilizing YSEF fund.

1.4 Responding to the needs of the aged

Similar to the global trend, Nepal is also witnessing an increase in the aging population. Following the World Health Organization (WHO) definition, a person of age 60 years or above is defined as a senior citizen in Nepal. However, Nepal is still 'young' in terms of aging population which, according to the 2011 census, is only 8.13% of the total population.

According to Nepal's traditional norms, family value system and culture, the prevailing practice of taking responsibility to ensure well-being of old aged people primarily lies with the concerned families rather than with the government. It is estimated that 80% of elderly people in Nepal live with their married sons and about 3% with their married daughters.

However, due to gradual erosion in family values with changing social structure, many old-aged people are forced to live a life of destitute in old age home run by charitable organizations. This situation is more common in the case of urban areas compared to the rural areas.

In addition to 230 elders living in the old age home established in 1975 and run by the Ministry of Women, Children and Social Welfare (MoWCSW), there are as many as 1,500 senior citizens living in the old age homes run by charitable organizations across the country.

Until recently, various needs of the aged population hardly made way through the policy making and development agenda. Responding to the needs of the aged people has become a burning issue and a challenge in the overall management of the urban areas in Nepal.

As a response to meet the challenge and to respect senior citizens' significant

contribution in the country's development during their formative and productive periods using their education, experience, and skills, the Government has started recognizing the needs of the old aged people. Accordingly, the Government, through its ministries and concerned agencies, has formulated law, regulations, and various policies to meet a wide range of needs including long-term health care, financial security, protection against violence and discrimination, and enabling environment for their physical, social and psychological well-being.

Some notable policy achievements include:

- Senior Citizen Policy, 2001
- Senior Citizen Health Treatment Program Directives, 2004
- National Plan on Ageing, 2005
- Senior Citizen Act, 2006
- Senior Citizen Regulation, 2008
- Senior Citizens Health Services Implementation Directives, 2012
- Establishment and Operation of Geriatric Wards Directive, 2013.

Over the last two decades, hosts of programs and projects have contributed to the improvement of the status of the old aged population in terms of meeting their social, physical and psychological needs. Representative examples include:

- Government allowance since 1995/96 for persons aged 70 years and above
- Formation of Senior Citizen Protection Section at the MoWCSW in 2013
- Operation of Geriatric Wards in five different government hospitals

- Establishment of Arogya Ashram (health centers) in all 75 districts of Nepal
- Incorporation of issues of the old aged people in district-level regular training programs for health workers.

1.5 Integrating gender in urban development

The integration of gender in development agenda in Nepal largely witnessed welfare approach until the Eighth Plan. The enactment of Local Self-Governance Act, 1999 during the Ninth Plan period (1997-2002) led to 20% reservation for women in ward-level election. It was a significant move to empower women politically by engaging them in political activities and decision-making.

The Poverty Reduction Strategy Paper (PRSP) of the Tenth Plan (2002-2007) linked with the Millennium Development Goals (MDGs), recognized *gender* and *social inclusion* as main cross-cutting strategies for reducing poverty.

Following the political change of 2006, Three Year Interim Plan (2007-10) was prepared focusing on poverty reduction. It was some kind of watershed in integrating right-based gender issues such as gender equality and social inclusion. agenda. development The narrow interpretation of participation made in the preceding Plans was widened to include empowerment both at the macro-level of decentralization and devolution of power and at micro-level of program and project implementation.

Some key policy and program-level achievements towards ensuring gender equality include:

• Reservation of 33% to women in all levels of governance

- Right to inherit properties
- Act for the Amendments of Some Nepal Acts, 2006 in which some 65 discriminatory provisions in existing acts and regulations were amended to ensure gender equality and reduce discrimination
- Declaration of Gender Responsive Budget, 2007-08
- Gender Responsive Budget Preparation Guidelines (GRBPG), 2012
- Gender Equality and Social Inclusion Policy, 2010.

Sectoral agencies of the government are in the process of integrating gender equality and social inclusion (GESI) in their policies, plans and programs. In this connection, the Ministry of Urban Development (MoUD) has prepared GESI Operational Guidelines, 2013 which aims to provide increased access of women, poor and excluded communities in urban development and its resources and benefits. It deals with water, sanitation and hygiene (WASH) and housing, urban development, and building (HUB) sectors.

As an effort to internalize the operational guidelines at organizational level, the MoUD established Social Co-ordination Section both at ministry and department within the organizational set-up to oversee both WASH and HUB sectors.

Other key efforts to internalize GESI agenda at project level leading to gender integration in urban development, urban governance and monitoring are:

 Preparation of Municipal Periodic Plans that prioritize programs for women, and marginalized groups, poor and children using participatory approach in plan-making

- Local government grant in which local bodies are obliged to dedicate 35% of the unconditional grant. Of this, 10% is allocated to the plans and programs directly benefiting the poor women. Another 10% goes to poor children, and the remaining 15% is dedicated to marginalized communities including women.
- Local Governance and Community Development Programme (LGDCP) prioritizes, among others, GESI in its goal of promoting inclusive local democracy through local community-led development.
- Integrating GESI in urban development projects like Urban Development through Local Effort (udle) and UEIP. Both of these have been instrumental in evolving planning methods in the adaption of GESI in urban development projects
- GESI in monitoring of municipal urban development efforts requires municipalities to use Minimum Conditions and Performance Measure (MCPM), 2009 to ensure GESI in project planning and implementation following participatory process.

1.6 Challenges experienced and lessons learnt

Managing rapid urbanization

Managing rapid urbanization in Nepal has become challenging due to uneven distribution of the urban population. On one hand, there is rapid pace of urbanization in major cities due to the availability of basic services and employment opportunities. On the other hand, emerging urban areas are growing very slowly. In this regard, implementation of the NUP, 2007 has not been effective in directing growth to selected secondary

towns for balanced urbanization reducing regional disparity. The policy is not backed by adequate investments in urban development or priority-based comprehensive investment plans linked with the national urban system as later envisaged in the NUDS, 2015.

The severely limited technical and financial capabilities of local bodies and inefficient institutional arrangement at the central level have also impeded the integration of the NUP, 2007 with sectoral plans and programs leading to inefficient investment, duplication and delays in the project implementation. Investment in various infrastructure projects is not integrated with the inter-urban economic linkages, strategy for development of key sectors for local economic base, and rural-urban linkages.

Despite the gradual change in resource constraints by exploring external sources from funding agencies, assigning priority to the urban sector and allocating adequate resource is still a big challenge.

Difficulty in accessing land, insufficient budget allocation and limited institutional capacity for the capital investment in urban infrastructure have remained major challenges in developing new towns and growth points.

Managing rural-urban linkages

Although the promotion of rural-urban linkage has made headway in increasing physical connectivity between rural and urban areas, the constrained investments in a few selected service sectors (like processing and trading enterprises) has limited multiplier effects on the economy. There is a lack of sectoral integration and coordination in formulating policy, programs and projects that promote productive sectors with multiplier effects.

Another challenge faced in strengthening rural-urban linkages is the clustering of enterprises to improve their productivity and profitability by providing common physical and corporate services. This will also contribute to link enterprising activities with municipal spatial planning.

Other issues at planning and project level arise from the lack of coordination to harness the territorial potential of the socioeconomic interdependence among the adjoining areas. The provision made by Local Self-Governance Act, 1999 and Rules, 1999 for a joint advisory committee has not been used effectively.

The exclusion of poorer groups in ruralurban linkage projects during project conception, design, implementation and benefit-sharing has hindered inclusive development.

Addressing urban youth needs

Labor and employment policies, and operational plans and programs so far implemented for the utilization of the youths have not been adequate to address the youth problems both in the rural and urban areas. This is mainly due to the lack of job-oriented vocational education and skill development training, business-related security, and foreign employment promotion.

Despite adopting participatory method, the existing urban development planning practice has not really been able to mainstream the youth's social and physical needs. Current youth policies, plans and programs are limited in terms of addressing diversity within the youth population (rural youth, urban youth, or youth with disability).

Responding to the needs of the aged

The existing acts, regulation and policy have their limitations in terms of old aged people's extended needs related to awareness, employment, participation in policy- making and political life to ensure their human dignity. The overall weak implementation can be exemplified by the delay in implementing many provisions made in the existing policies and plans.

Although senior citizen policy and acts have provisions for the social welfare, there are limitations when it comes to securing their rights to basic social, physical and psychological needs. For example, the provision for making complaints against domestic violence has not been fully implemented due to existing family structure. The policies and acts need to be more right-based than welfare-based.

Likewise, although provisions for senior citizens are made in the proposed Disaster Management Act and National Disaster Response Framework, the materialization of such provisions are not linked with service delivery. Only a few of major development partners in Nepal have policies and programs that address the issues of ageing population to bring the needs of the aged population in the forefront of the development agenda.

Integrating gender in urban development

Despite various provisions in the GESI policies, their internalization into sectoral policies and implementation has been weak due to limited integration with the GRBPG, 2012. Only about eight ministries have internalized GESI in their policies since the TYIP. Many sectoral agencies lack GESI disaggregated data and uniform monitoring system.

Urban development plans are generally prepared using participatory approach in which women participate. However it is seen that the *real participation* of women, especially of the marginalized and disadvantaged ones, is not encouraging in terms of making their voices heard.

The internalization of GESI goals by sectoral agencies including different development partners and NGOs needs to be aligned in order to achieve efficient implementation of GESI concerns in urban development projects. The Operational Guidelines prepared by the MoUD needs to be clear, specific and instructive with required tool kits so that it can be practiced and operationalized at ground level to seek real participation in planning.

1.7 Future challenges and issues to be addressed by a New Urban Agenda

Managing rapid urbanization

Although various policies, programs and projects are being formulated and implemented, the population growth rate fueled mainly by rural-to-urban migration will remain high in major cities and towns for a foreseeable future. The uneven urbanization levels across the country have affected the territorial policy for balanced regional development.

On one hand, the technical and financial resource constraints will limit capacity of emerging towns in keeping pace with rapid growth management needs. On the other hand, small towns will have to work towards retaining the existing population and promoting urbanization.

The New Urban Agenda aims at achieving desired urbanization levels for the balanced distribution of population in towns and cities across ecological and development regions by increasing financing in urban infrastructure and services. This will include exploring creative ways to increase the internal revenue of the local bodies.

The New Urban Agenda also seeks to address the challenges of managing urbanization across new federal states as

envisioned by the new Constitution. With federal states coming into existence accompanied by three tiers of governments – central, provincial, and local, there will be notable change in the current trend and nature of urbanization with the emergence of provincial capitals and towns. Local governments will be more powerful than before.

Managing rapid urbanization through urban and territorial planning will require articulating roles and responsibilities of local governments, their relationships with central and provincial governments, and inter-city relationships.

Managing rural-urban linkages

There is no sharp distinction between urban and rural areas in Nepal as they are in many respects intertwined, interrelated and interdependent. Although emphasis on rural-urban linkage as a tool for balanced regional development is given in various National Plans, clear-cut policy for promoting such linkages is lacking. Many regional centers located in the hills continue to fail to provide economic opportunities and manage migration to major towns in the Tarai.

The need for strengthening capacity of rural service centers, and small, intermediate and secondary towns to attract population, increase investments, create jobs and reduce reliance on primate cities, as strategies to decentralized growth will thus remain challenging in the future. The issue related to inclusion of the urban poor and disadvantaged and marginalized communities at the program level also remains a challenge.

The New Urban Agenda aims at strengthening rural-urban linkages. Such agenda will include pragmatic policies and programs to overcome the issues of jurisdiction between local bodies, creative ways to increase investments in productive

sectors leading to their multiplier effects on the economy, and inclusion of the poor and disadvantaged group in the overall development process.

Addressing urban youth needs

Annually 512,000 youth enter labor market in Nepal according to the Economic Survey (2015/16).But employment the opportunity has not been at par with the growing number. In average, nearly 1,300 young people leave the country daily for foreign employment. Some return back to the country with new skills and are willing to work in gainful and productive sectors. The government, despite its continuous efforts, has not been able to productively utilize economically active vouth population. This situation will remain as a significant challenge in the foreseeable future. Besides, finding out creative ways to involve and increase youth's participation and ownership in urban development process by meeting their social, physical and psychological needs remains a daunting task.

In this context, the New Urban Agenda calls for efficient planning for productive utilization of 'demographic dividend' in the form of youth population. Recognizing the diversity among youth groups and their diverse needs, it aims at involving youth in the overall urban planning and development process.

Responding to the needs of the aged

The population of old aged people and the disintegration of traditional family value system may continue to increase. Besides financial security, the old aged population is at the risk of losing human dignity due to the lack of long-term care and health service provisions, inclusion, awareness, and engagement in public policy and politics. The senior citizen act and policies are rather welfare-based than right-based, which impedes

old aged population from securing rights to dignified living and social freedom.

The New Urban Agenda will focus at the right-based policy and programs based on and comprehensive disaggregated nationwide data on the status of access to and exclusion from various facilities provided by the government. This includes ensuring the need for the social networking and organized activities, and integrating welfare policies with National Disaster Response Framework to cater to their social, psychological and safety needs. In addition to these, the New Urban Agenda will integrate issues of old age population in the policies and programs of development partners for larger resource mobilization.

Integrating gender in urban development

Despite the formulation and implementation of various policies, programs and projects, internalizing them into the working policies of concerned agencies will be challenging for a considerable period in the future. They will require, among others, the placing of special units/sections under appropriate organizational setting, adequate authority and resources to implement plans and programs, recognize the cross-cutting nature of the job and build on institutional memory. Another future challenge includes ensuring real participation of the poorest of the poor, disadvantaged and marginalized women urban planning and development.

The New Urban Agenda includes the continuation of refining right-based approach for GESI to reach out to all the sections of the society through the internalization of the policies and operational guidelines across sectoral agencies, development partners and NGOs.

2. LAND AND URBAN PLANNING

2.1 Ensuring sustainable urban planning and design

The ancient Licchhavi-Malla-era towns of Kathmandu Valley were compactly built and densely inhabited in order to economize on fertile lands and preserve water bodies, maintaining delicate balance between human needs and ecological resources. The ancient towns thus served as the finest example of sustainable urban planning and design. However, the scattered locations of palaces constructed by the Shah-Rana rulers disturbed the delicate plans on which the traditional towns were built. With the fall of Rana regime in the early 1950s which opened the country to outside world, the Valley began to witness rapid urban growth triggered by the influx of migrants. The ecological serenity of the Valley soon became a thing of the past.

In the early 1960s, master plans and physical development plans were developed for the Valley, which marked the beginning of conventional practice of urban planning in the country. However, by the early 1980s, it became obvious that conventional physical planning tools were not effective in controlling or managing urban growth. In response, during 1980s and 1990s, several innovative planning techniques adopted such as integrated action planning (IAP), guided land development, site-andservices, land pooling, urban upgrading, and affordable housing standards, among others. The results were encouraging in terms of planned outputs such as developed land parcels with access roads, infrastructure and finance, and improved skills of planners. These helped attract people and investment to cities and towns. These approaches also

fairly addressed the growing concerns about sustainable development.

Until the preparation of Municipal Periodic Plans was made mandatory, IAP was widely practiced. As a need-based planning process, the IAP facilitated urban development through implementable and realistic projects geared towards addressing the urgent problems more (e.g., improvement, water supply) in the most direct way. IAP linked physical planning with economic planning in the participating integrating multi-sectoral investment plan (MSIP) and physical and environment development plan (PEDP). The elements of IAP have been incorporated in the municipal periodic planning process.

During the last two decades, much effort was made in formulating national urban policy and strategies, which eventually led to the National Urban Policy, 2007 and more recently, the National Urban Development Strategy (draft), 2015. These policy documents aim to guide and regulate urbanization process in Nepal, deconcentrate economic activities outside Kathmandu Valley, redefine conceptual issues on regional planning development, achieve balanced regional and sub-regional development, and create offfarm employment opportunities and serve hinterland. Key supporting activities include:

• Strengthening of Kathmandu Valley Development Authority (KVDA) as a unified planning body for the Valley: KVDA has recently drafted 20-Year Strategic Development Master Plan, 2015 – 2035. • Empowerment of municipalities: All erstwhile 58 municipalities have completed their first-generation periodic plans. Building construction and design is being regulated through the issuance of building permits.

Over the last two decades, an array of programs and projects has contributed to the development of urban and peri-urban areas in the country including:

- RUPP (1997-2003)
- Small Towns Water Supply and Sanitation Sector Project I, II and III
- Small towns/ market center development programs
- Model village development programs
- Regional development plans for the emerging growth corridors.

2.2 Improving urban land management, including addressing urban sprawl

Efforts in Nepal have been directed to increase people's access to land for housing. However, access to land has been increasingly difficult due to the competing demands for housing, industry, commerce, infrastructure, transport, and agriculture, along with the need for open spaces and green areas, as well as the need for protecting fragile ecosystems.

The supply of urban land is generated mostly from the premature conversion of agricultural land. In Kathmandu Valley and other major urban areas, land brokers have been playing a crucial role in assembling lands. The effects are that a small part of the city would have wide streets with regular road pattern while activities would be concentrated along the main roads showing a linear but irregular pattern. Such developments typically have low density as

access is gradually provided through the help of brokers. Besides being costly, this has resulted into circuitous roads, making provision of basic amenities like water and sanitation difficult. The access for service vehicles such as fire engines and ambulances is inadequate in most places. There is a lack of space for recreation and emergency rehabilitation purposes.

In response to the early signs of haphazard development, urban guided development (GLD) projects were initiated in 1988 to improve existing infrastructure by reorganizing road network in and around the project areas. The GLD project contributed in preventing urban sprawl by ensuring a better use of the land and by encouraging infill development. Although some site-and-services schemes were also introduced in late 1970's with a much wider scope than the GLD projects, these schemes soon became unpopular as original land-owners would get displaced from their places. Moreover, land acquisition became increasingly difficult because of the rising prices.

Beginning in late 1980s, the concept of land pooling made headway with several projects getting underway. So far, 12 land pooling projects have been implemented within Kathmandu Valley (area: 260 hectares, housing plots: 12,160) with 11 projects coming up (area: 405 hectares; housing plots: 10,000). Land pooling projects are also being implemented outside the Valley. Efforts are being made to mitigate sprawl through land readjustment projects with an objective to create nodes out of such projects where more intensive land use is envisaged leaving aside agricultural land.

Although there were attempts to encourage growth of Tarai towns and foothill towns in the 1980s, most of the investments in the past were made in Kathmandu Valley. Competitiveness of Kathmandu only

increased with time. Moreover, weak governance has made it a very attractive place for investments in land and real estate upon which the city economy now relies heavily. In Kathmandu and Lalitpur cities within Kathmandu Valley, over 1,500 hectares of land have been developed through private initiatives over the past decade, and that also without any formal urban financing. In recent years, the role of the private sector in housing and urban development has changed markedly.

Government agencies at different levels have supported community efforts in improving infrastructure and service conditions. The poor are vulnerable to eviction, natural disasters, and calamities. In urban areas, the location of low-income settlements on steep slopes and flood plains also makes them vulnerable. Urban upgrading programs have been launched in slums and informal settlements with positive effects on housing conditions.

2.3 Enhancing urban and peri-urban food production

Most of the urban growth in Nepal is happening at the expense of fertile farmlands. In the absence of clear policies on the preservation of farmlands, cities are using peripheral land for urban related purposes in a wasteful manner. Existing serviced land and infrastructure in the peripheral urban areas are often inadequately developed and used.

Kathmandu Valley and the Tarai area are stark examples of how agricultural lands are prematurely falling prey to urbanization. Farmers in peri-urban and urbanizing areas are increasingly abandoning their traditional occupation in favor of financially more attractive and less labor-intensive job opportunities created by urbanization. Declaration of new municipal areas has also expedited sprawl with the construction of

new buildings on hitherto farmlands. Considering ever-increasing demand for food in rapidly growing cities, food security has emerged as a critical urban concern.

In Nepal, urban agriculture has gained attention as a legitimate urban issue only in recent years. So far, the tendency among urban policy makers had been to view agriculture as a sector non-compatible to urban development. There has been renewed interest in integrating the issue of food security into urban development process.

Amid growing concerns about increasing fragmentation of fertile lands unplanned urbanization, the government promulgated Land Use Policy, 2072 BS with an aim to encourage optimal use of land. The policy has divided land into eleven agricultural; categories: residential: commercial: industrial: mines and minerals: cultural and archaeological; river and lakes; forest; public use and open spaces; construction materials extraction; and other specified areas. The main objective of the policy is to ensure that fertile land is used for farming only. The policy also talks of adopting land pooling concept to acquire land for development projects. However, implementation of the policy has been hindered by the absence of related act and regulations.

The National Agricultural Policy, 2004 was promulgated with an objective to contribute towards ensuring food security and poverty alleviation through a commercial and competitive farming system. Although the policy does not specifically address urban or peri-urban urbanization, it seeks to establish a land bank with arrangements made with the participation of the local bodies in order to provide information services relating to the availability of farmlands to those who wish to buy or sell such lands for agricultural purpose as well as to provide

credit facilities to the needy ones. These provisions are expected to have positive implication for the preservation of farmlands within urban areas as well as for the promotion of urban agriculture. The National Urban Development Strategy (draft), 2015 has also recognized promotion of urban agriculture as one of the major strategies for improving urban environment.

2.4 Addressing urban mobility challenges

During the last few years, cities of Nepal have experienced sudden rise in the severity of traffic congestion and accidents coupled with rapid deterioration in air quality. It will take much more time and efforts to reverse the rising tide of traffic congestion. Only more coherent urban transport and land use planning can solve such problems effectively in the long run.

Earlier roads used to be a part of built environment. People gathered and celebrated cultural and social functions on Now roads roads. have divided communities. The current approach is also to create vibrant environment at locations accessible to transits even though neighborhoods are encroached and disrupted through transits. Transit is seldom integrated with the neighborhood development.

There is an inadequate emphasis on the use of public spaces including road junctions and privately shared spaces for creating vibrant urban ambience. Even the territories of many important temples have been compromised for immediate traffic relief.

In Nepal, building bye-laws and land use principles are mostly governed by the existing road system in the area. Land use changes are allowed in view of the developments induced by transport network. With ease in transport, various social service activities as well as economic activities also flourish. Transport is the most important determinant for the growth of cluster economy. However, asymmetric emphasis on developing transport network alone without due respect to proper integration with land use – as is often the case in Nepal – goes against the theory of planned urbanization.

There is a flawed perception in Nepal that road widening solves traffic congestion. It can only provide immediate relief but as long as the number of vehicles keeps growing, road widening alone cannot help. The wise strategy would be to invest in public transport system, which is still in poor shape in Nepal.

After nearly a decade-long gap, Sajha Yatayat, a transport cooperative (with majority shares owned by the government) resumed its services in 2013 with the operation of 16 large buses along two trunk routes in Kathmandu Valley. The fleet and services have since been expanded. Private companies have also started operation of large buses in Kathmandu Valley.

Gradual improvement in the public transport sector in Kathmandu Valley, hitherto dominated by small vehicles, notably and notoriously by microbuses, is a positive development. However, the sector still needs more investment and expansion not only in Kathmandu Valley but also in other growing urban regions outside the Valley.

The role of integrated land use planning for improved urban mobility is being increasingly realized in the urban planning domain in Nepal as evident from the following completed or ongoing assignments:

• Formulation of National Transport Policy, 2001

- Completion of the study for Kathmandu Sustainable Urban Transport Project (KSUTP) with project preparation currently underway
- Completion of Asian Development Bank-supported Urban Transport Management Project for Biratnagar Sub-metropolitan City integrating land use planning and transport management
- Road widening in Kathmandu Valley (ongoing)
- Japan International Cooperation Agency (JICA)'s on-going work on sustainable urban transport for Kathmandu Valley
- Increase in the operation of large public buses in Kathmandu Valley.

2.5 Improving technical capacity to plan and manage cities

Most urban planning tools such as IAP (which was a by-product of training), building bye-laws, building codes, financing tools, and environmental guidelines were developed to increase the capacity to plan and manage cities. Equipped with planning tools and related trainings such as task project training and building codes implementation training, the capability of municipalities has increased over time; they are not as center-driven as they were in the early nineties.

Moreover, Local Self-Governance Act, 1999 and Rules, 1999 have envisaged to empower municipalities in line with the spirit of self-governance and autonomy. Municipalities can develop bye-laws to suit their needs. Several municipalities have developed municipal bye-laws and separate guidelines for waste management.

Likewise, municipalities are also required to prepare medium-term Periodic Plans covering various development themes and ensuring proper public consultation at ward levels. So far, all erstwhile 58 municipalities have prepared their first periodic plans, and newly declared municipalities are preparing for the same. In addition, municipalities are also required to prepare MTMP guided by a perspective plan.

The MoUD was formed in 2011 with an aim to foster planned urbanization development, manage urban growth and issues, improve urban environment, and productivity increase urban opportunities. Although municipalities function under a separate ministry -Ministry of Federal Affairs and Local Development (MoFALD), the MoUD has been technically supporting municipalities, often through its arm, Department of Development and Urban Building Construction (DUDBC), in the preparation of periodic plans and in the implementation of building codes.

In order to make the municipal governments competent to deal with urban management problems, efforts are being made through the following:

- Enhanced local resource base through the creation of development fund as well as taxation, and grants
- Capacity building through training programs
- Technical and planning input from the central government through DUDBC
- Formulation of appropriate standards for buildings and infrastructure
- Research and design on building design, appropriate technology, construction materials, and construction methods
- Implementation of building bye-laws and building codes

- IAP, Periodic Plan (with MSIP and PEDP), and MTMP
- Sustainable financing approaches by engaging Town Development Fund (TDF).

2.6 Challenges experienced and lessons learnt

Ensuring sustainable urban planning and design

Infrastructure development provision remains weakly coordinated with the overall development of city. Unearned income is rarely captured. There is lack of infrastructure extension and neighborhood level planning.

As land distribution becomes more skewed, land issues ought to be resolved more rigorously. If accessibility to land is to be linked with planned urban development, the government needs to exercise adequate control on land use.

Likewise, the trade-off between growth and sustainability needs to be addressed, including regulation of urban growth through physical development plans.

There is growing regional disparity in urban growth and development. Increasing rural-to-urban migration of largely unskilled and poor people has strained already poor urban infrastructure and services. Robust regional development strategy is needed in response to rapid urbanization. Socio-economic planning should be coordinated with spatial planning at regional or sub-regional level with due consideration to functional hierarchy of settlements.

Despite some progress in urban planning, land development, local empowerment, and housing delivery system, there are several challenges to overcome. Technology and research works on building materials have not improved much. Progress on institutional development is rather slow.

Likewise, the market has set housing price unaffordable to most families. Despite individual increased investments on housing, the private sector could not contribute much in social housing due to institutional constraints and profitability. While some areas of urban development have become highly profitable (e.g., education and health), other sectors like solid waste and water supply are not adequately financed.

Kathmandu Valley is the most important urban region in the country. However, due to unplanned concentration of economic activities and investment, Kathmandu Valley continues to face unprecedented urban growth, accompanied by ecological and environmental problems. The unique built environment and cultures in the traditional settlements of the Valley are at increased risks due to commercialization of land use and gentrification.

Improving urban land management, including addressing urban sprawl

Ineffective planning and land use regulations have resulted into unplanned and spontaneous growth of urban settlements within and beyond municipalities. This has encouraged low-density urban sprawl.

Upgrading of the existing housing stock and built environment remains largely ignored, entailing households to move out to the low-density area at the city periphery.

Unregulated, informal and substandard land subdivisions are rampant. It is difficult to control premature loss of agricultural land as ownership rights are complex due to unclear land titles and secured tenancy rights. Legal and administrative hindrances exist in the formal land development process. On the other hand, many land pooling project sites remain underutilized.

Enhancing urban and peri-urban food production

Urban agriculture has gained attention as a valid urban issue only in recent years due to international success stories. So far the tendency had been to view agriculture as a sector non-compatible to urban development. However, there is no regulation so far to control or regulate premature conversion of farmlands into urban use. Likewise, no specific policy exists on urban agriculture. National Agricultural Policy 2004 does not address urban agriculture.

Addressing urban mobility challenges

The flawed perception that road widening solves traffic congestion needs to be corrected. The sustainable solution to traffic congestion is to invest in public transport system. Existing deficiencies such as monopoly of private transport entrepreneurs should be mitigated.

Land use changes are influenced mainly by investments. There is a need for integrated land use planning. Urban transport planning should be responsive to the changing transport needs brought by urban growth. Instead of managing for the transport backlog caused by rapid growth, planned integration will allow continuous balancing between land use change and transport management.

Improving technical capacity to plan and manage cities

There is lack of competence in harnessing the potentials of governance structure and stakeholders' engagement. Managerial and technical capacity is limited both at center and municipal level. The ability to use resources fairly is not ensured. Local governance is weak and not linked with the improvement in access of people to resources, goods, and services.

In order to make local government competent to deal with urban management problems, it should be able to create its own resource base through the creation of development fund as well as taxation. So far most municipalities depend on grants from the central government.

2.7 Future challenges and issues to be addressed by a New Urban Agenda

Ensuring sustainable urban planning and design

The trade-off between growth and sustainability must be recognized and addressed. There is a growing consensus that cities should be compact, livable, economically vibrant, and environmentally sound. Nepal has a history of compact urban settlements; the journey back to the sustainable urban form should not be delayed.

Nepal is committed towards the fulfillment of SDG Target 11.3 ("By 2030, enhance inclusive and sustainable urbanization and capacity for participatory, integrated and sustainable human settlement planning and management in all countries") through planned new cities, densification, and managed urban population growth rate.

In Nepal, sustainable urban planning and design cannot be envisioned without considering the country's varied geographical features along with local art, architecture, and heritage (both tangible and intangible). A home to some of the world's greatest heritage sites, Nepal joins the global initiative to "strengthen efforts to protect and safeguard the world's cultural and natural heritage" (SDG Target 11.4) from possible detrimental impact of urbanization. This also calls for the regeneration of

traditional settlements undergoing economic downfall.

Improving urban land management, including addressing urban sprawl

Land is a scarce resource, and more so in the urban context. The existing land practices management need major improvements in order to deal with competing urban land requirements for housing, industry, infrastructure, transport as well as public and green spaces in line with SDG Target 11.7 ("By 2030, provide universal access to safe, inclusive and accessible, green and public spaces, in particular for women and children, older persons and persons with disabilities").

An effective planning intervention in order to achieve urban growth with sprawl is to categorize urban and territorial areas surrounding urbanized core into Urbanization Restriction Area (e.g., forests, parks, fertile lands) and Urbanization Promotion Area (Figure 1), as also included as a strategy in the 14th Plan Approach Paper. This is more necessary and applicable in the case of new municipalities with undeveloped hinterlands.

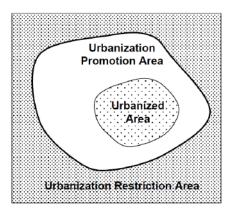


Figure 1: Urbanization promotion and restriction area

Source: Joshi (2007)

By 2020, all municipalities will have a zoning plan with three categories of land use: a) Urban areas b) Would-be urban areas and c) Conservation areas with rural characteristics. The identified urban areas will be densified through urban upgrading. The would-be urban areas will be planned with necessary infrastructure and services following the principle of land pooling. Conservation areas, in principle, will not be available for development. Those areas will be conserved to provide the necessary ecosystem services for the entire municipality as well as natural resources for the upkeep of the urban areas. The amenities created in the urban core will be made equitably accessible to the rural people residing in the neighboring areas. The urban core will supply the necessary inputs and financial resources for the upkeep of the natural resources in these areas. The MoUD will work closely with development ministries to help them meet their demand for urban land for carrying out their activities in a sustainable manner. Access to urban services including, mobility, solid water and sanitation. waste management and drainage will be improved. As a response to climate change, energy efficiency will be aimed at. Urban culture will continue to be a priority component of urban plans.

Compact, walkable neighborhoods should be developed through proper densification and infill development which would lead to optimal use of available land as well as decelerate urban sprawl. High density is culturally tolerated in Nepal, which could be an advantage.

If accessibility to land is to be linked with planned urban development, the government must possess and exercise adequate control on land use. Given very strong private control over land in Nepal, land development schemes (e.g., GLD, land pooling) should be launched under peoplepublic-private partnership (PPPP) modality.

Enhancing urban and peri-urban food production

Urban agriculture is linked with ecology and food security. As more and more predominantly rural areas have been declared amalgamated as or into municipalities, significant hectares of farmlands now lie within the jurisdiction of municipalities. Preservation of urban agricultural land is important from the national perspective as well - to achieve SDG Goal 2 ("End hunger, achieve food security and improved nutrition and promote sustainable agriculture").

Nepal is moving ahead with a new land classification system envisioned in the Land Use Policy, 2072 BS. An Act to implement the policy will significantly help in the preservation of urban farmland.

Addressing urban mobility challenges

Land use should be integrated with transport planning to form development patterns that reduce commuting demands (in terms of travel time or distance), and this possible through appropriate is densification (Joshi and Kono, 2009) such as transit-oriented development (TOD). Intermixing housing, business, and urban amenities in close proximity to public transport stations integrates long-distance travel by mass transit and short-distance (within-neighborhood) travel on foot or by using non-motorized transport modes.

The TOD also aligns with the SDG Target 11.2 ("By 2030, provide access to safe, affordable, accessible and sustainable transport systems for all, improving road safety, notably by expanding public transport, with special attention to the needs of those in vulnerable situations, women, children, persons with disabilities, and older persons").

Roads should connect communities, not divide them. Road widening should be aimed at improving mobility for all citizens, regardless of their age, economic status and mode of commuting, and not just aimed at making more space for private cars.

Improving technical capacity to plan and manage cities

It is imperative to build ability of multiple stakeholders and institutions at different levels of governance who are involved in planning and managing cities. It is also important to articulate their role, authority, scope, and limitation.

As local governments, municipalities are expected to gain and exercise more legal powers in the course of implementation of the new Constitution. As of now, most of the municipalities are financially weak. Newly declared municipalities will need support for a long time.

Besides improving human resources and logistics, technical capacity of municipalities can also be enhanced through partnership and collaboration such as with academia for management of knowledge products, with development partners for implementation of development projects, or with other municipalities for synergy.

The main purpose of capacity development is to make goods and services easily accessible to all. It will focus on knowledge management and transfer of technology. It will be directed to the ability of preparing situation-specific rules and regulations. Data collection and analysis will be a priority area to be carried out with the engagement of all stakeholders. Information communications and technology (ICT) will be integrated into governance and service delivery to transpire the concept of 'smart' cities.

3. ENVIRONMENT AND URBANIZATION

3.1 Addressing climate change

Nepal has been experiencing serious impacts of climate change in the areas related to livelihood such as water resources, biodiversity, forestry, agriculture, infrastructure, and health. Climate change impacts are of diverse nature, ranging from retreating of glaciers and the thinning of snow deposits in the Himalayas, glacial lake outbursts, landslides, and flooding to heat and cold waves. The situation is aggravated due to the country's weak economy, landlocked geography, tectonically active areas, high precipitation during monsoon, difficult terrain, and high population growth rate.

Nepal has made significant efforts to reduce impacts of climate change through policy formulation, institutional strengthening, and program development and implementation. The Government of Nepal has given due priority to the international protocols and commitments on climate change including the United Nations Framework Convention on Climate Change (UNFCCC) and the SDGs addressing climate change.

Nepal prepared National Adaptation Programme of Action (NAPA) in September 2010 to address immediate and urgent adaptation needs. Nepal's Climate Change Policy, 2011 aims to improve people's livelihoods through climate change impact mitigation and adaptation activities, and obliges to channel over 80% of the total climate finance to grassroots level activities.

Likewise, Nepal has also prepared National Framework on Local Adaptation Plans for Action (LAPA) to localize and ensure integration of climate change adaptation in local planning.

Prime Minister-led Climate Change Council (CCC) and Ministry of Population and Environment (MoPE)-led Multistakeholder Climate Change Initiative Coordination Committee (MCCICC) and Climate Change Program Coordination Committee (CCPCC) are in operation.

The NAPA follow-up projects are being implemented including Strategic Program for Climate Resilience (SPCR), Nepal Climate Change Support Program (NCCSP) and Ecosystem-based adaptation (EbA), among others.

Likewise, Environment-Friendly Local Governance (EFLG) Framework has been introduced with the objectives of integrating environment, climate change adaptation and disaster management in the local planning processes.

The Forestry Sector Policy, 2014 has been updated. The Government of Nepal has announced Forest Decade (2014-2023) with the theme: one house one tree; one village one forest; and one town several parks.

The National Biodiversity Action Plan (2014-2020) provides a broad framework for developing a comprehensive work plan for forests, protected area system, wetlands, mountains, and agriculture. The forests and watersheds lying on the chain of Siwalik Hills are also being managed on the basis of upstream-downstream linkages. To manage Chure area by establishing linkages with upper and lower belts and to make The President Chure Preservation Program more effective by framing an integrated action plan for watershed and river systems, The President Chure Tarai Madhesh Preservation Program has been designed in 2014-2015.

Nepal has initiated knowledge generation and dissemination by establishing a Climate Change Knowledge Management Centre. Several governmental, non-governmental and community-based organizations, and academic and research institutions are involved in generating and disseminating data and information on climate change and its impacts.

As a Least Developed Country (LDC) Party to the UNFCCC, Nepal has recently initiated National Adaptation Plan (NAP) formulation process to address mediumand long-term adaptation needs of the country. The NAP process is coordinated by the MoPE which is the focal point of the UNFCCC in Nepal. The MoUD is leading the thematic working group on urban settlements and infrastructure.²

3.2 Reducing disaster risk

Nepal is prone to natural calamities such as flood, landslide, avalanches, earthquakes, fire, cyclonic winds and hailstorms, cloudburst, drought, famine, and epidemics. Industrial accidents, explosion, traffic accidents, and hazardous events associated with poisonous substances have also been recorded.

The Natural Calamities/Disaster (Relief) Act, 1982 has been amended thrice – in 1986, 1989, and 1992. The National Action Plan on Disaster Management in Nepal, 1996 has four key plans: disaster preparedness, disaster response, disaster reconstruction and rehabilitation, and disaster mitigation. The Local Self-Governance Act, 1999 has given due

The Ninth Plan (1997-2002) underlined the need to strengthen disaster management capability by adopting various possible means. The Tenth Plan (2002-2007) gave special attention to disaster management while developing infrastructure and making construction and development projects sustainable. It designated the Ministry of Home Affairs (MoHA) as the national focal point for disaster management.

The Three Year Interim Plan (2007-10) recognized disaster as one of the major impediments to national development. Similarly, the Three Year Plan (2010/11-2012/13) was also responsive to disaster risk reduction (DRR). In May 2009, the Government of Nepal launched the comprehensive Nepal Disaster Risk Reduction Consortium which brings together financial institutions, humanitarian agencies, and development partners for partnership with the Government of Nepal. Other achievements include formulation of National Strategy for Disaster Risk Management, 2009 and the National Disaster Response Framework.

Water Resources Strategy, 2002, National Water Plan, 2005, and Water Induced Disaster Management Policy, 2006 are sectoral plans and policies that address natural disasters relating to floods and landslides at the national level. The

public health (including water and sanitation); (v) climate-induced disasters, (vi) urban settlements and infrastructure; and (vii) tourism, natural and cultural heritage whereas the CWGs cover (i) gender and marginalized group (social inclusion) and (ii) livelihoods and governance. Each working group is led by the concerned ministry.

emphasis to interrelationships among development, environment, and disaster explicitly and implicitly. Likewise, the Local Disaster Risk Management Planning Guideline was formulated by the MoFALD in 2011.

² The MoPE engages seven thematic working groups (TWGs) and two cross-cutting working groups (CWGs) in the NAP formulation process to cover climate change sensitive sectors. The TWGs cover (i) agriculture and food security, (ii) forests and biodiversity, (iii) water resources and energy, (iv)

Department of Water-Induced Disaster Prevention was established in February 2000 under the then-Ministry of Water Resources.

The National Emergency Operations was instituted Centre (NEOC) December 2010 by the MoHA with the objectives of working as a coordination and communication point for disaster information across the country, engaging government agencies and other response and recovery stakeholders. The National Platform for Disaster Risk Reduction was established in 2008 as a national mechanism for coordination and policy guidance on DRR. The MoHA has also prepared the Guidance Note on Disaster Preparedness and Response Planning, 2011.

National Building Code (NBC), 1994 was brought in to mitigate the effects of earthquakes in urban areas. To its original 20 volumes, three volumes were added in 2003.

The National Reconstruction Authority (NRA) was established on 25 December 2015, with the mandate to plan and coordinate the implementation of the reconstruction and rehabilitation program and rebuild infrastructure settlements devastated by the earthquakes of April 2015, and make Nepal more resilient natural hazards. to The Reconstruction and Rehabilitation Policy, 2016 provides policy instruments for steering reconstruction and rehabilitation. The Post Disaster Needs Assessment prepared in 2015 by National Planning Commission (NPC), with updates, has become the basis of strategies, priorities and financial requirements for a Post Disaster Recovery Framework.

3.3 Reducing traffic congestion

Rapid urbanization and increasing economic activities in cities have led to dramatic increase in vehicle ownership in Nepal, particularly in urban areas.

In FY 2013/14, the total number of vehicles registered in the country was 198,343, out of which two wheelers comprised of about 82.7%, light vehicles (car, jeep and pick-up) 8.6%, and public utility vehicles (bus, mini bus and microbus) shared 2.2%.3 In 2015, the number of total vehicles reached 1,925,434, a large share (78%) of which included motorcycles. Over the period 2008-2013, the national average annual growth rates of motorcycles and 4-wheel light vehicles (car, jeep, van) were 19.5% and 8.4% respectively. With easy access to credit facilities, vehicle ownership is increasing. Car ownership is expected to increase as residents become more affluent and young families riding motorcycles switch to cheap cars manufactured precisely for their needs.

The current pattern of motorization has escalated traffic congestion, air and noise pollution, and traffic accidents. Growing urbanization along with sprawl and increasing numbers of private and public vehicles in the major urban areas have resulted into increased complexity of traffic congestion (with pedestrian and vehicular conflict), deterioration of road safety, and poor air quality. This has led to the overall degradation of the quality of life in urban areas.

Around 75% of vehicles registered in Bagmati Zone are assumed to be operating within Kathmandu Valley. 79.8% of the vehicles registered in Bagmati Zone are motorcycles.⁴ The modal split travel share

39

³ http://www.dotm.gov.np/en/vehicle-registration-record.

⁴ http://www.dotm.gov.np/en/vehicle-registration-record.

in Kathmandu is 26% by motorcycle, 28% by bus, 41% walking, 4% by car and 1% by bicycle (MoPPW & ADB, 2010). Public transport accounts for only 28% in case of Kathmandu Metropolis.

In Kathmandu Valley, most of the freight is carried by large trucks and tankers that enter into the Valley daily from Nagdhunga. During the months of November and December in 2014, 592 large trucks and 59 tankers entered in the Valley; 605 trucks and 137 tankers left the Valley daily. Likewise, 641 buses entered while 665 buses left the Valley daily from Nagdhunga (MoUD, 2015).

The first Vehicle Act was enacted in 1964 to manage public transport and the vehicles plying on roads. It was followed by transport Management Act, 1970. Later, a combined Vehicle and transport Management Act, 1993 and Regulations, 1998 replaced them. The Vehicle and transport Management Act, 1993 addresses road safety issues along with traffic management through route permit and traffic control measures.

The Public Road Act, 1975 and the Road Board Act, 2002 also consider some aspects of road safety (e.g., implementation and management of traffic flow, vehicle axle load, and right of way).

The National Transport Policy was formulated in 2001 with the objectives of developing reliable, cost effective, safe, and sustainable transport system that promotes and sustains the economic, social, and cultural and tourism development of Nepal as a whole. The policy also stresses on reducing harmful emissions arising from transport operation.

3.4 Reducing air pollution

Increasing urbanization, increasing number of vehicles, industrialization, poor

maintenance of roads, improper management of construction materials and debris, and improper management of solid wastes are some of the prevailing factors for deteriorating urban environment. The latest Environment Performance Index (EPI) 2016 released at the World Economic Forum puts Nepal nearly at the bottom assigning 177th position among 180 countries in terms of air quality. The EPI 2014 ranked Nepal at 139. It is estimated that 63% of total particulate matter less than or equal to 10 micrometers in diameter (PM₁₀) in Kathmandu Valley comes from vehicles and re-suspended road dust. The main sources of air pollution are smoking vehicles, resuspension of street dust and litter, black smoke plumes from numerous bricks kilns, and refuse burning.

The Constitution of Nepal, 2015 has guaranteed every person the *right to live in a clean environment* as a fundamental right and mandates the state to make necessary arrangements to maintain clean environment. It further states that "the victim of environmental pollution and degradation shall have the right to be compensated by the polluter as provided for by law."

The Industrial Enterprises Act was introduced in 1992. The Environmental Protection Act was introduced in 1997 providing legal provision to maintain clean and healthy environment by minimizing adverse impacts as far as possible. The Climate Change Policy, 2011 has aimed at adopting low carbon development path, which provides co-benefits for reducing air pollution.

The Nepal Vehicle Mass Emission Standard was introduced in 2000 and revised in 2012. Now all vehicles (except heavy equipment vehicles) imported to Nepal require compliance with EURO III emission standard. The National Ambient Air

Quality Standard was introduced in 2003 and updated in 2012.

The then Ministry of Population and Environment (MoPE) started monitoring ambient air quality through six monitoring stations in 2002. Nepal initiated activities for monitoring of exhaust emissions in Kathmandu Valley in 1993, and issuance of green sticker was enforced since December 1999. The vehicle emission testing is only limited within Kathmandu Valley and is applicable only to three and four wheelers.

The government banned the operation of heavily polluting diesel three-wheelers and import of new two-stroke and second hand vehicles in 1999, in an effort to combat air pollution in Kathmandu Valley. This initiative prompted the scaling up of electric three wheelers (*safa* tempos) for public transport.

In 1993, seven *safa* tempos were introduced in Nepal, as part of a USAID supported project. The *safa* tempos are locally produced in Nepal. There are currently 600 *safa* tempos operating in 17 routes within Kathmandu Valley; however this number has remained static since 2000. These *safa* tempos, driven mostly by women drivers, provide environment-friendly mobility to about 100,000 commuters daily.

Some of the private sector initiatives have also contributed to improving urban environment. The public transport service in Kathmandu Valley is exclusively provided by the private sector. About 28% of the travel in Kathmandu is on public transport. Sajha Yatayat has restarted its service in 2013 under cooperative model with 16 standard buses of Euro III emission standard.

Emission standards for in-use and new diesel generators, industrial boilers, cement industries and crusher industries were introduced in 2012. In 2003, old polluting

brick kilns in Kathmandu Valley were banned by the government, which was followed by the introduction of less polluting technologies, mainly fixed chimney and vertical shaft brick kilns. The Brick Kiln Stack Emission Standard was introduced in 2008.

In 2007, the government started to collect pollution tax of Rs. 0.5 from each liter of petrol and diesel sold in Kathmandu Valley. However the provision to deposit pollution tax to Environment Protection Fund as provided in Financial Act 2002/03 has not yet been implemented.

Many non-governmental, academic and international institutions have played an active role in research, policy advocacy and campaigns for clean air and promoting sustainable urban mobility in Kathmandu Valley.

3.5 Challenges experienced and lessons learnt

Addressing climate change

Long-term research and comprehensive data are needed to plan adaptation and mitigation programs to deal with future challenges. There is a lack of research and proper documentation of the sectorial impacts of climate change. Lack of scientific data coupled with gap in socio-economic understanding and population dynamics and their interaction with natural resources make our vulnerability assessments less reliable. The adaptation and mitigation strategies may vary due to the varied ecological regions and economic situations of different regions of the country.

Selection of appropriate technology and funding for addressing climate change are two major challenges. While the focus needs to be on attracting additional funding, it is equally important to ensure that the available funding is effectively utilized.

The overall capacity of the sector ministry as well as other scientific and administrative bodies including Department of Hydrology and Meteorology, Alternative Energy Promotion Centre, National Academy of Science and Technology, and Department of Environment, among others, needs to be enhanced in order to deal with climate change issues in an efficient manner.

There has to be an improved inter-agency as well as intra-agency coordination mechanism (within the ministry and departments) along with an effective monitoring mechanism. An enabling environment needs to be created for various actors in the field of climate change mitigation and adaptation. It is important to integrate climate change in urban development.

Reducing disaster risk

Lack of comprehensive policies on DRR and management is one of the crucial challenges that Nepal faces along with the lack of strategic planning for prevention and preparedness. As various organizations and line agencies are involved in different areas, lack of coordination among them is a challenge in implementing the DRR activities. Lack of political will and priority makes integrating DRR into national development a difficult task. After the 2015 Earthquake, making housing settlements safe and resilient has become one of the greatest challenges.

Another key challenge lies in getting updated, credible and accessible disaster data information which can play a key role in the development of policy, plans and programs to adequately address vulnerabilities and disaster risks. The irreversible damages caused to the natural resources due to excessive use, poverty, and lack of government funding go hand in hand in posing a challenge in DRR.

For sustainability and success of DRR, it is vital to link livelihoods of marginalized communities with DRR. This can be done through awareness raising and training on preparedness. It is important to use indigenous knowledge, innovation and education to build a culture of safety and resilience at all levels. Disaster preparedness is very significant in effectively dealing with disasters when they occur. Development of early warning system in protecting communities from floods and landslides could be helpful in ensuring sustainability and DRR.

Proper site selection based on geological investigations and risk sensitive land use planning can help build disaster resilient settlements. Building Bye-laws and National Building Code should be enforced all over the country including rural villages. Rights of community people should be protected through government policy and appropriate mechanisms; and community awareness programs should be implemented.

Reducing traffic congestion

Rapid urbanization, higher economic growth, economic restructuring, significant change in spatial development, increasing demand for transport and fossil fuel, and introduction of new technology in the transport sector are some of the pertinent issues in the transport sector in Nepal. The key challenge lies in developing a comprehensive transport system including the railway mode and mass transit systems.

Decoupling economic growth and motorization (mainly cars and motorcycles), and promoting sustainable and environment-friendly means of transport like non-motorized modes and electric vehicles require radical changes in the existing policies and programs. The government faces the challenging tasks of making adequate investment in transport infrastructure as well as in overcoming

technical constraints for infrastructure building. There is also a need for enhancing institutional capacity, regulation, database, and research, apart from maintaining environmental and safety standards in lowcost rural roads.

Maintaining road density and standards is also one of the key challenges in the existing as well as the newly added municipalities. More than 30 km per square km of road network is generally considered as a good standard in order to have reasonable accessibility to every part of the town without traffic congestion. More than 15 km per 1000 road users is considered as a desirable standard. Planning of urban roads with these standards in mind for existing and new urban areas are the challenges ahead.

Integrating various factors like road density standards, vehicle types, and traffic management system can lead to reduction in traffic congestion.

Public transport is still the dominant mode of transport in Nepal, and there is a good commercial viability of public transport in the denser urban areas. There is also a good prospect of zero emission public transport because of the availability of hydro-power generated electricity which needs to be further exploited.

Reducing air pollution

Air pollution is one of the biggest environmental health risks particularly in urban areas like Kathmandu where rapid urbanization and population growth make the situation even worse. The government has introduced some policies and programs to improve air quality and mitigate the risks. However, implementation has been very weak. The challenge lies in implementing the policies in to the new municipalities as well.

There is a lack of a strategic air quality monitoring policy, infrastructure and technology, and the concept of an Air Quality Management System has not been addressed in the national policies. Similarly, there is no Air Quality Information System, and this has limited the scope for comprehensive presentation on the state of the atmospheric environment and on the impact of air pollution on human health.

The most effective measure to improve air quality in Nepal is to reduce vehicle exhaust emission. Electric vehicles and non-motorized transport can play an important role in reducing emission loads. Reviving the existing trolley bus system could also be one of the options apart from other measures.

Diesel vehicles should be avoided to the extent possible as diesel exhaust is very hazardous to human health. Diesel is the main source of fine particles. There are economic tools, such as fuel tax, to discourage the use of diesel vehicles and also to discourage car ownership.

There should be stringent rules and regulations in managing the construction materials and debris management in various construction works as these too are found to be causing air pollution in urban areas. Relocating the polluting industries like cement factories, brick kilns etc. to the peripheral areas, and introduction of environment-friendly brick kilns can also significantly reduce the amount of pollutants in dry winter season. Public awareness campaigns are required to inform the people about the hazards of air pollution and what they can do to avoid or minimize air pollution.

3.6 Future challenges and issues to be addressed by a New Urban Agenda

Cities in the post-industrial period have been planned for effective transport and socio-economic development, and expanded with infinite possibilities created by industrialization. In the process, natural resources have been exploited with adverse impacts on ecological systems of the earth resulting in climate change and disasters.

With increasing globalization through improved technology, the impact of development on ecological systems has shifted from local to regional to global level threatening the survival of human beings. With growing realization of this increasing impact on a global scale, there has been a paradigm shift in the recent years in planning sustainable settlements. Various approaches like the eco-city, low carbon city, green city have been gaining global significance.

It is obvious that urbanization cannot and should not be curbed. Cities are bound to grow in numbers and sizes. How we plan our cities and how we manage our urban ecosystems in relation to other natural ecosystems of the world will largely determine our fate.

Nepal is adopting a federal system. Resource sharing among cities of different states and their linkages with surrounding areas are still uncertain. In this context, maintaining a balance in resource sharing among the states poses significant challenges for the future.

Promote settlements that are resilient to disasters, climate change and other shocks

The New Urban Agenda should emphasize on climate and disaster resilient planning, addressing anticipated risks, creating synergy between mitigation and adaptation, improving climate knowledge and improving the governance situation. There should be considerable efforts made in exploring ways to build partnerships among the key players to devise innovations, which make development works sustainable and responsive to possible impacts of climate change.

Focus should be on making settlements more resilient to natural and human-made hazards, protecting and valuing ecosystems, natural habitats and biodiversity, and reducing the global carbon footprint.

The New Urban Agenda should also focus on adopting and implementing integrated policies and plans towards inclusion, efficiency, mitigation resource adaptation to climate change, and resilience to disasters while planning settlements and cities. This would include pre-disaster risk assessments in urban areas in order to develop a thorough understanding of disaster risks across various dimensions of hazards, vulnerability, and exposure of people and assets. The process will enhance capacity of governments at different levels, development planners, and decision-makers on disaster and climate risks, enabling them to implement risk-informed development at the city and community level.

It is also vital to ensure timely and effective local disaster response to address the immediate needs of inhabitants following a disaster, as well as the integration of the *build back better* principles in the post-disaster recovery process to integrate lessons learnt from past disasters into future planning and resilience-building.

Risk sensitive land use planning is of utmost significance for a country like Nepal with its diverse ecological setting which is prone to disasters of various kinds. Low-risk zones should be prioritized for future urban developments and extensions in order to effectively protect them from flooding, earthquakes, and other hazards. Appropriate building codes, early-warning systems, business continuity plans and contingency plans for building critical infrastructure will be prepared and implemented at the local level.

Foster ecological and resilient cities and human settlements

Recognizing the role of cities as drivers of development, sustainable ecological concepts in planning like eco-city, smart city, and food green city need to be fostered in order to plan sustainable cities. Cities must enable people to thrive in harmony with nature and achieve sustainable development. People-oriented eco-city will require comprehensive understanding of interactions complex between environmental, economic, political and socio-cultural factors based on ecological principles. Cities, towns and villages should be designed to enhance the health and quality of life of their inhabitants, and should maintain the ecosystems on which they depend.

The concepts like eco-city and food green city would need an urban spatial framework that promotes efficient use of land, compactness, mixed uses and appropriate density through infill or planned extension strategies. The framework will trigger economies of scale and agglomeration, increase accessibility, reduce travel needs and the costs of service provisions, enable a cost-effective public transport system, enhance resource efficiency, and ensure environmental sustainability. Moreover, a safe, comfortable and efficient street network, allowing a high degree of connectivity and encouraging public transport, walking and bicycling, will enhance sustainable mobility, economic productivity, and facilitate local economic development.

It is equally important to promote sustainable resource consumption and production patterns, ensuring that they will not exceed the ecosystem's regenerative capacity. This will facilitate efficient management of resources like land, water, energy, materials, food as well as the reduction and management of wastes and the mitigation of emissions of greenhouse gases and air pollutants. The traditional settlements of Kathmandu Valley were planned in balance with nature and hence the principles used in planning these settlements need to be revisited to revive these settlements as eco-cities.

It is necessary to formulate, update and implement urban and territorial policies to safeguard against environmental degradation and to assign responsibilities to appropriate institutions at all levels of government in order to ensure good environmental governance.

Promote safer and resilient communities

Strengthened resilience of city systems enables households, communities, and institutions to resist, absorb, accommodate to and recover from the effects of a hazard, including shocks or latent stresses, in a timely and efficient manner. A resilient city helps to protect its residents, their cohesion as a community, and their habitat by responding, adapting, and transforming whilst taking advantage of reduced risk exposure in ways that restore, maintain, and even improve its essential functions, structures, and identity.

The provision of a well-connected network of open and green public spaces in central and peripheral urban areas facilitates linkages with the surrounding natural environment. This can improve public health and contribute to the quality of life and well-being of all through increased leisure and physical activity, while

protecting and improving urban ecosystem and the services it provides. This can also mitigate climate change risks such as urban heat island, among others. The practices and attitudes of residents and users of urban space, both individuals and organizations, strongly determine the extent of environmental impact.

The accessibility of public space and its inherent communal character needs to be guaranteed. Its inclusive design, sufficient provision and adequate distribution across urban areas (formal and informal) will increase productivity and prosperity while reducing social exclusion.

Public spaces, which consist of open areas (such as streets, sidewalks, squares, gardens and parks) must be seen as multi-functional areas for social interaction, economic exchange, and cultural expression among a wide diversity of people, and should be designed and managed to ensure human development, building peaceful and democratic societies and promoting cultural diversity.

Public spaces should be free-of-charge and free from physical, legal and architectural barriers that discourage the presence of people who are in vulnerable situations, homeless, poor, women, children and youth, older persons, and persons with disabilities.

Green public spaces have positive impacts on health and well-being, and they provide ecosystem services that range from climate change mitigation and adaptation to water and food security.

Promote transit oriented and pedestrian friendly development

Dense urban areas facilitate non-motorized transport including walking, and

discourages use of cars. Congestion can be decreased through land use reforms and pricing. This New Urban Agenda focuses on planning cities for humans and not cars, and improving accessibility and mobility. Sustainable urban mobility means easy access to places where people want to visit; the location of such places should be at close proximity. The emphasis should be on promoting planning and investment for ensuring sustainable urban mobility that links people, places, and economic opportunities.

4. URBAN GOVERNANCE AND LEGISLATION

4.1 Improving urban legislation

In Nepal, local bodies imply district development committees (DDCs) at the sub-national level, and municipalities and village development committees (VDCs) at the local level. The Local Self-Governance (LSG) Act, 1999 forms the legal basis for local governance, replacing the DDC Act, 1991, Municipality Act, 1991, and VDC Act, 1991 in an integrated way. Besides the LSG Act, 1999, local bodies function as per the LSG Rules, 1999, Local Body (Financial Administration) Rules, 2007, and other related rules and operational manuals.

Municipalities are designated urban areas (cities and towns) meeting minimum criteria (including population, infrastructure, and revenues) set out by the government. As of the census year 2011, there were 58 municipalities. With the declaration of 159 new municipalities in 2014/15, the total number has risen to 217. About two-fifth of the total population now lives in municipalities compared to 17% in 2011.

Declaration of new municipalities is a part of the government's strategy to set stage for proper and timely management of urban growth in urbanizing areas. For such strategy to work, urban legislation needs to be effective and efficient. The objective of a legislation is to increase people's access to institutions and resources.

Separate policy for urban development in Nepal was first spelt out in the Fifth Five-Year Plan (1975-1980). Since then, several initiations and improvements have been made in the field of urban legislation as summarized below:

- The Land Acquisition Act, 1977 empowered the government to acquire, through public notification, private land for public welfare, protection of public property or coping with emergency situation, among others.
- The Public Roads Act, 1974 made provisions to acquire lands required for the development, maintenance, expansion, or improvement of the public roads, and to collect development tax from beneficiary landholders in order to maintain convenience and economic interest of the general public.
- The Town Development Act, 1988 provisions defined for development to increase supply of planned urban plots. Town Development Committees (TDCs) are formed under this Act to facilitate planned urbanization by channeling policy- and technical support from the government to the local level. The TDC Act, 1988 replaced the TDC Act, 1963 and Town Planning Implementation Committee Act, 1973.
- Kathmandu Valley Development Authority (KVDA) Act, 1988 led to the formation of KVDA in 2012 as an umbrella planning body for Kathmandu Valley.
- The Ownership of Joint Housing Act, 1997 put forward the concept of group housing to promote high density in urban areas.
- The Building Act, 1998 made provisions for the regulation of building construction works in order to

- protect building against earthquake, fire, and other natural calamities.
- The LSG Act, 1999 defined the role of local bodies for effective and efficient provision of service and facilities to people. The Act also empowered local bodies to collect revenue, and to undertake planning and execution of local development schemes.
- The Build-Operate-Transfer (BOT) Policy, 2000 initiated the concept of public-private partnership for urban infrastructure development.
- The Nepal National Building Code (NBC), 1994 was prepared to improve building design and construction methods, learning lessons from destruction caused by the 1988 earthquake.
- The Town Development Fund (TDF) Act, 1997 led to the establishment and operation of TDF. TDF provides economic and technical support to municipalities to undertake development projects.
- Local Body (Financial Administration) Rules, 1999 was amended in 2005, and replaced by Local Body (Financial Administration) Rules, 2007.
- A system of Minimum Conditions and Performance Measures (MCPM) was introduced in the local bodies (village development committees and municipalities) in the fiscal year 2007/08. All municipal block grants are performance-based. Minimum Conditions (MCs) capture the bare minimum functions of the local bodies, and serve as threshold criteria, that is, if a local body fails to meet any of the conditions, it will not be eligible for the grants. Performance Measures (PMs) cover additional functions beyond the

- MCs, and determine how much more or less a local body will receive in the grants if it meets all the MCs.
- Following the devastating earthquakes of April/May 2015, the Fundamental Construction Bye-laws on Settlement Development, Urban Planning and Building Construction, 2015 were formulated to promote seismic riskresilient urban development.

4.2 Ensuring decentralization and strengthening local authorities

Decentralization has a long history in Nepal. Nepal had party-less Panchayat system for three decades from 1960 to 1990. The Constitution of Nepal, 1962 implemented the concept decentralization through the formation of local bodies at the zonal, district, city and village levels. The Third Plan (1965-70) adopted decentralization as a policy to involve people in the decision-making process, particularly in the planning and development process at the local level. However, actual devolution of power and political rights was limited in such a political system. Local bodies served merely as units under the administrative control of the centralized state.

The TDC Act, 1963 provided the legal base for the government to create TDCs at local level. In case of regional development centers, physical development plans were implemented under Town Planning Implementation Committee (TPIC) Act, 1973. Under the Act, the TDCs are entrusted to implement development schemes prepared by the erstwhile Department of Housing and Urban Development. The Town Development Act, 1988 replaced both of these acts.

After the restoration of the multi-party system in 1990, collective governance

became an appropriate strategy sustaining democracy. The Constitution of Nepal, 1990 lifted ban on political parties, adopted a democratic representative system curtailing the authority of the king, and enshrined fundamental rights. Most steps towards decentralization emerged from the top and reached down to district level where local bodies ranging from the ward committees to the district assembly were formed. However, the Constitution of Nepal, 1990 failed to clearly define the minimum organizational and theoretical basis to materialize decentralization. Despite this constitutional shortcoming, democratic local bodies were established after 1991 under legislation made by the newly elected parliament.

The LSG Act, 1999 was promulgated to form legal basis for local governance in Nepal, followed by LSG Rules, 1999 to implement the Act. The LSG Act, 1999 helped to increase accountability with the revival of local bodies, and thus strengthened the internal structure. At the institutional level, NGOs and the private sector flourished. The LSG Act, 1999 and Rules, 1999 depict the country's twopronged approach for deepening decentralization: from the bottom, empower the communities, and from the top, devolve the power to the district level.

Nepal became a republic after the second popular movement in 2006. Promulgated in 2007, the Interim Constitution was ground-breaking in the sense that it included a separate section on local self-governance (Part 17). However, for being empowered, local bodies should have political, executive, and financial autonomy. The Interim Constitution failed to provide an enforceable guarantee of autonomy to local governments. The functioning, resources and responsibilities of local bodies were vaguely defined. There would be sharing of

accountabilities and revenues between the central government and local bodies.

The current Constitution of Nepal came into effect on Sept 20, 2015, under which the country will have three main levels of structure: federal, provincial and local. The state powers are to be shared accordingly. Under the local level, there will be Village Council, Municipal Council and District Assembly. The local governments will be able to make their own laws without being inconsistent to federal or provincial laws. The country is now in the process of implementing the new constitution.

In terms of governance, local governments though constitutionally empowered, are yet to get elected after a long gap.

4.3 Improving participation and human rights in urban development

The private sector's involvement in different aspects of urban development in Nepal has spurred enormous resource mobilization. The private sector, whether as a community or a group of individuals, has significantly contributed resource for housing development by participating in the process, providing loans for building shelter, or investing in the production of building materials and housing stock. The role of the private sector, in the form of brokers and later real estate companies, in land development is noteworthy.

In Kathmandu-Lalitpur alone, over 1,500 hectares of land were developed through private initiatives over the past decade. The rapid expansion of urban areas with a huge growth in organized housing has clearly shown the potential of the private sector in the financing of urban development.

The private sector has also made contributions in other urban functions including public transport service. It has made an important contribution in the intra-city public transport service. Composition of transport fleet by ownership suggests a strong presence of the private sector.

Strengthening the role of major groups as specified in Agenda 21 has worked as a guiding principle for building partnerships in Nepal. Accordingly, people, families and community groups have played a dominant role in partnership formation. NGOs in Nepal have been working as enablers, mediators and advisors, and play a major role in creating citizen groups. It is important to ensure their participation in decision-making ensuring equitable access to resource and information. Citizen pressure groups help release communitybound resources and urge government and local governments to enhance social good.

For resource mobilization, it is necessary to ensure convergence through the articulation of interests of different groups. Through the encouragement of community organizations and local enabling programs including technical assistance, human rights should be legitimized to safeguard interests of the poor.

Municipalities are best positioned to ensure community rights and to create framework for participation. It is clear that municipalities should have a dominant role in urban services, and the LSG Act, 1999 also supports this. Municipalities are also empowered to bring public sector, private sector and community groups together in the provision of services. Most of the urban services are now jointly managed following some sort of partnership.

Some examples of partnership are as follows:

• Community based programs and partnership in urban upgrading and environment improvement

- Infrastructure and service provision at the city level: Guided Land Development (GLD) projects have facilitated the provision of infrastructure. The beneficiaries are involved in the planning process and the government agencies provide infrastructure and services according to the plan.
- Land pooling projects have encouraged partnership building among landowners, private sector, national and local government, community organizations in the development of urban land.

As in many developing countries, besides economic opportunities, urbanization in Nepal has also resulted into the formation of more slums with less security of tenure, leading to increased disparities, inequalities and discrimination. Urbanization without ensuring human rights is not sustainable, and is also against the spirit of the Constitution of Nepal, 2015. fundamental rights and duties stated in the Constitution include, among others, right to live with dignity, to move and reside in any part of Nepal, to equal protection of law, to own and utilize property, to live in a healthy and clean environment, and to housing.

4.4 Enhancing urban safety and security

According to the UN-Habitat's Global Report on Human Settlements 2007, enhancing urban safety and security addresses three major threats: crime and violence; insecurity of tenure and forced evictions; and natural and human-made disasters.

The impact of natural and human made disasters on people and human settlements in Nepal is becoming more severe. Disasters are frequently caused by vulnerabilities created by human actions, such as uncontrolled or inadequately planned settlements. lack human of infrastructure, and the use of disaster-prone areas for housing. The impact of such disasters and emergencies is especially severe in Nepal where prevention, preparedness, mitigation and response, or adaptive capacities are not adequate. In response, the government and municipalities have been giving priority on making cities safer.

As stated in the Habitat II National Plan of Action, Nepal prepared National Urban Policy (NUP), 2007. The NUP has put forward the concept of sustainable urbanization through, among others, natural disaster management. In order to achieve one of its three objectives – healthy, secure and economically vibrant urban environment - the NUP has adopted a strategy to establish a system of development and implementation of 'disaster management plan' by the local bodies to minimize loss of lives and properties due to the probable natural disasters. The corresponding policies comprise of the following:

- a. Develop building construction system that is safe, environmentally suitable and accessible to the ordinary people.
- b. Promote research, development and application context of in the developing alternative building materials construction and technologies special bv giving emphasis to locally available traditional skill and knowledge
- c. Initiate timely reform of NBC, and enforce it in the government, private and public buildings

- d. Prohibit building construction in disaster prone or environmentally hazardous areas
- e. Encourage and provide directives to all local bodies to formulate 'action plan' for natural disaster risk mitigation and management that relates to probable disasters like fire, earthquake and flooding
- f. Mobilize community through the local bodies for natural disaster risk mitigation and management, and enhance public awareness for natural disaster management.

The Nepal NBC was first drafted in 1994 following the lessons learned from the 1988 M6.8 earthquake which killed more than 700 people in eastern Nepal. Approved by the government in 2003, the NBC is a legally binding document in all municipalities since 2005. Nonetheless, because of the lack of resources, only a handful of municipalities have implemented the NBC. However, considerations for safety against earthquake have received wide attention after the devastating earthquakes of April/May 2015. The number of municipalities implementing the NBC and building Bye-laws is increasing.

Following the April/May 2015 earthquakes, the government formulated the Fundamental Construction Bye-laws on Settlement Development, Urban Planning and Building Construction, 2015 to promote seismic risk-resilient urban development. Municipal building bye-laws are to be guided by this Fundamental Construction Bye-laws.

Likewise, based on a rigorous planning exercise, Kathmandu Valley Development Authority has prepared risk-sensitive land use plans (RSLUPs) for all Kathmandu Valley municipalities.

Besides natural disasters, there has been an increasing concern regarding crime rates,

traffic hazards, and air pollution. Efforts are being made in raising awareness on different aspects of safety including health, water and sanitation, and food security. For safety of women, the government has made it mandatory to reserve seats for women in public vehicles.

With urbanization, growth in informal settlements through encroachment of public lands has also risen. Security of tenant rights has also become a complex issue as housing in urban areas is increasingly becoming costly inaccessible for common people. The Constitution of Nepal, 2015 has recognized 'right to housing' (Article 37), which ensures that each citizen shall have the right to appropriate housing, and no citizen shall be evicted from the housing owned by him/her, or encroached on the housing, except in accordance with law.

4.5 Improving social inclusion and equity

Discriminations based on caste, ethnicity, gender, economic status or geography have long hampered social development in Nepal. Efforts to end all forms of discriminations peaked momentum particularly after the restoration of multiparty democracy in 1990 followed by the promulgation of the Constitution of Nepal, 1990. The Constitution of Nepal, 1990 described Nepal as a multi-ethnic, multi-lingual, and democratic state and declared all citizens equal. The subsequent national plan – the Eighth Plan (1992-1997) - set the trend of adopting poverty alleviation as the main objective, which has been followed by all succeeding national plans.

Social inclusion received strong attention in the plans and policies particularly after the political movement of 2006, as reflected in the Interim Constitution of Nepal, 2007

and the TYIP (2007-2009). The Interim Constitution of Nepal, 2007 had a separate article for women's fundamental rights, and was more inclusive toward Dalit, Adibasi Janajati, and Madhesi compared to the constitutions. previous The Interim Constitution, 2007 set forth the right to equality and rights against untouchability, racial discrimination, and exploitation. It referred to the proportional representation of all groups in the state structure.

The TYIP (2007-2009) set the vision of "Prosperous, Modern, and Just Nepal", and gave priority to social inclusion in all mechanisms, spheres and processes of development. The TYIP included special programs for disadvantaged groups including persons with disability (PWDs), women, *Dalit*, *Adibasi Janajati*, *Madhesi*, and Muslim community.

The Constitution of Nepal, 2015 includes, among fundamental rights, the right to equality which prohibits the state from discriminating citizens on any ground, and requires the state to make special provisions for protection, the empowerment or advancement of women who are lagging behind socially and culturally, marginalized ethnic and social groups, peasants, laborers, youths, children, senior citizens, sexual minorities, PWDs, pregnant, financially deprived citizens, and residents of backward regions.

There is a growing realization for the need to ensure social inclusion and equity in urban planning and local governance. Some key policy achievements include:

 The then Ministry of Local Development prepared Child-Friendly Local Governance National Strategy, 2011 and corresponding Operational Guidelines, 2011 to promote collaborative planning for children from the bottom up and to ensure participation of children in the planning processes.

- The MoUD prepared the GESI Operational Guidelines, 2013 for mainstreaming and institutionalizing GESI in its portfolios and operations in an integrated manner, covering the sectors of WASH, building construction, housing, and urban development.
- Inclusivity has been emphasized as one of the underlying and interconnected guiding principles of NUDS, 2015.

4.6 Challenges experienced and lessons learnt in these areas

Improving urban legislation

Planning laws in Nepal suffer from duplication of authority, lack of clarity, restrictive clauses, and lack of institutional focus on urban development. Existing regulatory system is control-oriented. In the name of health, equity, and welfare, both the private sector and the government make rules and regulations. This limits the access of people to services.

Enforcement of law is discretionary and erratic. Legal procedures are complex. Instead of simplifying, things are made complicated in the name of empowering the people. Nevertheless, broadness of power granted, and the authority to expand, elaborate or explain the contents of legal provisions can be used with good results. There is an urgent need to improve existing legal framework to avoid conflicts in duties, responsibilities and roles between or among different authorities.

Decentralization and strengthening of local authorities

Nepal's experience has shown that forces intentionally alienating people from power and resources in different periods have weakened the process of decentralization. During the Panchayat regime, there was a limit as the system itself was autocratic. After the change in 1990, there has been growing centralization on partisan lines. Although the LSG Act, 1999 empowered local bodies, local elections have not been held since 1997, and elected local bodies have not existed since 2002 after their dissolution.

If the local authority is not strong, the presence of higher-level agencies makes the local institution defunct by concentrating power at a higher level, and exploiting the local resources. On the other hand, a strong local authority can initiate changes in the local development process, and can mobilize support of higher-level agencies in facilitating communication between the central and the local system.

Decisions should be taken at the level closest to citizens. Only tasks, which cannot be carried out effectively at the local level, should be referred to higher levels. The potential cleavage between private interest and social interest could be reduced through the activities of civil societies. While the objective of mobilizing the private sector resources is a welcome step, a strong government action is imperative to guide their activities for the benefit of the poor.

Improving participation and human rights in urban development

It is necessary to decentralize deeper down to the level of people, and make the local political system derive its power from people rather than from the top. This requires good governance and easy access of people to resources and goods and services.

Access can be increased through capacity building and training. The involvement of ordinary people in the decision-making process is equally important to prevent channels of public service delivery at the local level from being controlled by patronclient network dominated by the local traditional elites.

When leaders represent people's interest, there is less chance of power being abused. What the poor will be given should not be based on charity or favor but their share should fall under the domain of human rights. Teaching the poor to use their rights is the correct strategy. Human rights can only be established through this approach. Local governance projects can institutionalize participatory process.

Enhancing urban safety and security

Urban safety and security not only implies mitigation of risks or threats from natural disasters such as earthquakes, floods and fire but also from adverse negative human actions such as crime, pollution and unhygienic foods. Although enhancing urban safety and security addresses crime and violence; insecurity of tenure and forced evictions; and natural disasters, the latter have gained relatively more attention.

Along with the growth of informal settlements, insecurity of tenure has emerged as a complex urban issue. Although forced eviction is unacceptable from the perspective of human rights, and is also against the spirit of the constitution, a long-lasting and sustainable housing solution for the urban poor should be sought. Employment opportunities for the poor and urban youth are vital to prevent urban crimes and violence. It is equally important to strengthen capacity of law-enforcing agencies such as police whose important role in maintaining law and order in cities has not received deserved attention.

Improving social inclusion and equity

The interest of the poor will not be reflected anywhere unless they themselves can make their voices loud enough. Even when the center for its own sake desires to provide needful goods and services to the poor in order to get rid of deprivation, the costs of providing and delivering these to the poor are huge. Even in relief works after massive devastation, the goods received for charity seldom reach the poor.

Most of the problems of the local system have originated from the problem of inequality. There is exclusion due to decreasing access of people to resources, services and institutions. The problem of inequality can only be overcome through widening political representation of the poor in decision-making.

4.7 Future challenges and issues to be addressed by a New Urban Agenda

Along with the implementation of the New Constitution, we are shaping a new urban governance structure. Governments at different levels will be committed to the principle of subsidiarity. Several municipalities and village councils as local governments have been proposed in the course of implementing the new constitution. Power will be devolved deeper down to the ward level.

Efforts will be made to create mixed, connected and cohesive communities through integrated and participatory planning. Urbanization will be projected as a cross-cutting issue, and related ministries will be pursued to prepare their sectoral plans for fulfilling SDG.

Local-national partnerships will be formed to create national system of cities and urban areas in line with the new Constitution to ensure a broader financing base for investments, and to facilitate spatial balance. The policy of divestment will be pursued for enhancing partnership with the private sector.

Improving urban legislation

The country is in the process of implementing the new constitution. The political transition could take a long time requiring several laws to be revised or newly drafted. The new constitution defines three distinctive, independent and interrelated spheres of government, namely central government, provincial government, and local government (village- and municipal government). Local governments will be more powerful than before. Improving urban legislation will require articulating and responsibilities governments, their relationships central and provincial governments, and relationship between local governments for urban and territorial planning.

Ensuring decentralization and strengthening local authorities

For a long period, the need for regional administration has been felt. Federal government system will fill in the gap. Given the power of the center to undermine decentralization, a federal system is likely to make governments at different levels more responsible in the deepening of decentralization. Several cities will be assigned the role of federal capital.

In the process of the ongoing transformation of the Nepali society, the New Urban Agenda includes the following:

- The share of power at the action level will not be reduced. Activities will be transferred as appropriate to either the lower levels or the private sector.
- The sharing of power and responsibility among different levels of government is crucial. Some of the works now done at the local or national level will be directed to the provincial level.

- The local government will have autonomy when it truly represents the people and controls the fiscal resources.
- Improved urban tax system will be supported by effective delivery of urban services.
- The New Urban Agenda will provide an urban focus on sector issues. For example, industrial policy will be tied up with urban policy.
- The roles of the governments at different levels as an enabler, facilitator and demonstrator of good practices will be enhanced to build competence in the private sector including the informal sector.

Improving participation and human rights in urban development

The government faces ever increasing challenge of inequality and exclusion in urban services. There is a strong need to converge policies on inclusion and human rights with access to housing and urban services. The New Urban Agenda will focus on formation of partnership among authorities, leading to integrated and collaborative action on sustainable and inclusive urban development.

Key players of governance are the public sector, the private sector, and the community sector. Innovative forms of PPP with community involvement will be used as a means of mobilizing resources and financing urban projects. PPP projects and programs should be formulated and implemented following the policies related to decentralization and divestment.

Enhancing urban safety and security

People should be made aware that, just like for any other urban services, they are paying for safety and security related services. They should assert their rights as buyers (consumers), and performance indicators for the services need to be developed in an objective way to ensure that such services are actually being provided. The New Urban Agenda is aimed at creating resilient communities at different levels through which it will be possible to enhance safety and security.

Improving social inclusion and equity

The New Urban Agenda will align with Sustainable Development Goals (SDG). The targets related to SDG 11 ("Make cities and human settlements inclusive, safe, resilient and sustainable") include, among others:

- Target 11.1: By 2030, ensure access for all to adequate, safe and affordable housing and basic services and upgrade slums.
- Target 11.3: By 2030, enhance inclusive and sustainable urbanization and capacity for

- participatory, integrated and sustainable human settlement planning and management in all countries.
- Target 11.7: By 2030, provide universal access to safe, inclusive and accessible, green and public spaces, in particular for women and children, older persons and persons with disabilities.

Moreover, there is a challenge for sustaining heritage neighborhoods. The intrinsic link between inclusiveness and sustainable development as evidenced by the heritage neighborhood of Nepalese cities should be established in the future urban development. Urban design and should management be based on inclusiveness directed towards sustainability as shown in Table 2.

Table 2: Some aspects of urban management in the context of inclusiveness and sustainability

Urban management	Inclusiveness	Sustainability
Public spaces and cultural assets	Universal access meeting cultural, social and physical needs of all	Productive utilization and sustainable use with cost recovery
Mobility	Availability of convenient and affordable public transport at close proximity	Promotion of non-motorized transport within the neighborhood
Provision of urban services	Universal access meeting the needs of all	Community involvement with sense of belonging
Urban environment	Sense of collective belonging for enhancing the social good	Sustainable use of resources and consumption practices
Economy and economic base	Self-reliance for resilient local economy	Sustainable linkages with outside economies
Community mobilization	Civic engagement with participation and partnership in the provision of services	Integration of communities for cosmopolitan development
Governance	Social cohesiveness and democracy with equitable access for all to resources and decision-making processes	Intergenerational equity with respect to sustainable use of natural and cultural resources

Source: Joshi (2016).

5. URBAN ECONOMY

5.1 Improving municipal/local finance

Improving municipal finance in Nepal basically means managing municipal revenue and expenditures, which in turn means increasing revenue from all revenue titles given to municipalities as per the LSG Act, 1999, as well as to identify and explore other possible sources and to judiciously spend the revenue thus collected on different headings. The Local Bodies Financial Administration Regulation allows municipalities to spend between 25-40% of the internal revenue as overheads.

The municipal internal revenue or own source revenue (OSR) basically comprises of tax and non-tax revenue. Similarly, under the expenditure heading, there are broadly two types of expenditures: administrative expenditures and development expenditures (or capital investments).

The revenue base of the municipalities is very weak. Out of the total income of all erstwhile 58 municipalities, amounting to Rs. 2.25 billion in FY 2011/12, taxes and service charges together made up around 83%. The largest share of revenue was provided by service charge (around 41% of income) the total levied by municipalities to provide different kinds of services. The second major source of local income was property tax which contributed around 18% to the total municipal income.

Due to low revenue base, the capacity of municipalities for development activities is limited. Municipal expenses are highly dependent on central government grants. In 2011/12, nearly 70% of the total municipal revenue was accrued from grants (5.3 billion

out of 7.6 billion) and the share of local revenue was mere 30% (MoUD, 2015).

In FY 2011/12, a significant share of municipal expenditure amounting to Rs. 4.8 billion was incurred as capital investment (about 72% of the total expenditure) and current expenditure was only 28% of the total expenditure.

Improvement and management of local finance in Nepal as mentioned earlier means improvement in both revenue as well as expenditure side. Improvement in the revenue side calls for exploitation of internal potential revenue sources which are not yet fully tapped. Studies have shown the potentiality of integrated property tax (IPT) to generate revenue to municipalities. However, even 30% of the IPT potentiality has not been tapped so far.

The Government of Nepal is encouraging and promoting local property tax since 1999, particularly IPT to generate municipal revenue. But there are certain problems associated with the implementation of IPT at present. These include lack of political commitment, legal provision, and tax culture resulting into high resistance from the public; lack of trained human resources in IPT; and poor database.

According to the NUDS, 2015, Rs. 372 billion is estimated to be required to fulfill the existing infrastructure deficit in the erstwhile municipalities. infrastructure investment includes cost for new roads, construction and upgrading of existing roads, piped water supply connection. construction of toilets. electricity connection, solid waste collection and management, and storm water drainage and sewerage connection. In addition to this, the cost for the infrastructure

development for 133 newly added municipalities is estimated to be Rs. 881 billion. How to meet this huge investment needs for the infrastructure development is a major concern and challenge.

There are possibilities of mobilizing resources from various sources such as adoption of PPP model of financing, mobilization of the private sector, debt financing, use of betterment tax, and transfer of ownership of public land to municipalities, among others.

5.2 Strengthening and improving access to housing finance

The availability of cheap and affordable housing finance can go a long way towards making housing accessible to all, particularly the poor and low-income families who are in great need of housing. However, housing is becoming more and more unaffordable to the poor and low-income families due to excessively high prices of land in urban areas and building materials.

Even the rental housing is not affordable for many though it is available in almost all the major cities. The main problem of urban poor in major cities of Nepal is the non-availability of 'rental rooms' as the house-owners construct only complete houses and flats for rental purposes, which are expensive and beyond the means of the majority of the urban poor; their need is just a room or two at the most (Shrestha, 2011).

According to the National Census 2011, the percentage of household living in the rental housing in urban areas is 40.2 (Kathmandu district: 58.7%). In 2003/04, the proportion of households living in rental housing in Kathmandu Valley was about 33%.

In 1990, the Government of Nepal established a specialized housing finance institution, Nepal Housing Development Finance Company (NHDFC), to make

housing finance available to low-income families at an affordable rate. In addition to this, banks and financial institutions also provide housing finance in Nepal.

According to the recent figure of Nepal Rastra Bank, the central bank of Nepal, there has been Rs. 88 billion worth of investment in housing and real estate. Of this, the share of commercial banks is Rs. 65 billion, that of development banks Rs. 12 billion, and that of finance companies is Rs. 10 billion. The contribution of housing and real estate sector to the gross domestic product of Nepal is 8%.

The Employee Provident Fund (EPF) has invested Rs. 700 million in building and housing sector, which is hardly one percent of the total loan and investment of the EPF. All these figures clearly suggest that there is no shortage of resources or funds in this sector; there are still great possibilities of mobilizing additional resources to meet the housing finance needs of the poor and low-income families.

However, the existing housing finance being made available by the banks and financial institutions is not affordable due to high rate of interest. Banks and financial institutions require a house or land as collateral, which has also limited the access of the poor. Neither the housing finance on group collateral nor any subsidized loan for the poor is available (Shrestha, 2011).

The TYIP had stated to make subsidized housing loan available to the deprived families through finance companies. Similarly, the TYP had also targeted to provide subsidized housing loan to 100 low-income families through finance companies.

Mention should be made here about the *Janata Awas Karyakram* (People Housing Program) being implemented by DUDBC (see *Case Study 1*). The Program has so far

constructed more than 6,000 low- income houses in 30 districts of Nepal.

The present challenge is to make easy and affordable housing finance available to the poor and low-income families who are in great need of such support.

5.3 Supporting local economic development

The development of local economy brings many positive changes or results in the national economy as it increases employment opportunities that absorb the increasing labor force, increase the revenue base of the municipalities (as there will be increase in the number of tax payers with ability to pay the taxes), and widen the market for different products with increasing income.

There will be improvement in the infrastructure facilities and services, and the local bodies' capacity will be enhanced with the increase in the revenue, which ultimately will help to improve the overall quality of life of citizens. In addition, it will also reduce poverty in urban areas.

Different local economies have different potentialities for growth based on their comparative and competitive advantages for certain products. This should be considered in deciding priority for investment needs.

NPC & ADB (2007) has identified eight urban economic regions (UERs) from west to east, encompassing three ecological regions (Figure 2). Based on Revealed Comparative Advantage Analysis, the study has pointed out comparative advantages of Nepal in the international market (mainly India) in the production of certain agriculture products like niger seeds, sunflower seeds, large cardamom, cut flower, herbs, ginger, tea etc. and in manufacturing items such as leather and

leather products, jute and jute products, textile yarns, and Pashmina muffler and shawls.

In addition, the study has emphasized on the need for encouraging the production of goods in which a particular UER has comparative benefits over the others. For instance, high value crops (horticulture and floriculture) and low impact industries are suggested for Kathmandu Valley. Similarly, Pokhara Valley has comparative advantages in tourism, handicrafts and small and medium enterprises, high value crops like fruits, and off-season vegetables.

Based on NPC & ADB (2007), ADB (2010) appropriately states that the development approach in Nepal should be based on 'region based development approach' in order to achieve balanced growth both in urban and rural areas encompassing three ecological regions – Mountains, Hills and Tarai.

Highlighting the role of urban areas, ADB (2010) further states that they should harness economic potentials and facilitate growth in UERs, creating stronger rural-urban links.

The NUDS (draft), 2015 has also pointed out the relative advantages of the urban areas/regions manufacturing. in Accordingly, the relative advantage of Kathmandu Valley includes communication and publishing. Similarly, Biratnagar-Dharan Corridor has relative advantage in electric machinery and textiles; Birgunj Corridor in tanning and leather products, basic metal and chemical products; and Nepalguni Corridor in chemical and chemical products, fabricated products. Pokhara has relative advantage in wood products, furniture, jewelry, sports goods, machinery, and equipment.

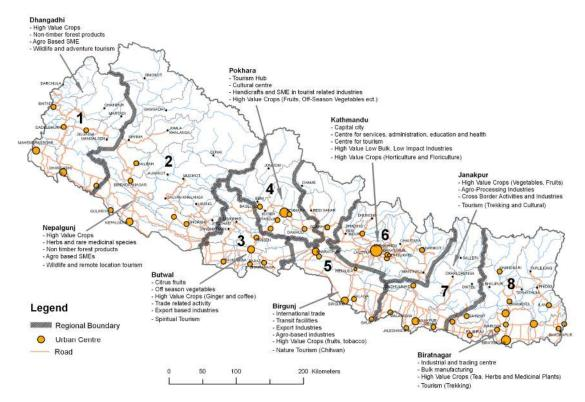


Figure 2: Comparative advantages of economic regions

Source: NPC & ADB (2007)

5.4 Creating decent jobs and livelihoods

Survival in the cities is a major issue and concern for the new rural migrants as they lack urban skills and education. Their top most priority is to get any job for their immediate livelihood, and the question of decent job tends to be the second-order priority. The new migrants from the rural areas get employment mostly in the informal sector where there is less demand for skills and education, and therefore even unskilled workers can get jobs.

In Nepal, 90% of the labor force is engaged in the informal sector, and only 10% in the organized or formal sector. The formal sector is registered and is protected through different legal provisions. Although cities offer various employment opportunities to different levels of people with different

types of skills and educational background, job opportunities are extremely limited. As a result, there is intense competition for the available limited opportunities in the job market. At present the unemployment rate in urban areas is 5%; in Kathmandu Valley, the rate is 8%.

employment The increase in the opportunities is possible when there is investment in various sectors of the economy. Such investment comes when there is conducive environment in terms of political, social, and economic stability. Livelihood becomes secured with stable income source and easier with the availability of minimum basic services such as water supply, electricity, sanitation facilities etc. Urban areas are relatively better off with regard to such services and facilities compared to rural areas in Nepal.

5.5 Integrating urban economy into national development policy

Cities and urban areas are the engine of growth. The contribution of the urban areas to GDP is significant, accounting for two-thirds. There has been gradual structural transformation of the urban economy from primary sector to secondary and tertiary sectors. Trade, commerce and service sectors, including finance and banking sector, are rapidly growing relative to the manufacturing sector in the major urban areas.

At the macro level as well, the contribution of agriculture sector to GDP is declining. The share of the population engaged in the agriculture sector is decreasing over decades. On the contrary, the proportion of the EAP involved in the secondary and tertiary sectors over the same period has shown to be increasing.

As aforementioned, informal sector in urban areas plays crucial role in the urban economy, and provides opportunities for a large segment of rural unskilled migrants, at least in their initial phase of arrival to cities. The Government of Nepal aims to support the informal sector by addressing issues and problems such as lack of affordable credit to expand business enterprises; marketing problems for the products; fair wages; and housing by incorporating and integrating such issues in national development policies including industrial policy, shelter policy, and monetary policy. This sort of support will enable informal sector to formalize their business enterprises, which is expected to increase their abilities and willingness to pay some taxes to the local bodies due to increase in their level of income. This will ultimately increase the revenue base of the municipalities in the long run.

5.6 Challenges experienced and lessons learnt

Improving municipal/local finance

Municipalities alone are unlikely to meet the increasing demand for the construction of the additional infrastructure facilities and services, due to their limited investment capacities resulting from their low level of revenue. Management and improvement of local finance, among other things, calls for devising appropriate strategy and policy for increasing revenue of the municipalities from the potential revenue sources and to maintain the current expenditures within the prescribed limit.

The main challenges are seen in the areas of increasing OSR and reducing dependency on central grants, rationalizing the interfiscal transfer governmental and sharing revenue with the central for increased municipal government financing. The success of IPT in many municipalities has shown the way forward in improving municipal OSR. However, the weak institutional capacity and limited knowledge project design in management prevailing in the majority of the local governments has hindered the effective design and implementation of projects aimed at improving the internal revenue for infrastructure development.

Strengthening and improving access to housing finance

Housing finance through formal sector like banks and financial institutions is expensive due to high interest rate which poses challenge in making housing accessible and affordable to low-income families. Credit institutions like NHDFC and EPF have not been able to provide subsidized housing finance to meet the growing demands.

Uncontrolled land price due to speculation, imperfect land market, and lack of

comprehensive land use plan to identify housing areas have contributed to increase the cost of housing.

The present system of housing finance does not adequately address the increasing housing problem of low-income families. Thus, how to make available simple and affordable housing finance is a major concern and challenge faced by almost all the major cities in Nepal. Similarly, inadequate research and development in the area of affordable housing materials and technology is also a matter of concern.

Supporting local economic development

Although emphasis was given for the development of medium and small enterprise development in Nepal since the Tenth Plan (2002-2007), there has been no dedicated policy towards local economic development (LED) through harnessing comparative and competitive benefits for development, which stands as a challenge.

Municipalities in Nepal possess different potentials for growth and harnessing these could bring many positive changes in the lives of their citizens.

Creating decent jobs and livelihoods

The formal sector has been providing only limited job opportunities while the informal economy is catering to the needs to a large extent in urban areas at present. Provision of decent jobs for better livelihood in urban areas is desired by all, particularly by the poor and low-income families. In urban areas, informal sector is providing employment opportunities and income despite any support from the government.

Public sector's initiative towards creating decent jobs and livelihoods through targeted programs like Youth and Small Entrepreneur Self Employment Fund, has met with mixed success as it is often labeled as distributive and not used in targeted areas. Creating decent jobs through investment in LED has remained a challenge due to the lack of policy support and inadequate financial resource.

The role of informal economy needs to be recognized, and it must be integrated into national development policies and gradually formalized with necessary support. Due to the 2015 Earthquake, the Economic Survey 2015/2016 estimates that poverty will increase between 2.5% to 3.5% nationally. Due to earthquake and the recent blockade at the Indo-Nepal border, the employment growth rate is expected to remain below 2.9%.

Integrating urban economy into national development policy

Urban sector in Nepal contributes significantly to national GDP annually. The urban economy has undergone transformation from a primary sector economy to a more secondary/tertiary sector economy during the recent decades. Despite such development and contribution of the urban sector, both poverty level and unemployment are rising in urban areas.

The urban poor are the ones who are hard hit by high cost of living including housing. The growth and development in urban areas has failed to benefit rural areas; thus there exists disparity in the development between the rural and urban areas as well as among development regions in the country.

5.7 Future challenges and issues to be addressed by a New Urban Agenda

Improving municipal/local finance

Inadequate investment in infrastructure development against rising need for investment due to low revenue base of most of the municipalities will continue to be a

major challenge. The addition of 159 municipalities to the existing 58 has put pressure on the distribution of central grant, a major source in the composition of municipal overall OSR. This will further limit their overall resource mobilization capacity. The weak institutional capacity of municipalities to mobilize potential revenue sources remains as a major challenge in overcoming deficiency in municipal finance.

The New Urban Agenda aims at finding out innovative ways to increase municipal OSR based on equitable tax- and non-tax revenues, and mobilizing potential revenue sources for increased urban financing. For effective and efficient municipal finance management, technical and managerial capacity building will be another important agenda for local government. With federal states coming into existence accompanied by three tiers of governments (namely central, provincial and local), managing and sharing of the municipal resource and expenditure between tiers of governments will be another prime agenda to deal with in the future.

Strengthening and improving access to housing finance

The prevailing access to housing finance in urban areas of Nepal is largely based on financing from formal and non-formal financial sectors both housing for developers and housing dwellers. Housing finance through formal sector has remained poor and expensive. Public sector's investment in housing development is limited to the development of city's trunk infrastructure. The initiatives to provide affordable housing to the low-income families, especially the urban poor, have met with limited success.

The New Urban Agenda seeks to strengthen and improve access to housing finance through formal sector by recognizing housing as a priority sector to promote private sector's investment in housing development. It includes policy formation for the promotion of cooperative credit mechanism and for improving access to capital market for financing housing development.

The Agenda further aims at enabling the land market by providing policy support to discourage land speculation, establish land information system, and prepare and update the comprehensive land use plan. The Agenda includes creative ways to make use of capital market for increasing housing finance for private sector developers. The New Urban Agenda aims at scaling up the ongoing People's Housing Program, and at encouraging the NGO/CBOs to increase their participation in housing development for the poor and marginalized groups.

Supporting local economic development

Although there have been direct or indirect investments in LED in municipal areas in Nepal, clear and dedicated LED policy has yet to be formed to develop urban economic model built on local resources and competitive advantages. The lack of recognition of informal economy in creating employment opportunities, especially for the poor, will remain a challenge in harnessing diverse creative potentials of cities.

The New Urban Agenda, therefore, seeks to formulate a clear LED policy, focusing on competitive advantages. It also provides policy support for local investment climate and innovation; identify programs based on local resources, and construction of sustainable infrastructure to improve connectivity and to strengthen urban-rural and territorial linkages.

Creating decent jobs and livelihoods

Article 18 of the Constitution of Nepal, 2015 establishes the rights to employment

for every citizen including persons with disability. Citizens will have social security. Every citizen's right to food security will be honored. Although Nepal has initiated various programs targeted to create decent jobs and livelihoods, urban growth and development has not been able to integrate the rural areas resulting in increased disparity. The flight of EAP for foreign employment due to the lack of employment opportunity both in productive and service sectors at home will continue to be the biggest challenge in the future.

To create decent jobs and livelihoods, the New Urban Agenda, therefore, aims at creating employment opportunity through LED committed to an urban economic model built on local resources and competitive advantages. It will foster the enabling and fair business environment and will support innovations and entrepreneurship by harnessing the capacity of both the formal and informal economies.

The New Urban Agenda recognizes the diversity within the youth groups, their potential capacity to enter into local business, and employment climate to promote small, medium, and micro enterprises, and social enterprises.

Integrating urban economy into national development policy

There has been a limited integration of local economy into national development policies in Nepal. This has posed challenges to integrate the opportunity provided by local economic potentials into the national economy. The New Urban Agenda thus seeks to focus on urban economies and integrate these into national development policy.

6. HOUSING AND BASIC SERVICES

6.1 Upgrading and preventing slums

Urban slums are characterized by the lack of access to improved water, improved sanitation facilities, sufficient living area, structural quality and durability of dwellings and security of tenure. Most of the urban areas are rapidly turning into slums due to shortcomings in the provision infrastructure and services. This makes upgrading an important strategy for housing delivery (Joshi, 2013). People who are living in the informal settlements along the river bank and unsettled sloped land are most vulnerable to natural calamities. It is estimated that around 10% of the urban population live in informal settlements. Some cities like Dharan have more than 10% population living in informal settlements (MoUD, 2015).

The Constitution of Nepal, 2015, guarantees the right of citizen to education, health, housing, employment and food security for all, and clearly states that it shall be the responsibility of the state to guarantee the provision of social and economic security including the land for socially and economically backward groups.

The Government of Nepal initiated the Janata Awas Karyakram (People's Housing Program) in FY 2009/10 (see *Case Study 1*). DUDBC also initiated to construct multistoried housing as a part of resettlement program for the people living in informal settlements. The program aims to provide planned housing by relocating families living along the river bank as an effort towards the improvement of the unplanned settlements. It is planned to make payments on installment basis to recover actual construction cost, delivering the message

that the government will not provide housing free of cost (DUDBC, 2014).

The program of developing the concept of land bank has also been proposed targeting the landless farmers and bonded free labor (kamaiya). The construction of intensive settlement with communal facilities and services as an alternative for housing has been proposed. As per Bonded Labor Rehabilitation Implementation Committee of Bonded Labor Rehabilitation Problems Solving Commission under the Ministry of Land Reform and Management (MoLRM), there are 27,570 bonded families. Of them, until now, 23,857 families have been rehabilitated and still 3,713 families remain to be rehabilitated. The government has been rehabilitating them by purchasing land at Rs.150,000 each, and also providing cost for the construction of the house and timber besides implementing different skilloriented and income generating programs.

Two informal settlements federations, Nepal Basobas Basti Samrakchan Samaj and Nepal Mahila Ekta Samaj (women federation) have been registered in Nepal under the initiation of Lumanti, an NGO, which stresses on the need of community contribution to housing improvements through savings. The national federation is now active in 30 districts across Nepal, including two districts in Kathmandu Valley and has over 15,000 members. The federation of the homeless continues to focus on security of tenure issues, while the women's federation concentrates on saving and credits, infrastructure and women rights issues (UNHABITAT Nepal, 2010).

A resettlement project Sambriddha Awas was initiated by Lumanti with the support of Kathmandu Municipal Corporation in

Kirtipur in 2004, with the objective of relocating informal settlers along the Bishnumati corridor in 2004 who were displaced due to the construction of Bishnumati Link Road. Lumanti has been collaborating with Asian Coalition for Housing Rights and other organizations to support housing initiatives in slum and informal settlements in Bharatpur, Biratnagar, Birgunj, Ratnanagar Kohalpur, and also through the Community Led Infrastructure Finance Facility (CLIFF) program in different districts including Pokhara (see Case Study 2).

Habitat for Humanity International has largely focused on housing assistance in rural areas; in 2009 they embarked on a 5,000-unit urban slum upgrading project in Kavre district in partnership with local saving cooperatives (UNHABITAT Nepal, 2010).

6.2 Improving access to adequate housing

The National Shelter Policy, 1996 was revised in 2012 to address the new challenges of slums, rental housing and housing for internally displaced and economically weaker section. The National Shelter Policy, 2012 has projected that around 1,364,000 housing units will be required in urban areas by 2023 with around 900,000 new constructions. In this context, it is necessary to address the housing demand of deprived groups, marginalized communities, landless families, single women, senior citizens, persons with disability, and orphans. The Constitution of Nepal 2015 stipulates the right to safe and affordable housing under the notion of shelter for all.

According to the Nepal Living Standard Survey (2003/2004), about 91.6% of the population were living in their own houses and those renting houses were 5.4%. These

figures were 92.8% and 2.2% respectively in 1995/96. People living in the rented houses have been increasing. The NLSS (2010/2011)revealed the housing occupancy status. Accordingly, 90% of the total households in Nepal had their own houses and in urban areas only 69% of the households resided in their own houses. According to the National Shelter Plan 2013/14, out of 1.05 million households in urban areas, only 56.8% had own houses and 40.2% of housing units were rented (MoUD, 2015).

The Ninth Plan (1997-2002) aimed at investing in municipal infrastructure through the Town Development Fund (TDF); IAPs were prepared for several municipalities. With the promulgation of LSG Act in 1999, municipalities were given responsibilities of their development guided by the decentralization policy. The Ninth Plan also continued to mobilize fund for housing through the Nepal Housing Development Finance Company, and expected to develop 6,000 housing plots by means of land pooling programs. To aid housing production, Rural Housing Company was restructured into National Housing Company in 2012. Several Town Development Committees are also involved in producing serviced plots.

The government initiatives in housing have only been through the land development programs like site and services, Guided Land Development and land pooling. In the last fifteen years, the private sector played an important role in providing housing units in Kathmandu Valley where around 62 housing projects (group housing and apartments), and 6,113 housing units are being constructed.

Guided by the Apartment Ownership Act, 1997, private developers have been catering to the housing demand to some extent by building multi-storied buildings and group housing in the highly populated cities like Kathmandu, Pokhara, and Birgunj. These housing projects have been implemented under the monitoring of DUDBC to regulate planned housing in an organized way.

However, the demand for low-income housing has not been addressed by such initiatives. Almost 90% of the houses are still owner-built in Nepal. The government is now working on the policies related to the rental and co-operative housing to meet the growing housing demand of the middle and the low-income people.

The Government of Nepal has endorsed, ratified and adopted numerous international declarations and covenants regarding right to housing including the International Covenant on Economic, Social and Cultural Rights, the Habitat Agenda, the MDGs, and the SDGs. The new Constitution of Nepal, 2015 has adopted and included *right to housing* under the Fundamental Rights and Duties. According to the constitutional provision, every citizen shall have the right to housing; and no citizen shall be evicted or her house encroached, except in accordance with the law.

6.3 Ensuring sustainable access to safe drinking water

Water and sanitation facilities have been recognized as fundamental rights of the people in the Constitution of Nepal, 2015. Access to safe drinking water especially in urban areas of Nepal is poor with a clear disparity among different ecological regions of the country. In urban Tarai, 81% of households have access to piped water supply whereas only 32.9% of the households have access to piped water supply in urban Hills.

According to the Water, Sanitation and Hygiene Status Report 2011, basic water supply coverage is 80% at the national level; 94% in urban areas and 72% in rural areas. In Kathmandu Valley 72% of households have access to the piped water, and 10.1% have access to other sources.



Community water tap in Tokha, Kathmandu (Photo: Sangeeta Singh)

In Kathmandu, the water demand is 350 million liters per day (MLD) but Kathmandu Upatyaka Khanepani Limited (KUKL) is supplying only 90 MLD in dry season and 150 MLD in the wet season. People have to rely on private vendors, deep boring and well as alternative sources, which together accounts to 50 MLD of supply (MoUD, 2015). Per capita water requirement according to WHO standards is 112 to 150 liters per capita per day (lpcd). (MoUD, 2015). But average water consumption is estimated at 35 lpcd from various sources including piped water.

Water supply in Nepal is generally characterized by unreliable and inconsistent quality and contamination either at source, outlet or transmission level. The quality and quantity of drinking water is insufficient in urban areas (MoUD, 2015). For example, sample survey of source, reservoirs and taps in 28 municipalities revealed E-coli bacteria in 80% of the samples. Of the 174 water sources, 68.9% were found to have microbial risks. In Kathmandu, 33% of

deep tube wells and 44% of shallow tube wells were contaminated with coliform.

Nepal has already met the MDG target set in WASH sector as the result of the joint collaborative efforts of all the actors. The government is now striving towards achieving the National Target of basic water supply and sanitation facilities for all by 2017. It is also engaged in finalizing a 15-year Development Plan of Nepal WASH Sector aligning it with the SDGs. Investments in urban water supply and sanitation are primarily guided by its Twenty-Year Vision (1997-2017),which seeks universal coverage by 2017, and the National Water Plan (2002-2017).

The National Policy on Rural Drinking Water Supply and Sanitation, 2004 provides guidance on service provision in rural areas community-led using participatory approach. The National Drinking Water Quality Standards, 2006 provides details of the water quality standards to be applied to all new urban systems, and complements the Environment Protection Act, 1997 which requires Environmental Impact Assessments of all new projects, and pollution control for all water resources. The Nepal Water Supply Corporation Act, 2007 (2nd amendment), Water Supply Management Board Act, 2006, and Water Supply Tariff Fixation Commission Act, 2006 facilitate improved management of Kathmandu Valley's water and sanitation services. These establish the legal basis for private sector management of schemes, and independent fee setting and regulation. These are applicable to all urban schemes.

The goal of the National Urban Water Supply and Sanitation Policy is to ensure socio-economic development, improved health status and quality of life of urban population. The National Urban Water Supply and Sanitation Sector Policy, 2014 targets the poor and marginalized, through the provision of sustainable water supply and sanitation services and protection of the environment. The right to water for drinking takes precedence over rights for all other uses as stipulated in the Water Resources Act.

At the implementation level, the following initiatives have been significant: Small Towns Water Supply and Sanitation Sector Project; Kathmandu Valley Water Supply Sector Development Program; the UEIP; and several schemes managed by the Nepal Water Supply Corporation (NWSC). In line with the 15-Year Development Plan (first prepared in 2009 and updated in 2015) for Small Towns Water Supply and Sanitation, the Asian Development Bank (ADB) has been supporting the Government of Nepal in enhancing water and sanitation services in small towns since 2001. While the first round of Small Towns Water Supply and Sanitation Sector **Projects** implemented in 29 towns, a total of 21 small towns are being supported through the second round of projects. Drawing experience from these projects, the Third Small Towns Water and Sanitation Sector Project is being implemented in 26 towns.

The institutional arrangement of water supply in urban areas is being restructured. The functions of NWSC have been gradually shared by independent water supply management boards in some specific municipalities or in a cluster of municipalities. For example, KUKL is entrusted for operation and maintenance of system under lease contract for 30 years by Kathmandu Valley Water Supply Board which has taken over the ownership from NWSC a few years ago.

The Government of Nepal has instituted the Ministry of Water Supply and Sanitation (MoWSS) on 24 December, 2015. The MoWSS has a mandate to draft new policies and legislations as well as revisions of existing sector policies and legislations in line with the new Constitution of Nepal.

6.4 Ensuring sustainable access to basic sanitation and drainage

Access to safe drinking water supply and sanitation services is fundamental to improving public health. According to the NLSS, 2011, sanitation coverage in terms of households was 56.1% in urban areas and 8.5% in rural areas. In urban areas, 88.2% of the households had toilets compared to 47.4% in rural areas. In Kathmandu Valley, 98.1% of the households had access to sanitation, and 99.3% had toilet. In urban hills, sanitation coverage was 41.6% and 81.2% had toilet. In urban Tarai, sanitation coverage was only 33.2%, whereas 79.3% of households had toilets. Access to sanitary system for the poorest quintile was a mere 6.6% and only 22.8% had toilets in their houses.

Drainage is a major problem in low-lying Tarai towns, particularly in Nepalgunj, Sidharthanagar, Janakpur, Biratnagar, and Birgunj. In general, there is no segregation between domestic and industrial wastes; both types of wastes are directly connected to storm water drains (MoUD, 2015).

Until the early 1990s, the sector development policy was guided by periodic plans backed by annual budget and programs. The first policy document was Nepal National Sanitation Policy and Guidelines for Planning and Implementation of Sanitation Program, 1994. The sanitation policy was considered necessary to promote sanitation which was given low priority compared to water supply in rural communities.

Following the Sanitation Policy, the National Water Supply Sector Policy was published in 1998, which mainly focused on rural water supplies. A new Rural Water

Supply and Sanitation National Policy replaced the 1998 policy in 2004, which also included strategies for the implementation of the policies.

In the absence of a specific policy on urban water supply and sanitation, Kathmandu Valley Water Supply and Sanitation Sector Policy and Kathmandu Valley Water Supply and Sanitation Sector Strategy were approved by the Government of Nepal in 2000 to facilitate implementation of Melamchi Water Supply Project under ADB assistance. It was only in 2009 that the Urban Water Supply and Sanitation Policy was approved by the Government of Nepal.

The TYIP (2007-2010) provided guidance on urban sector priorities highlighting, in particular, the need to address the effects of rapid urbanization on service levels, water quality and scheme maintenance. It proposed full integration of sewerage, onsite sanitation and solid waste management in all urban schemes and specifically endorses recovering costs from consumers.

According to the LSG Act, 1999, local bodies are responsible for providing water and sanitation facilities. However, due to lack of awareness, human resources and, most importantly, due to lack of planning skills, the hygiene and sanitation sector has been overshadowed by physical infrastructure.

In 2003, Nepal Water for Health and Water Aid introduced Community-Led Total Sanitation in Nepal, which is an approach aimed at facilitating rural communities to: a) conduct their own appraisal of sanitation problems; b) derive their own conclusions; and c) promote community-wide action with the ultimate aim of achieving Open Defecation Free (ODF) communities. The adoption of such difficult targets indicates a strong commitment by the Government of Nepal to transform the lives and well-being

of the people. Sanitation coverage has risen from 6% in 1990 to 62% in 2012. The DDCs, VDCs, and municipalities have recognized the promotional actions on sanitation to achieve ODF situation through their annual planning.

In the recent years, the Water Supply and Sanitation Division/Sub-Division Offices have been playing the catalytic role for backstopping ODF initiative in coordination with District Water Supply and Sanitation Coordination Committee and NGOs/ CBOs have been active in promoting sanitation. Out of over 20,000 NGOs registered, about 200 are active in water and sanitation sector in Nepal. They are good in community mobilization and awareness raising (Steering Committee for National Sanitation Action, 2011).

Some of the key policies and strategies related to hygiene and sanitation in the country are National Sanitation Policy, 1994; Water Supply Sector Policy, 1998; Rural Water Supply and Sanitation National Policies, Strategies and the Sectoral Strategic Action Plan, 2004; Nepal Water Plan, 2005; and the Urban Water Supply and Sanitation Policy, 2009. Government investments in water supply and sanitation are primarily guided by Water Plan (2002-2017), which has sought universal coverage of basic level of water supply and sanitation by 2017. The Plan has also sought to improve the basic level of water supply of 27% of the population to medium to high level by 2017, and of 50% by 2027.

6.5 Improving access to clean domestic energy

In urban areas of Nepal, the consumption rate of energy is increasing rapidly. Urban areas consume the major portion of the total energy use in residential sector in Nepal. Per capita electricity consumption in Nepal in 2010 was 90 kilo-watt hours

(kWh), compared to 566 kWh in India and 719 kWh in Asia. Kathmandu Valley alone consumed 29.3% (over 200 MW) of the total electricity distributed by Nepal Electricity Authority.

Out of the total national energy consumption, 90% is consumed in residential sector. Total energy consumption was 10,155 tons of oil equivalent in 2010/11 – an increase by 2.8% from 9,876 tons in 2009/10. Of the total imported fuel, residential sector consumed 16.6%.

Hydro-power utilization is currently less than 1% of the power potential (MoUD, 2015). The use of liquefied petroleum gas for cooking in urban areas has been increasing rapidly.

Nepal is endowed with good renewable energy potential. The major sources of renewable energy are hydro-power, solar energy, various forms of biomass energy, biogas and wind energy. Despite huge renewable energy potential, still around 85% of the total final energy consumption in Nepal is met by traditional biomass, and only 56% of the households in Nepal have access to electricity.



Solar energy for cooling in Ranipauwa, Mustang (Photo: Sangeeta Singh)

The Government of Nepal has been promoting renewable energy technologies for the last two decades with the support from development partners and private sector. The initiative taken has been fruitful. There are significant achievements in the development of renewable energy in the country.

The Renewable Energy Subsidy Policy, 2013 was formulated with the goals of accelerating renewable energy service delivery with better quality, comprising various technologies, to households, communities and micro, small and medium sized enterprises in rural areas, to benefit men and women from all social groups, leading to more equitable economic growth, besides developing renewable energy industry and attracting private investment in large capacity renewable energy projects in the country. Subsidy provision is envisaged for mini and micro hydro-power and improved water mill including subsidies for rehabilitation of damaged mini and micro hydro projects.

Solar energy technology is one of the important and popular renewable energy technologies in Nepal. Presently, the Government of Nepal is promoting small solar home systems, solar home systems, institutional solar systems and some solar thermal systems like solar dryers and solar Subsidy for solar thermal cookers. technologies is envisaged to be provided in rural areas, whereas subsidies are also envisaged for biogas energy, biomass and wind energy. There has been significant improvement in rural electrification through increased use of solar panels. The number as well as the amount of energy produced from mini and micro hydro projects has increased.

Till date, around 12% of the total population has access to electricity through renewable energy sources. Around 23 MW of electricity has been generated from micro hydro schemes, 12 MW from solar PV system, and less than 20 KW from wind energy. More than 1.5 million households

are benefited from different renewable energy sources both for cooking and lighting as end users.

The Government of Nepal and various development partners have been providing financial and technical support to increase the access to clean renewable energy. But the majority of the population under poverty level living in the rural remote areas are out of access to clean energy due to high initial upfront cost of the renewable energy technologies.

Nepal is in the process of finalizing Low Carbon Economic Development Strategy to further promote the use of renewable energy and look into the cross-sectoral approaches of the economy where greenhouse gas (GHG) emissions can be minimized.

6.6 Improving access to sustainable means of transport

The unsustainable trends in transport sector as presently observed would further worsen social equity, lower energy security, increase GHG emissions, and destroy natural habitats and ecosystems, which will ultimately have adverse impacts on national productivity and human development (MoPIT, 2014). Road remains predominant form of transport infrastructure in Nepal as 90% of the passengers and goods are transported through roads. Air transport service is limited and expensive.

The national road network is mainly classified into two categories – Strategic Road Network (SRN), and Local Road Network (LRN). The SRN consists of national arteries providing inter-regional connections linking regional and district headquarters, international borders, key economic centers, tourist centers and major urban roads.

The road length, road density and population influenced in urban areas in five development regions as of 2011 are shown in Table 3. As of 2011, the SRN constitutes around 20% of the total road network, consisting of National Highways and 208 feeder roads totaling 11,636 km. The LRN consists of 50,943 km of road length as of 2011. The total road densities of SRN and LRN per 100 sq. km are 7.90 km and 42.51 km respectively. The total population served by SRN and LRN per km are 2,288 and 425 respectively.

Although accessibility has increased, lack of effective connectivity has hindered balanced economic growth and hence increased transport costs.

The Approach Paper of the 14th Plan has highlighted ensuring affordable, safe, competitive, environment-friendly and people-friendly transport system.

With the technical support from the United Nations Centre for Regional Development part Asian (UNCRD) as a of Environmentally Sustainable Transport (EST) initiative, the Ministry of Physical Infrastructure and Transport (MoPIT) is taking the lead to prepare the National Sustainable Transport Strategy for Nepal in collaboration with other related government ministries.

The vision statement for National Environmentally Sustainable Transport Strategy (2015-2040) for Nepal is "developing a transport system that is efficient, accessible, peoplecentric, affordable, reliable, safe, inclusive, and environmental friendly".

The Kathmandu Sustainable Urban Transport Project (KSUTP) is under implementation since 2011. The KSUTP envisages to enhance performance of public transport system, improve traffic operation at congested areas and enhance walkability in the central area of Kathmandu.

Kathmandu Valley Road Improvement Project, which started in September 2007, covers the road widening work within the SRN to relieve traffic congestion. The ADB-supported "Nepal Urban Transport Management Project" for Biratnagar Submetropolis is one of the significant projects which establishes an integrated land use and transport strategy for Biratnagar containing a comprehensive urban transport strategy linked with the recommended future land use pattern.

Although Sajha Yatayat and the trolley buses provided effective public transport services in Kathmandu, they suffered from poor management and political interference. In April 2013, Sajha Yatayat resumed its services with 16 large 55-seater buses with Euro III emission standard bringing new hopes of quality public transport service in the city.

Table 3: Road length and road density in urban area by development regions, 2011

Description	Total Road Length	Road Density	Population Influenced
	(km)	(km/sq.km)	(per km road)
Urban EDR	2601	2.866	319.06
Urban CDR	3555	4.39	639.31
Urban WDR	2367	4.115	323.15
Urban MWDR	1007	2.674	320.18
Urban FWDR	1157	1.892	288.49

Source: MoUD, 2015.

In recent years, the government has given priority for nation-wide electric railway network. Feasibility studies for Mechi-Mahakali and Kathmandu- Pokhara routes have been completed (total 1,318 km).

6.7 Challenges experienced and lessons learnt

Upgrading and preventing slums

There is an increasing trend of informal settlement formation in urban areas. A 2012 survey in Kathmandu revealed that there were 29 river bank informal settlements with 2,031 households. Seventeen settlements in other locations had 467 households.

Informal settlements encroach river banks, roadsides and public open space creating serious problems in many urban areas including Dharan, Birguni, Bharatpur and Pokhara. The challenge experienced is how to resettle the informal settlements, and improve living standards. Informal settlements should be upgraded or relocated with collaborative efforts government, non-government organizations, and other stakeholders.

Improving access to adequate housing

Urban areas have great demand for rental housing which is mostly supplied by the private sector. There is increasing demand for rental housing units for different income groups in the major urban areas like Kathmandu, Pokhara, Bharatpur, Biratnagar, and Lalitpur.

The private sector has been catering to the housing needs especially in Kathmandu Valley to some extent through group housing and apartments under the Apartment Ownership Act, 1997. However, there is a need for reviewing the existing legal provisions, regulations and standards for group housing and apartment especially

with regard to the provision of safe and affordable housing. The private sector housing has mostly been targeted for the high income groups. The challenge lies in catering to the housing needs of the low-income groups of the society, and also in introducing cooperative housing, and housing provision through public private partnership.

To recover from the damage of the 2015 earthquakes, more than 500,000 houses need to be provided through fast track to avoid homelessness. Similarly, about 3,000 office buildings need to be rebuilt which requires huge investments. In the absence of proper reconstruction policies and implementation guidelines, the reconstruction under the Sendai Framework with the principle of resiliency faces a lot of challenges.

Ensuring sustainable access to safe drinking water

Urban areas of Nepal have low densities, which is creating difficulty in providing urban services as investment costs for the services are high. The challenge lies in providing better services and improving efficiency. Providing water in sufficient quantity and quality on a reliable basis is the major challenge in all urban areas. To avail safe drinking water, rainwater harvesting could be a sustainable means. Recharging the ground water through rainwater harvesting will be helpful for maintaining the ground water table.

Ensuring sustainable access to basic sanitation and drainage

Providing universal access to basic sanitation and drainage with proper treatment facilities requires huge investment. Achieving cost recovery in urban water supply and sanitation system is another challenge at present. The treatment systems are either of insufficient capacity or

are in need of maintenance and repair. The introduction of decentralized waste water system can supplement the centralized systems especially in the peri-urban and rural areas. Proper solid waste management and waste water treatment can lead to cleaner river water especially in urban areas.

Improving access to clean domestic energy

There is a high demand for domestic energy in urban areas while only limited energy demand has been met, leading to load shedding problems throughout the year. Meeting demand of domestic energy is a big challenge. It is not wise to supply non-renewable source of energy by importing from foreign countries to meet the huge increasing demand of domestic energy. For sustainable supply of energy, the country should harness renewable source of energy like hydro-power, solar energy wind, and biogas energy.

Improving access to sustainable means of transport

Road density and standards in the majority of urban areas of Nepal are not satisfactory. Roads are too narrow for the traffic volume. Maintenance of the urban roads is not regular due to lack of sufficient fund. Share of public transport is insufficient. All these have resulted in unsafe and unreliable urban transport system. Mass transit system, improved public transport facilities, promotion of non-motorized transport can help in improving the access to sustainable means of transport.

6.8 Future challenges and issues to be addressed by a New Urban Agenda

Due to increase in urban population, the fragmentation of families, and the recent disaster, the housing demand has increased manifold. Access to housing, especially

targeting different groups of low-income people, marginalized groups, and people with disability poses a lot of challenges. Due to private land ownership, the private sector has not been very efficient in providing group and apartment housing.

The demand for drinking water is increasing in urban areas. Sanitation has to be extended to all areas. Source of water is decreasing; it is hardly possible to meet the demand locally. If water has to be harnessed from far away areas, the project will need a lot of investment. Investment in large projects is a challenging task. Decentralization of water and sanitation service provision, and attracting the private sector to service delivery calls for a lot of reforms in the existing policies.

Harnessing hydro-power and exploiting the renewable source of energy amidst the existing challenges requires political will and commitment. New modes of rapid mass transit system and sustainable transport system like railways will require huge investment.

Equitable access to physical and social infrastructure

It is necessary to ensure equitable and affordable access to basic physical and social infrastructure for all, including affordable serviced land, housing, energy, water and sanitation, waste disposal, mobility, health, education, and ICT. However the provision must be sensitive to the rights and needs of women, children and youth, older persons and persons with disability, and other people in vulnerable situations such as refugees, migrants, and displaced persons, removing all legal, institutional, physical, and socio-economic that prevent barriers them from participating equally in urban affairs.

Urban areas should have sufficient basic services. Unless and until municipalities

have basic urban services, people cannot enjoy urban life. Basic urban services like water supply and sanitation, energy, communication and transport facilities, roads, drainage and sewerage should be sufficiently available with at least minimum urban density for categorization as urban areas.

It is necessary to plan for an integrated system of water management that considers rural-urban linkages, minimizes conflicts and ecological risks, and maximizes synergies and mutual benefits, at the local and regional level. The sustainable use of water should be promoted through a holistic water cycle approach, rehabilitating water resources within the urban area. reducing and treating waste water, increasing water storage, and providing safe and healthy drinking water within short distance in cities and human settlements, emphasizing measures to avoid conflicts and minimize the impacts of climate-related disasters especially floods and droughts, and sharing experiences among cities. Human resources capacity development should be a transversal component of the abovementioned activities, focusing on water utilities and decision-makers.

Sustainable management of waste should be on the agenda, reaffirming the three R's (reduce, reuse and recycle), setting zero landfill targets, and converting only the inevitable residual waste to energy. These measures will reduce pollution, lessen contamination of water bodies and groundwater, and contribute to addressing spatial, technical, and economic waste management challenges in urban areas, while contributing to creation of jobs.

Adequate and safe housing and shelter

The expansion of adequate and affordable housing is central to achieving inclusive, safe, resilient, and sustainable cities in a world where rapid urbanization has exacerbated housing shortages. Housing is one of the highest priorities of the government, considering the right to adequate housing for all as a component of the right to an adequate standard of living without discrimination of any kind.

There should be proper integration of housing policies and approaches across all sectors, and at all levels of government, to ensure the proximity of adequate basic infrastructure, as well as to counter segregation. Housing policies should promote equity with provisions that address discrimination, forced evictions, and the needs of the homeless and people in vulnerable situations, enabling participation and engagement of communities and stakeholders.

The focus should be on developing integrated housing approaches incorporates the provision of adequate, affordable, safe, and well-located housing, with access to quality public space, basic infrastructure, and services like sanitation and public transport, as well as livelihood opportunities, combating spatial and socioeconomic segregation, and improving the living conditions of the urban poor, including those living in slums and informal settlements. Relationships with informal settlements and slums, including the informal economy, need to be redefined in ways that leave no one behind, taking into account that those areas are also engines for economic growth, prosperity, and job creation.

The focus should be on policies that promote a wide range of alternative housing options, considering shifting from a predominantly private ownership to other rental and tenure options, including cooperative solutions (e.g., co-housing and community land trust) in order to improve the supply of affordable housing, as well as

on policies that support incremental housing and upgrading programs.

It is also necessary to promote regulations within the housing sector, including building codes, standards, development permits, land use by-laws and ordinances, and planning regulations, ensuring quality and habitability. In this regard, planning initiatives should avoid peripheral and isolated mass housing schemes detached from the urban system.

The New Urban Agenda focuses on promoting national and local housing policies that stimulate the delivery of a variety of housing options, which are diverse in size, standard, location and price to meet the needs of the population, and which are affordable and accessible to different groups of society.

Heritage and culture

Urban culture and heritage needs to be considered as a priority component of urban plans and strategies through the adoption of planning instruments, including master plans, zoning guidelines, and strategic growth policies that safeguard a diverse range of tangible and intangible cultural assets and landscapes and mitigate the disruptive impact of development. It is imperative to prepare a comprehensive inventory and/or mapping of these tangible and intangible assets, utilizing new technologies and techniques and involving local communities, as appropriate.

Harnessing renewable energy for sustainability

Renewable energy and energy efficiency are essential to the achievement of sustainable consumption and production, and that their joint deployment can create new jobs, improve public health, reduce the costs of energy supply, and enable the fastest and greatest carbon gains. The governments at the national, provincial, and local level

should coordinate on energy target setting and implementation, so that deployment is achieved expeditiously and cost-effectively.

III. CONCLUDING REMARK

Implementation

Implementation is recognized as the critical issue, and input drawn from all the stakeholders needs to be managed carefully. Following three building blocks for effective implementation are proposed:

I. Urban governance structure: It will be shaped as a renewed local-national partnership. Multi-level governance structure consistent with a strong national system of cities and human settlements, and spatial balance will be built, resulting into an effective decentralization based on the principles of subsidiarity and recognition of local self-governance. Power will be devolved deeper down to the ward level. Through integrated and participatory planning, development of mixed, connected and cohesive communities will Municipalities promoted. and village councils are being proposed as local governments in the course of implementing Constitution. Stakeholder the engagement framework and partnership will be developed. The Plan of Action given in Annex will provide an umbrella framework for the key sectors to work in more sustainable and coordinated ways.

Local governments will be entrusted to the whole process of partnership formation in order to attract and motivate stakeholders to participate. This approach will also make stakeholders' framework more effective. The emergence of collaborative and sharing economies, featuring new roles and modalities for partnerships, as well as new technology for effective participation, partnership and governance structures will be recognized.

Competence of local governments will be enhanced to enable them to play a key role in strengthening the interface among all actors, offering opportunities for dialogue with particular attention to the rights and needs of and potential contributions from all segments of society, including youth, children, men and women, persons with disabilities, elderly persons, indigenous people, and migrants.

The inter-ministerial conflict and unnecessary delay in the execution of projects could be avoided by reconciling sectoral plans with the Plan of Action.

II. Managing urbanization: Strategic and integrated urban and territorial planning and management framework will be instituted to respond to rapid urbanization and sustainability challenges, strengthening rural-urban linkages, and promoting connected and compact cities and towns. This will be done through intensive research on the viability of concepts such as city cluster economic development (CCED), economic region, growth corridor, and city region. Partnership will be developed for strategic and integrated urban and territorial planning and management to respond to rapid urbanization and sustainability challenges.

Urban and territorial planning will be used as a tool for efficient use of land and natural resources, ensuring adequate density and connectivity and mixed uses in the built-up areas to prevent sprawl; to reduce mobility needs and per capita service delivery costs; and to utilize agglomeration economies. Each municipality will have a zoning plan with three categories of land use:

- 1. Urban areas sharing urban amenities and services with rural population as well and helping to conserve resources of the outlying areas
- 2. Would-be urban areas where deliberate urbanization is planned and implemented in a sustainable way
- 3. Conservation areas with rural characteristics to provide the necessary ecosystem services for the entire municipality.

Synergies and interactions among urban centers will be encouraged with the development of regional infrastructure projects stimulate that sustained productivity; promote rural-urban partnerships and inter-municipal cooperation; and promote local development.

III. Enhancing means of implementation: Financing and capacity building are identified as the two major means and instruments of implementation.

Where the increasing population will be located in the future is not easy to predict. economic This will depend opportunities that are created through the location of investments in infrastructure and industry as well as policies on trade and transit. Investments, not necessarily in Kathmandu, but in areas with greater growth potential and higher multiplier effects will yield greater return in the long run. Such investments will make urban development more effective, inclusive and self-financing.

National guidelines and frameworks for implementation at the local level will be prepared to unlock international financial resources. The local government will have autonomy when it truly represents the people and controls the fiscal resources. Improved urban tax system should be supported by effective delivery of urban services. The new urban agenda will ensure

integration among conflicting sectoral issues. For example, industrial policy should be tied up with urban policy.

People should be made aware that, just like for any other urban services, they are paying for safety and security related services. They should assert their rights as buyers of the rights and performance indicators for the services need to be developed in an objective way to ensure that such services are actually being provided.

Financing will rely on availing better services to the people and business since the only way to generate resources in a sustainable way, is through the sale and cost recovery of urban goods and services. Different sources of funding include:

- Domestic public resources (sound financial policy framework)
- An innovative and effective financing framework and other means of implementation
- Financial management (revenue and expenditure, borrowing, climate finance)
- Implementation of green taxes and enforcement of environmental laws.
- Partnerships
- International cooperation
- Rational prioritization in the allocation of financial resources
- Enabling strengthened municipal finance and local fiscal systems
- Productivity and competitiveness

Public private partnerships (PPP) will be extensively used as a means of financing. While respecting their territorial rights, the national government should be prepared to form partnerships with them in implementing urban projects. Innovative forms of PPP with community involvement should be used as a means of mobilizing resources and financing urban projects. Key players of governance are the public

sector, the private sector, and the community sector. PPP encourages collaborative and joint efforts among them.

The goal of PPP is sustainable provision of safe, reliable, and affordable urban goods and services for all, the poor in particular, through their production, distribution, and maintenance. For this, PPP projects and programs should be formulated and implemented following the policies related to decentralization and divestment. This should be done by mobilizing, and managing resources such as money, persons, materials owned by the community, business and the government.

Partnership frameworks should build on trust, open and transparent information, and a common understanding of the issues involved. Partnerships for urban areas are complex due to the density and diversity of urban stakeholders. Effective partnerships must include capacity building to enable engagement. Challenges include a lack of trust. Partnerships should involve capacity building. Partnership will be viewed as a right. Sustainable partnership could be built only on mutual faith generated through successive achievements.

Control mechanisms and regulations generated through partnership and consensus-buildings are unlikely to be defied. Under a transparent and open system, the roles of different partners need to be clearly spelt out.

By encouraging community-driven data collection to involve people in changing their own lives, it is possible to bring forth real, implementable partnerships with financial resources.

Nepal's recent experience has shown that the gap in the resources could be managed by exploring all the possible sources including donors. Least Developed Countries (LDCs) should receive financial support in availing shelter for all. In meeting this condition for an LDC like Nepal with dependent economy, the new Agenda underscores the need to mobilize outside support for the implementation of the agenda similar to the one mentioned in SDG 11.c (Support least developed countries, including through financial and technical assistance, for sustainable and resilient buildings utilizing local materials) or climate finance related funds besides mobilizing bilateral supports.

The main purpose of capacity development is to make goods and services easily accessible to all. One of the expected outcomes of this Agenda is by 2020, all the municipalities will have the fiscal, technical and planning capacity to carry out planned development for sustainable urbanization. Research works on building technology and materials will be encouraged. Cities will be enabled to enhance their access to financial market. Capacity enhancement at municipal and ward level will enhance sustainable productivity and provide goods and services to their residents. It will be directed towards preparing situation-specific rules and regulations with commitment to decentralized government action promoting participatory development. Knowledge management activities will be encouraged utilizing academic expertise and for implementation know-how monitoring.

A paradigm shift in terms of the new type of competence aimed at scaling-up of the good experiences for making a greater impact is advocated. ICT will be integrated into governance and service delivery to transpire the concept of 'smart' cities. For this, a program for proper and complete use of ICT in almost all the local government agencies shall be initiated as a national campaign. This will be backed up by financial assistance to make all the necessary hardware available and technical assistance for adequate training and orientation

programs. The performance indicator of digital service will be decided upon and implemented with determination.

Small computer related micro-enterprises need to be encouraged. Infrastructure must include broadband and digital technologies; and capacity and education are required to provide the skill set to effectively collaborate with each other. The technology needs to be utilized in accessing information, increasing transparency and promoting citizen engagement. This may be more than a transformative process as there are many officials (particularly at top level) not prepared to assume a new role of being a team member instead of a boss.

Service needs to be delivered in a prompt and smart way and in doing so any risks and threats perceived by any co-worker should be shared collectively. All the governmental organizational entities should be transformed to coherent and cohesive business like enterprises and any fragmentation in any level of governance structure should be avoided with political determination.

The Agenda would ensure that different stakeholders will be enabled to interpret the overall legislation in place to enhance their long term interest without compromising the social good.

Follow-up and review of the New Urban Agenda

The indicators should be formulated to understand what makes a city sustainable. For effective implementation, it is necessary to develop Indicators for Performance Monitoring. The results chain presented in Figure 3 will help develop performance indicators to track different levels or results.

A rigorous participatory exercise is recommended to ensure the effective implementation. Partnership formation among authorities, sectors, and spaces leading to integrated and collaborative action on sustainable and inclusive urban development should be considered as an appropriate strategy to implement the new urban agenda. Sound monitoring systems shall be put in place for a transparent and participatory data collection and management, as well as open access to data, which is critical for informed decision-making, including the appropriate allocation of opportunities and equal and fair distribution of resources.

For effective implementation, it is necessary to develop Indicators for Performance Monitoring based on the results chain. A rigorous participatory exercise is recommended to ensure the effective implementation of the Agenda.

Nepal's success in terms of local national partnership as well as local empowerment has been remarkable. This New Urban Agenda is expected to secure renewed political commitment for sustainable urban development. Based on the assessment of accomplishments to date, it addresses poverty issues and emerging challenges. It provides collaborative framework integrating all actors. It will serve as an indicative umbrella framework for key sectors to work in a more coordinated and collaborative way for sustainable development through unified and collective commitment to sustainable urbanization with due consideration to the postearthquake rebuilding. Urbanization will be projected as a cross-cutting issue; and related ministries will be pursued to integrate urbanization in the preparation of their sectoral plans for fulfilling SDGs.

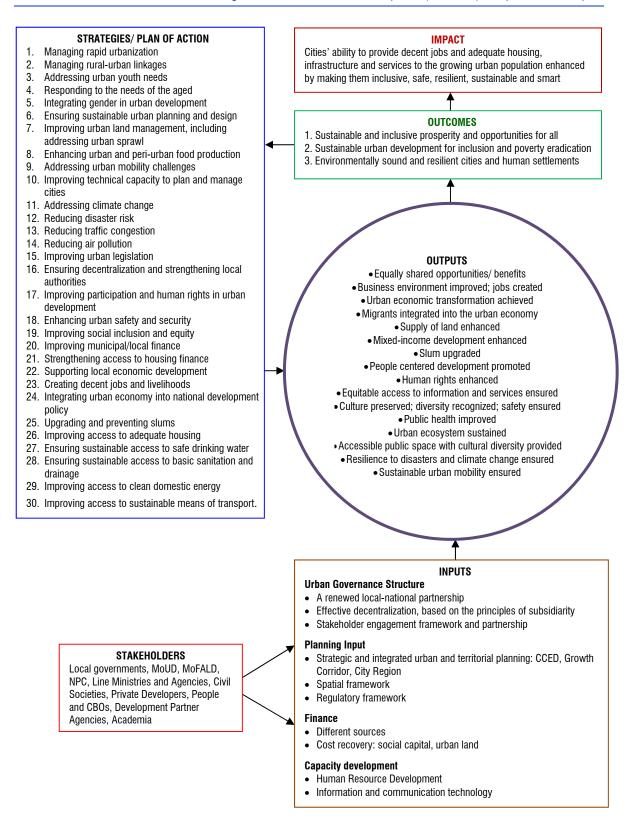


Figure 3: The results chain

Third United Nations Conference on Housing and Sustainable Urban Development (Habitat III) - Nepal National Report

Annex A: CASE STUDIES

Case Study 1

People Housing Program (Janata Awas): Access of the extremely poor and marginalized people to safe housing

Background

The access of the population below poverty line to urban infrastructure and housing has been a major issue in urban and rural areas of Nepal including the Dalit and the disadvantaged groups. The Dalits, Janajatis and other marginalized population are spread all over the country, mainly in Tarai districts.

More than 85% of the households of the extremely marginalized castes (Musahar, Koche, Khatwe, Ghangad/Jhangad) reside in temporary sheds or in huts, which have tiny openings for natural light and ventilation and are generally made of bamboo wall, thatch roof with mud mortar finishes on walls and floors. The houses are unsafe and vulnerable during the rainy season and there are many health and security issues such as overcrowding with 5-10 people sharing a single room and also living with the livestock, leading to health problems, damage of agricultural products stored in the houses due to dampness, fire hazards and so on. Moreover, most of the Dalits and marginalized groups reside in the river embankments and on steep slopes and are vulnerable to disaster risks such as flooding and landslides (DUDBC, 2011).

The concept of housing for all has been propounded by the National Shelter Policy, 2012 by recognizing housing as the basic needs of all. The Constitution of Nepal 2015, guarantees the establishment of the right to housing to all citizens. It has been

stated that it shall be the responsibility of the state to guarantee the provision of social and economic security including land for those groups who are socially and economically backward.

In order to fulfill this objective, the Government Nepal, through of Department of Urban Development and Construction (DUDBC), Building implemented the Janata Awas Karyakram (People Housing Program) from the Fiscal Year 2009/10 in three districts of Tarai, Siraha, Saptari and Kapilvastu, to provide housing by constructing cost effective modern houses for Dalit and deprived Muslim families with grants from the government.

The Approach and Actors Involved

DUDBC is responsible for program formulation and implementation of the PHP program. It is guided by Housing Guideline, 2009 (amended in 2011, 2012 and in 2015). The guidelines include the implementation modalities regarding the construction site, identity of targeted class, financial resource mobilization, and provision of committees, trainings and other related schedules.

Institutional Arrangement

For the implementation of the program, three committees – at central, district and local level – are formed (Figure 4 and 5).

The Central Steering Committee chaired by the minister for Urban Development approves the design and estimates,

formulates necessary policies, approves the programs of the implementing village development committees (VDCs), allocates budget and coordinates at the central level. Under the directives of the Steering Committee, necessary policies for program implementation, including approval of design and cost, criteria for the selection of benefiting VDCs are formulated. Districtlevel Coordinating Committee headed by a member of parliament from the targeted district, identifies beneficiaries, monitors development process, and seeks to solve that arise problems during implementation of the program. A Construction Committee, formed in each targeted settlement, is responsible for procuring construction materials. monitoring the progress of work, and avail allocated installments the beneficiaries.

Selection of the beneficiaries

The program is implemented in the selected settlements with minimum ten benefiting families. To get selected for the program, the prospective beneficiary has to be a permanent resident of the place and should have a document that certifies her ownership of the land. Scores are given to each prospective family on the basis of currently occupied built-up area, area of the land presently used, flooring, and wall and roof type. The families obtaining highest The scores are selected. house on their own land constructed bv demolishing their existing temporary shelters. The program, however, may not be implemented in the area vulnerable to natural disaster, forest area or in the area with land ownership disputes.

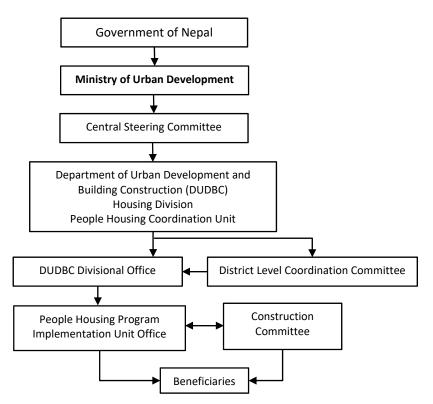


Figure 4: Institutional framework

Source: DUDBC.

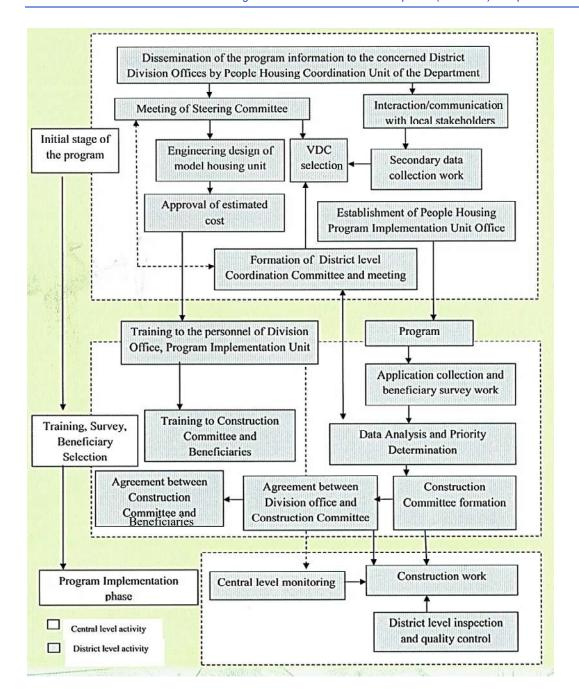


Figure 5: Program implementation process

Source: DUDBC.

Design of individual unit

A prototype design consisting of two rooms and a verandah with kitchen is normally used for construction. The size of the rooms is adjusted as per the need of the families. Any increase in the cost due to any change in the room size has to be borne by the families themselves.

The Outcome

More than six thousand households from poor and marginalized families of 55 districts have been benefitted by the program. With safe, permanent and healthy houses to live in, they can now focus in other income-generating activities. The program has also developed construction skills in many beneficiaries and local people.



Janata Awas in Bardiya (Source: DUDBC)



Janata Awas in Dang (Source: DUDBC)



Janata Awas in Udayapur (Source: DUDBC)



Janata Awas in Makawanpur (Source: DUDBC)



Janata Awas in Humla (Source: DUDBC)



Janata Awas in Kalikot (Source: DUDBC)

Table 4: Status of People's Housing Program

Fiscal	Districts	Targeted	Budget	Number of
Year		number of houses	allocated (Rs.)	completed houses
2009/10	3	2274	303,000	1460
2010/11	11	2756	287,281	1226
2011/12	21	2263	334,464	1604
2012/13	21	1548	166,711	244
2013/14	27	1626	153,188	1028
2014/15	28	1762	267,184	427
2015/16	43	2533	293,034	863
2016/17	52	22687	1,527,532	
	TOTAL		3,332,394	6852 (till mid-2016)

Source: DUDBC.

People's participation and inclusiveness

The program tries to benefit the poorest of the poor families. Priorities are given to the families with old, single women and physically disabled house owners.

Beneficiaries are involved in all stages of the program. In the earlier phase, they are involved in designing of the house as per their requirement. During the implementation of the program, mason training is given to the local people and beneficiaries are given more priority in the training.

One male and one female representative from the targeted groups are the members of District-level Coordinating Committee. Apart from this, Construction Committee has six benefitting house owners with at least two females as members.

Though the houses are constructed with a grant from the government, a sum of Rs. 10,000 (approximately 100 USD) has to be contributed by the beneficiaries in the form of cash, labor and construction materials. This enhances the feeling of ownership in the beneficiaries.

Challenges and Lessons Learnt

A total of 6852 number of houses has been constructed under this program till mid-2016 (Table 4). The foremost challenge in implementing the program is the identification of targeted settlements and beneficiaries. Many of the families who are in desperate need of the program either do not have their own land or do not have necessary land certificates. In many cases, those residing in vulnerable areas are unwilling to leave their place and to resettle in other safer areas.

Insufficient budget, lack of technical manpower and proper supervision leading to low quality, shortage of materials such as woods etc. are some of the reasons behind the low percentage of achievement of the construction of houses.

The aim of the program of enhancing the access of the extremely poor people of the Dalit, Muslims and minority castes to healthy and secured residences by improving the physical condition of the housing has, to a certain extent, been fulfilled. The housing facilities provided by the program are much better than their previous situation. Almost all of the expenses are borne by the government as

grant which is disbursed as the work progresses at the site.

The program is considered to be a success mainly because of its cost effectiveness and participation of local human resources for the construction. Furthermore it was good example where local construction materials and technology, considering the vernacular architecture of the local community, were given due emphasis.

Generally the private sector is not involved in profitless activities except in the fulfillment of corporate responsibilities motivated by social service spontaneously. Therefore, it will not be a wise idea to expect the involvement of the private sector in the construction of the housing for physically and economically weak individuals. The responsibility to address the housing needs of the deprived and economically weak group lies with the state unless there is legal provision that creates an environment of responsibilities whereby the housing developers require to make available certain percentage of housing units to such deprived groups.

However, the necessary resources can be mobilized for the implementation of this type of program through partnership/joint venture with national and international non-profit and non-governmental organizations committed to social works.

Case Study 2

Community-led Eco Housing Project in Pokhara

Background


The access to housing for low-income groups of the society has not received much attention in the government programs nor has the private sector been able to cater to such housing needs in the present context where the government's direct involvement in housing is very limited. Social housing schemes like cooperative housing are yet to be initiated. However the community-led eco housing project initiated by Lumanti in 2012 in partnership with Homeless International, a UK based NGO, in Pokhara Sub-Municipal Corporation under the Community Led Infrastructure Finance Facility (CLIFF) program, can be taken as a good example of providing access to housing and infrastructure for low-income families in a sustainable manner.

This project marks a breakthrough in engaging the private sector in pro-poor projects. The project is focused on areas where community savings schemes are already in place through Tole Lane Organizations (TLOs).

The Approach and the Actors Involved

Conventional finance institutions seldom lend down-market to serve the needs of low-income rental families and womenheaded households. They are very often denied access to credit for any purpose, making the discussion of the level of interest rate and other terms of finance irrelevant. Therefore they are left with no option than to mobilize limited resources they possess to develop their enterprises and their dwellings slowly over time.

Taking into account the existing problems and shortcomings of the low-income families, Lumanti initiated community managed micro finance program in 1996. Over the last 15 years, successful experiences in providing finance to small entrepreneur and producers demonstrated that poor people repay their loans and use the returns to increase their income and assets.



Community-led eco-housing project in Sambesi tole in Pokhara (Source: Lumanti)

Lumanti's approach to low-income lending with emphasis on people's participation and use of self-help approach raised the credit worthiness of the low-income groups to a level that made them attractive to commercial banks and brought them into the mainstream credit market.

The establishment of Project Management Committee (PMC) in Pokhara which includes Municipality, Banks, Lumanti, Civil Society, Tole Lane Organizations Coordinating Committee, Town Development Committee, Department of Urban Development and representatives from community, political parties, media and Chambers of Commerce create a framework for partnerships to make unprecedented improvements in the living conditions of the low-income families. PMC is the main decision-making body, which identified, prioritized and endorsed the target communities for CLIFF support.

The Outcome

The project aims at providing homes for 279 low-income rental families located in four different areas: Samabeshi tole, and Sundar tole, of Ward 14, Sitapaila and Birauta of Ward 17.5 The implementation of the project have already benefitted 76 families in Samabeshi tole and 29 families in Sundar tole. The target families were living in rented houses for several years and had the ability to purchase land; hence with the support from Lumanti they got organized purchased land at Sambesi and Sundar tole. They were involved in decision-making on housing design. A team of community architects worked with the families helping them to analyze their housing situation and plan and design according to their needs. The size of land was in the range of 80 sq. m. - 111 sq. m. (2.5 aana - 3.0 aana) and the

built-up area of the house was in the range of 550 sq. m.

The housing project was planned and implemented by the communities themselves, using low-cost and seismic-resistant building techniques, with technical support from community architects, Lumanti, and the citywide multi-partner project management committees.





Cost effective and seismic resistant houses and settlement (source: Lumanti)

Laxmi Bank worked closely with Lumanti to support this project by investing own resources and providing banking services for the low-income families. The maximum loan amount provided per borrower is Rs. 400,000 for the construction with repayment period of 7 years with interest rate at 8% per annum including all service charges of the bank.

The modality of contribution is 50% from the bank and 50% from Lumanti as bank guarantee. The repaid amount was used as

⁵ Tole means neighborhood.

revolving fund which was managed by Lumanti.

The fund can be allocated to support other housing improvement projects in other areas too. The houses are constructed using locally available materials with emphasis on disaster risk reduction through appropriate settlement planning and low cost house design. It also emphasizes on promoting community bonding through the provision of community meeting halls and also creating an ecologically sound environment though initiatives like bio-gas from waste management and so on.

Challenges and Lessons Learnt

Although some challenges existed in identifying the beneficiaries and improving coordination among the various stakeholders involved, this turned out to be a community-led and a precedent-setting project model involving the financial institutions, local authorities, civil societies, international organizations all joining hands in the provision of access to housing to low-income groups, which can be replicated in other parts of the nation.

Case Study 3

Integrated Property Tax- A tool to increase municipal OSR in Nepal

Background

With the newly added municipalities, about two-fifth of the total population of Nepal now live in 217 designated municipalities in three different ecological zones. These municipalities face the concomitant challenges of urbanization responding to social and ecological pressure. They need to ensure participatory planning and decisionmaking for good urban governance, poverty reduction and employment generation, improve urban infrastructure and services, develop housing and conserve heritage, and transpire the principles of social inclusion, especially of marginalized disadvantaged groups. It is expected that they will be able to face such challenges by increasing their financing capacity.

However, leaving aside the major cities, almost all the municipalities have limited municipal financing capacities because of weak internal sources which mainly comprise of different taxes and non-tax revenues. The total municipal revenue is composed of a big share from direct central government grants, supplemented by local development fees (LDFs), loans from public and private sources, savings from previous years' budgets and locally raised revenue from taxes, fines and user's charges. LDF which was collected at and distributed municipalities based on specified criteria ensured that the share would not be less than the collection of octroi that was abolished in 1999. LDF has been the major

contributor of the municipal revenue source as evident from the income data for the year 2010/11 in which it contributed about 17.8% in the total income sources of the municipalities followed by central grant (46.7%) and local revenue sources (20.2%). The government still continues the distribution of equivalent LDF through Local Development Fee Fund albeit it stopped LDF collection at customs since fiscal year 2007/08.

The municipal dependency on the central grants is increasing as evident in the growth of central grant from 1.5 billion to 4.1 billion between 2012/13 and 2014/15. Local authorities would thus have to find alternative ways to increase their financial revenues. Of several initiatives, integrated property tax (IPT) has been envisaged and successfully implemented as an effective tool to mobilize the financial resources of various municipalities.

The Approach and the Actors involved

The Local Self-Governance (LSG) Act and Regulation, 1999 empower municipalities to determine the tax types, rates and tax bases within the municipal areas. Among major sources and 18 components of tax revenue, the prevailing mode of property taxing is based on either house and land tax (HALT) or IPT.

HALT is levied upon the net value of house and the plot on which the house is built whereas IPT taxes land and building together based on total net valuation of the property. HALT is based on the valuation of building, which takes into account the size and the type of the structure of the house; and each of the values of the land properties is charged as prescribed by the LSG Act.

Land revenue tax (LRT) is charged for land without building. In case of fixing value of the properties under IPT, municipal board decides the rate for each value of property within the ceiling prescribed by LSG Act and it refrains from levying LRT.

The IPT has been adopted as an important fiscal instrument by various municipalities to increase their tax revenues as it is theoretically most suitable form of local taxation which is based on the principles of ability to pay. According to GTZ/udle (2008), the composition of IPT, HALT and LRT in total property based tax revenues of all the municipalities in 2005 remained 64%, 29% and 7% respectively.

GTZ/udle, along with the support from the Local Bodies Fiscal Commission and the Municipal Association of Nepal, supported the implementation of IPT in municipalities from 2000 to 2005 as one of the most promising sources of income for improving municipal own source revenue (OSR). After piloting IPT successfully in Dharan and Butwal in 2000, it emphasized on integrating house numbering as an effective

tool for the implementation of IPT. Both municipalities, using updated software developed to manage property database regarding land and housing parcels, introduced IPT and prepared a digital database of land and building property. Based on property valuation criteria including depreciation provision, tax assessment was carried out and billing was done in the name of each taxpayer. With this, both municipalities were able to collect 10% of the own source revenues in FY 2001/02. By 2004/05, there was significant increase in the OSR of both municipalities (udle, 2006).

After the successful piloting in Dharan and Butwal, GTZ/udle trained employees from the revenue sections of 40 municipalities on "Implementation and Management of IPT" in five Regional Learning Centers. In addition, it provided direct technical and financial support to Dhangadi and Nepalgunj for implementing IPT.

The Outcome

By 2005, 34 out of the then total 58 municipalities in Nepal decided to implement IPT to increase revenues. MoFALD has already prepared guidelines to introduce IPT, and by now 72 out of the total of 217 municipalities have already introduced IPT system.

IPT Implementation in Sundarbazaar Municipality: A Case in Point

The total revenue of Sundarbazaar Municipality in Lamjung district increased by whopping Rs. 8.2 million in FY 2015/16, a 425% increase in its revenue collection compared to FY 2014/15. According to the municipal office, this became possible only after the implementation of IPT in July 2015. The share of IPT is 30% of the total revenue collection in FY 2015/16. With the implementation of IPT replacing HALT, many people have self-declared property and have come within the tax net. The IPT has made people responsible towards the tax payment. The Government of Nepal had declared Sundarbazaar Municipality on December 02, 2014 by integrating Sundarbazaar, Bhoteodar, Tarku, Parewa Danda and Kuncha VDCs.

Challenges and Lessons Learnt

The major challenges faced in the implementation of IPT relate to the lack of financial and human resources, scientific and market-based valuation, proper tax database, and tax payers' resistance. Adoption of IPT in place of HALT is a daunting task especially in the context of increasing number of municipalities. In this context, the implementation of IPT needs to be aligned with municipal capacity enhancement program, urban land market and awareness programs targeted to tax payers. So far, the lessons learnt from the implementation of the IPT in various municipalities relate to its success as an important and potential revenue source for the municipality and there is a need for more attention and priority to establish systematic database ad inventory on the potential tax source. Medium and smaller municipalities need technical support both in terms of logistics and training to implement IPT. The implementation of IPT in various municipalities has many lessons to be learnt. A study by GTZ/udle indicates that the implementation of integrated property tax with house numbering has better results. The experience also indicated the need to encourage private software companies to develop software and provide training to municipal staffs in the field of IPT and other resource mobilization schemes.

Case Study 4

Land pooling as a tool for urban land management⁶

Introduction

Urban growth in Nepal has mostly been unplanned and uncoordinated. It has become a common practice to construct buildings even where basic urban infrastructure are non-existent or severely inadequate. Likewise, poor land subdivision has made it difficult to provide urban infrastructure and services effectively and efficiently. Land pooling aims to produce residential plots of proper shape and size, equipped with essential infrastructure such as roads, piped water supply and sewerage system, and electricity, among others.

In a land pooling project, individual plots are combined into one large estate, which is

subdivided rationally after planning a new road layout (Figure 6). Landowners contribute a certain portion of land for open space, roads, and reserved plots. New road layout, often in a gridiron pattern, facilitates provision of other infrastructure such as piped drinking water, drainage, and electricity along the right-of-way, because of the price of plot increases which significantly. Therefore, despite losing some portion of their plots, the original landowners are compensated by an increase in the land value. On the other hand, the project cost is covered by the sale of reserved plots, thus making land pooling project self-financing.

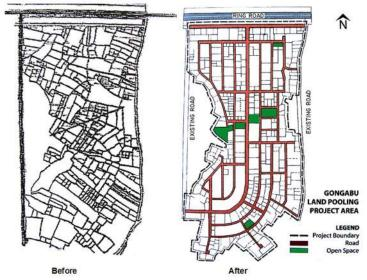


Figure 6: Plot division in Gongabu Land Pooling Project

Source: After Singh (2002)

_

⁶ For further reading, see Joshi (2013:91), Joshi (1997), and Shrestha and Joshi (2009).

The concept of land pooling was introduced in Nepal in 1975 with the initiation of Chipledhunga Land Pooling Project (13.5 hectares) in Pokhara (Acharya, 1988). However, it took more than a decade to launch the country's first official land pooling project - the Gongabu Land Pooling Project (14.3 hectares) which was initiated in 1988 as a pilot project. So far, 12 land pooling projects (total area: 260 hectares, housing plots: 12,160) have been implemented within Kathmandu Valley and 11 projects (total area: 405 hectares; housing plots: 10,000) are coming up. Land pooling projects are also being implemented outside the Valley.

Process

The Town Development Act, 1988 (with amendments in 1991, 1992 and 1997) authorizes

Town Development

Committees (TDCs) to undertake land pooling schemes. Section 12.1.2 of the Act (amended in 1997) states that land pooling can be carried out in any part of the town planning area with the agreement of minimum 75 percent of the landowners. Land pooling can also be initiated by local bodies such as municipalities as per the Local Self-Governance Act, 1999.

DUDBC provides management control in the land pooling projects whereas TDC (or municipal office in case of municipality-led project), project management subcommittee chaired by District Development Committee chairperson (or municipal mayor depending on the case), and users' committee provide regulatory control. Figure 7 summarizes the official process of land pooling in Nepal.

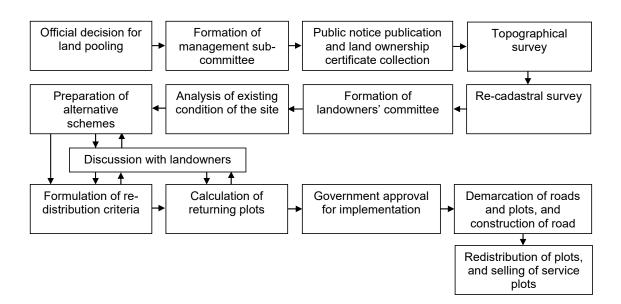


Figure 7: Official process of land pooling

Source: After Joshi (1997)

Advantages

Land pooling projects help minimize premature conversion of farmlands and control urban sprawl. Land pooling is an effective tool to provide housing, infrastructure, and services in an efficient manner. Even difficult and dispersed areas in the urban fringe can be served through land pooling.

One of the most notable advantages of land pooling as a planning tool is that there is no need to acquire land. It is sufficient for the land pooling project to own the land for the purpose of planning and development, which reduces the cost of land development. Other advantages of land pooling can be listed as follows:

- Land pooling helps to reduce land speculation, and enables landowners to act in a more responsible way in favor of public interest. In return, the interests of original landowners are also addressed. There is no need to displace any landowner. The landowners receive new holdings which, although smaller in size, are of increased value both in terms of use value and commodity value.
- The cost of infrastructure is borne through the sale of some of the plots, which makes planned development possible without external funds.
- Land use regulations and bye-laws are easily enforced.
- The unearned income is automatically captured before financing the urban infrastructure.



Residential development in Gongabu Land Pooling Project area (Photo: Sunil B. Shrestha)

Challenges and Opportunities

Land pooling has emerged as a reliable land management tool for planned urbanization. However, there are several challenges as follows:

- Land pooling projects are implemented under Town Development Act, 1988 in which most issues are silent.
- Land pooling projects carried out in small scale cannot make significant contribution to planned urbanization. The largest land pooling project in Kathmandu Valley covers 81.4 hectares (3000 residential plots) only whereas the smallest project covers a mere 5.44 hectares (300 residential plots).
- Municipalities still lack institutional capacity to undertake land pooling schemes on their own as envisaged in the Local Self-Governance Act, 1999. As local bodies, municipalities are supposed to lead urban planning and management including land management.
- Significant share of residential plots has remained undeveloped long after the completion of projects due to price speculation. This is against the

objective of land pooling – to promote planned developments in the city.

- Land price continues to rise, and landowners expect a bigger share forcing iterative costing. Moreover, as land prices increase erratically across different plots, it is difficult to get landowners to agree to share the cost as per the project design.
- Over times, public perception on land pooling has improved but land pooling projects still continue to suffer from delays, thereby increasing uncertainties regarding return on landowners' investment on the projects. The cooperation of landowners is required at all stages of the project. The project team has to continuously strive for cooperation, which causes delay and sometimes, even failure.
- Most land pooling projects follow generic design and layout, and ritualistic provision of open space with little concerns for building a new urban community with overall integration into the urban economy.

Land pooling schemes have successfully replaced the unpopular method of land acquisition through *eminent domain*. Therefore, despite challenges, there are numerous opportunities to be harnessed from land pooling, including the following:

- Efforts are being made to mitigate sprawl in developed and emerging urban areas through land pooling projects with an objective to create nodes out of such projects where more intensive land use is envisaged leaving aside agricultural land.
- The concept of land pooling can be applied for road construction and widening projects (e.g., Kathmandu

- Ring Road Improvement Project, and the proposed Outer Ring Road Project) as well as for new town development (e.g., development of towns along Mid-Hill Highway).
- Land pooling projects provide opportunities for partnership building among landowners, private sector, central government, local government, community organizations in the development of urban land.
- Production of service plots and open space without hurting the welfare of the original landowners can lead to innovative ideas such as allocating open space for wider public use, and providing land for the landless.

The Way Forward

In order to make meaningful contribution towards planned urbanization, land pooling projects should be scaled up to benefit from the economies of scale. At the same time. land pooling projects should be made more participatory and inclusive, engaging local bodies, private sector and landowners. The Government of Nepal has initiated a number of ambitious programs for the development of new towns where land pooling can be used as an important land management tool. In already established urban areas where large-scale land pooling is not practical, new models of land incorporating development existing buildings as well, need to be developed.

Case Study 5

Empowerment of municipalities through Local Self-Governance Act, 1999 and Rules, 1999⁷

Background

In Nepal, local bodies imply district development committees (DDCs) at the sub-national level, and municipalities and village development committees (VDCs) at the local level. In fact, the two-tier system of local bodies was a continuation of the system prevailed during the Panchayat regime (1962-1990) under the Constitution of Nepal, 1962. As the Panchayat regime itself was highly centralized, the local bodies functioned more as extended arms of the government than as autonomous legal entities.

Local governance received prominence with the promulgation of the Constitution of Nepal, 1990, which replaced Panchayat regime with multi-party democracy.

The Constitution of Nepal, 1990 called it "a chief responsibility of the State to maintain conditions suitable to the enjoyment of the fruits of democracy through wider participation of the people in the governance of the country by way of decentralization" (Section 25.4).

The Local Self-Governance (LSG) Act, 1999 was a break-through in the history of decentralization in Nepal. The LSG Act replaced the DDC Act, 1991, Municipality Act, 1991, and VDC Act, 1991 in an integrated way, and thereby formed a single legal basis for local governance in the

country. The Act is complemented by the LSG Rules, 1999.

Nepal became a republic after the second popular movement in 2006. Promulgated in 2007, the Interim Constitution included a separate section on local self-governance (Part 17). However, the Interim Constitution failed to provide enforceable guarantee of autonomy to local governments. The functioning, resources and responsibilities of local bodies were vaguely defined.

The current Constitution of Nepal came into effect on September 20, 2015, under which there are three main levels of governance: federal, provincial and local. The state powers are to be shared accordingly. Under the local level, there are Village Council, Municipal Council and District Assembly. The local governments will be able to make their own laws without being inconsistent to federal or provincial laws.

Nepal is now in the process of implementing the new constitution. Several acts and other legal provisions will be revised and replaced. The provisions in the implementation of the LSG Act, 1999 and Rules, 1999, and their pros and cons will be instrumental in guiding future legislation for municipalities, which is important as many of the existing large cities will be acting as provincial capitals in future.

100

⁷ For further reading, see Joshi (2013:137), Dhungel et al. (2011), and CCD (2009).

Provisions in LSG Act and Rules Related to Municipalities

As per Section 81, each municipality is an autonomous and corporate body with perpetual succession, having a seal of its own. Like an individual, the municipality may acquire, use, sell and dispose of property, and sue or be sued in its own name. The key provisions related to municipalities are summarized below:

- On the basis of population, income source and available urban facilities, municipalities are classified into the following three categories (Section 88): (1) municipal corporation or metropolitan city: population of at least 300,000; annual income source of minimum Rs. 400 million; (2) submunicipal corporation metropolitan city: population of at least 100,000; annual income source of minimum Rs. 100 million; (3) municipality: population of at least 20,000; annual income source of minimum Rs. 5 million (in case of hilly mountainous and population of at least 10,000 and annual income source of Rs. 500,000).
- Municipalities are authorized to prepare and implement land use plan, zoning, housing plan, and water and drainage plan, and approve design of buildings to be constructed in the municipal area (Section 96).
- Municipalities are required to formulate periodic plan (at least 5year plan) and annual development plans, and initiate, as per necessity, land pooling and guided land development (Section 111). The process of preparing periodic plan is defined in LSG Rules, 1999 (Section 136).

- Municipalities are required to collect municipal-level objective data and prepare a resource map reflecting the situation of the municipal area (Section 112) depicting, among others, physical and social infrastructure, and location of the poor and indigenous communities (LSG Rules, 1999, Section 134).
- As per Section 119, municipalities are encouraged to engage consumers' group and NGOs for the implementation of municipal-level projects.
- Municipality shall have a separate fund of its own, consisting of grants received from Government of Nepal, grants received from the District Development Committee, amounts received from revenue allocation, and amount received from internal sources (e.g., taxes, fees, service, charges, duties, tariffs, fares, sale of properties, etc.) (Section 125).
- Construction of any building in the municipal area is prohibited without obtaining approval from the municipal office (Section 149).

Shortcomings

Although the LSG Act, 1999 empowered local bodies, local elections have not been held since 1997, and elected local bodies have not existed since 2002 after their dissolution. Such political vacuum at the local level was not foreseen in the Act. In other words, most of the provisions laid out in the LSG Act, 1999 and Rules, no matter how groundbreaking, could not be utilized properly. Other shortcomings could be summarized as follows:

• Many of the functions, duties, and power of municipality as defined in

Section 96 overlap with sectoral agencies, particularly in the area of environment, water and sanitation, health, transport, education, and culture, to name a few. For instance, both Town Development Committees and municipalities share common jurisdiction and draw on resources of the same local bodies.

- Although Section 115 requires each municipality to maintain coordination with governmental-, nongovernmental- and donor agencies implementing different services and development programs in the municipal area, realization of the same remains a challenge.
- Since urban areas lie within the district jurisdiction, district development committees (DDCs) are pursued to exercise control over municipalities as well. The power vested in the DDC includes the management resources of the municipalities. municipalities work However, independently, and the control measures exercised from the DDC are taken to be mala fide and deterrent. This has made the relationship between DDCs and municipalities to be one of friction and conflict. Unsurprisingly, district plans invariably fail to integrate municipal plans.
- Under Section 96, each municipality is authorized to prepare development plans as required. Accordingly, municipalities prepare several plans such as periodic plans, municipal transport master plans, physical development plans, building Bye-laws etc. However, coordination and hierarchy between or among these plans are often missing in the absence

- of a comprehensive development framework.
- The Government of Nepal may declare new municipalities (Section 72) or alter the boundary of existing municipalities by amalgamating surrounding areas with a resolution to such effect adopted by a two-third majority of the concerned Municipal Council (Section 73). However, declaration of new municipalities or expansion in jurisdiction of existing municipalities is seen to have exerted pressure on already constrained central municipal grant.

The Way Forward

As aforementioned, Nepal is now in the process of implementing the constitution. Many existing cities will be acting as provincial capitals. The LSG Act, 1999 and Rules, 1999 are seen as milestones in the history of decentralization in Nepal. However, decentralization is not only about how power is shared between different levels of government but is also about the provision of goods and services. This point has not been well addressed so far as efforts towards decentralization have always focused on the transfer of power from the center to the local level. As a result, the modes of service provision remain centralized, and the access of the poor in the process has not improved much. The new constitution has provided an opportunity to decentralization in comprehensive form by moving beyond 'transfer of power from the center to the local level' to 'delivery of goods, services, and utilities to selected locations'.

						_
A	nnex	x B: P1	LAN	OF A	CTIO	N

I. Urban Demography

Issues			Objectives/ Activities	Time Frame	Lead Agencies	Supporting Agencies*
1. Huge influ		1.1	Create a balanced urban system with equitable resources allocation in all regions			
to urban a and high		1.1.1.	Adopt national urban system as intended in the NUDS	> 5 years	MoUD	NPC, MoFALD, MoPE, MoPIT
population growth in	most of	1.1.2.	Increase strategic investment in designated urban corridors and small towns			
the urban	areas	1.1.3.	Revise NUP and NUDS in the changed federal governance context			
			Integrate sectoral plans and programs with priority-based comprehensive			
			investment plans Integrate urban investment with inter-			
		1 1 1	urban economic linkage			
		1.1.4.	external sources for capital investment in			
			major infrastructure through specialized infrastructure financing institution			
		1.1.5.	Speed up the establishment of New Towns through priority investment and by resolving			
		1.1.6.	issues related to land Improve institutional capacity; replace TDCs			
		1.2	with all empowered development authorities Guide and regulate urbanization process in			
			the country	-	MUD	NDO M FALD
		1.2.1	Conduct feasibility study of inter-urban transport infrastructure in prioritized regions	> 5 years	MoUD	NPC, MoFALD, MoPE, MoPIT
		1.2.2	and urban centers Regulate land use along inter-city transport			
			corridor to manage ribbon development and other urban forms			
2. Weak rura linkage	l-urban	2.1	Strengthen rural urban linkages between service centers and intermediate towns, and their rural hinterlands			
		2.1.1	Strengthen rural urban linkages by means of transport and telecommunication	> 5 years	MoFALD, MoUD	MoPIT, MoI, MoA
		2.1.2	Formulate dedicated policy to increase		INIOOD	IWIUA
			investment in physical connectivity and lead productive sector to generate multiplier			
		2.1.3	economic effects Promote clustering of enterprises to improve			
		0.4.4	productivity and profitability by linking with municipal spatial planning			
		2.1.4	Setup institutional mechanism using provisions made in LSG Act, 1999 for cross			
			jurisdictional planning between the adjoining territories			
		2.1.5	Increase participation of urban poor, and especially women, in project conception, design, implementation and benefit sharing			
3. Large num		3.1	Involve youth in the urban development process and decision-making process			

	Issues		Objectives/ Activities	Time Frame	Lead Agencies	Supporting Agencies*
	youth and lack of proper plans to reap the benefits of 'demographic dividend'	3.1.1 3.1.2 3.1.3	Develop strategies as per the National Youth Policy, 2010 to involve youth in the urban/rural development process • Recognize diversity among youth groups, and prioritize programs for youths who fall under priority groups – PWDs, victims of conflict, marginalized and others • Increase literacy rate by providing adult education and informal educational programs • Workout effective policies to involve and train youth in Disaster Management Cycle • Devise operational policies for involving youth in planning of city's public and social spaces Formulate policies to increase networking among youth by identifying diversity among rural and urban youths Provide collateral free loans to educated and unemployed youth	5-10 years	MoYS	MoUD, DUDBC, MoFALD
4	. Lack of alternative	4.1	Reduce the number of outbound youth in search of better opportunities and income			
	options for the		generating environment			
	livelihood of the youth	4.1.2	Mobilize Youth and Small Entrepreneur Self Employment Fund, 2009 to generate career options for the youth Provide policy support to enable and promote the returnees from foreign employment with skill and enthusiasm for entrepreneurship	> 5 years	MoYS	Local bodies, Mol, MoF
5	. Limited number	5.1	Produce well-trained and educated			
	of vocational institutional support	5.1.1	population dividend Increase rural, regional-centric vocational and	5 to 10 years	MoEd	MoYS, DUDBC,
	одррого	5.1.2	skill development training institutes Develop ward level youth networks, information center and sport facilities to engage youth and children			MoF
		5.1.3	Increase youth' access to health-care facilities, and ensure sexual reproductive health rights			
6	Existing policies for old aged population	6.1	Formulate right-based policy framework to ensure old aged population's right to dignified living			
	predominantly welfare-based	6.1.1 6.1.2	Revise, reform existing policies to incorporate basic rights of the old aged population: rights to social safety, information, education, decent livelihood opportunity and participation in policy making and political life Incorporate/activate mechanism (e.g., help desks) for effective implementation of right-	< 5 years	MoWCSW	MoH, MoICT
		6.1.3	based provisions in existing policies at all level of governance Devise mechanism for effective advocacy on the concerns of old aged population using media and advocacy groups			

	Issues		Objectives/ Activities	Time Frame	Lead Agencies	Supporting Agencies*
		6.1.4	Formulate specific national policy on gerontology and geriatrics			
7.	Limited welfare provisions for	7.1	Secure social, economic and psychological welfare for old aged population			
	increasing old aged population	7.1.1	Prepare disaggregated data on available facilities and services for the old aged population	5 to 10 years	MoWCSW	MoUD/DUDBC, Mol
		7.1.2	Build old aged homes, and expand geriatric wards			
		7.1.3	Mobilize and implement Health Facilities Programme Services Guidelines, 2012 to extend medical facilities			
		7.1.4	Introduce livelihood support programs to old aged population			
		7.1.5 7.1.6	Introduce identification mechanism (e.g., smart card) to distribute old aged allowance Integrate safety concerns of the old aged			
			people in disaster and conflict management policies and plans			
		7.1.7 7.1.8	Promote old age friendly walkways, resting/waiting place, and transport system Provide concession on public transport and			
L			health care services			
8.	Limited role and	8.1	Ensure GESI in the development process			
	participation of women in urban development	8.1.1	Integrate GESI policies with Gender Responsive Budget Preparation Guidelines, 2012	< 5years	MOWCSW	MoUD/DUDBC, NWC, MoI
	affairs and decision-making	8.1.2	Prepare GESI disaggregate data and uniform monitoring system in sectoral agencies			
	process	8.1.3	Mainstream GESI Operational Guidelines, 2013 to include real participation of women in urban planning and development at plan and project levels			
		8.1.4	Internalize GESI goals in operational policies in government sectoral agencies, development partners and NGOs			
		8.1.5	Amend gender discriminatory acts and implement gender-friendly acts			
		8.1.6	Ensure number of girl students in schools and colleges, and increase literacy rate of women (including excluded and disadvantaged groups as well)			

^{*}Besides development partners.

Acronyms: DUDBC: Department of Urban Development and Building Construction; GESI: Gender equality and social inclusion; LSGA: Local Self-Governance Act; MoA: Ministry of Agriculture; MoEd: Ministry of Education; MoF: Ministry of Finance; MoFALD: Ministry of Federal Affairs and Local Development; MoH: Ministry of Health; MoI: Ministry of Industry; MoICT: Ministry of Information and Communication Technology; MoPE: ministry of Population and Environment; MoPIT: Ministry of Infrastructure and Transport; MoUD: Ministry of Urban Development; MoWCSW: Ministry of Women, Children and Social Welfare; MoYS: Ministry of Youth and Sports; NGOs; NPC: National Planning Commission; NUDS: National Urban Development Strategy; NUP: National Urban Policy; NWC: National Women Commission; PWD: Person with disability; TDC: Town Development Committee.

II. Land and Urban Planning

	Issues		Objectives/ Activities	Time Frame	Lead Agencies	Supporting Agencies*
1.	growth with inadequate infrastructure	1.1	Integrate infrastructure development/ extension into spatial planning ensuring sufficient investment in basic services like water supply, sanitation and housing			
	and services in both emerging and established urban areas including Kathmandu Valley, the capital region	1.1.1	Review, refine and adopt municipal planning process based on a comprehensive strategic spatial development framework including: • Hierarchy of plans from structure plans at sub-regional level to physical development plans at municipal level and local area plans • Integration of sector municipal-level plans (e.g., MTMPs) into municipal plans • Identification of needs-based infrastructure projects with clear investment plans and timelines	< 5 years	MoUD	MoFALD, MoPIT, MoLRM
		1.1.2	Develop and expand basic urban services delivery projects. Planned initiative includes: Intensive Urban Development Program in all municipalities	< 10 years	MoUD	MoFALD, municipalities/ TDCs
		1.1.3	Delineate Urbanization Promotion Area and Urbanization Restriction Area in new municipalities/towns	< 5 years	Municipalities	MoUD, MoFALD, TDCs, MoLRM
		1.1.4	Promote PPP and private sector investment in the overall urban development sector (including social housing, infrastructure development, new towns development)	< 2 years (Policy environment)	NPC	MoUD, MoF, FNCCI
		1.2	Expand economic activities beyond Kathmandu Valley			
		1.2.1	Continue and further expand "Secondary Cities" development programs outside Kathmandu Valley incorporating new municipalities and emerging urban areas. Planned initiative includes: Integrated urban development planning in new municipalities	< 5 years (Planning and design)	MoUD	MoFALD, Partner municipalities/ TDCs
		1.2.2	Expand and integrate industrial estates outside Kathmandu Valley	< 5 years (initiate)	Mol	
		1.2.3	Launch one mega-scale land pooling project and Special Economic Zone in each province	< 5 years	MoUD	MoFALD, MoLRM, Mol
		1.3	Regulate urban development and safeguard cultural heritage			
		1.3.1	Preserve and revitalize traditional settlements, built environment, and both tangible and intangible heritage through appropriate building bye-laws, local area plans, cultural policies, and incentives to the locals	< 5 years (Planning and design)	MoUD	MoCTCA, MoFALD, municipalities
2.		2.1	Guide and regulate urbanization process			M 5M D:-
	urban and regional development due	2.1.1	Finalize National Urban Development Plan	< 2 years	MoUD	MoFALD, MoPIT, MoLRM, MoWSS

Issues		Objectives/ Activities	Time Frame	Lead Agencies	Supporting Agencies*
to rapid urbanization	2.1.2	Formulate regional development strategy in the context of political transition to federal system Develop planned cities at strategic locations for regional development in coherence with their comparative advantages. Planned initiatives include development of: • 10 modern cities along the Pushpa Lal (Mid-Hill) Highway • 10 modern cities along the Hulaki	< 2 years	NPC MoUD	Sectoral ministries MoFALD, MoPIT, MoLRM, MoWSS, MoF, FNCCI
	2.1.4	 (Postal) Highway Satellite city in Kathmandu Valley 10 Smart Cities Enhance economic competitiveness of 50 cities under One City One Identity concept Regulate urban growth following the concept	5-20 years	MoUD	MoFALD,
		of metropolitan planning. Planned initiatives include detailed study and master plan of three metropolitan areas in each province	J-20 years	UOOD	Municipalities
	2.2	Link economic, commercial and touristic centers in all provinces and district headquarters through road- and railway connectivity			
	2.2.1	Develop and extend road connectivity. Planned initiatives include: Kathmandu- Nijagadh Fast Track; Hulaki Road; Pushpalal (Mid-hill) Highway; Madan Bhandari Highway; Dharan-Chatara-Gaighat-Katari-Sindhulibajar-Hetauda road; Ghalchhi-Trisuli-Mailung- Syaprubesi-Rasuagadi road; Khadbari-Kimathanka track of Dhankuta- Kimathaka road (under Koshi corridor); Ridi- Baglung-Beni-Jomsom-Korala road under Kali Gandaki Corridor; Simikot-Hilsa road; Roads connecting all Tarai-Madhes district headquarters to East West Highway; Manang-Mustang-Dolpa-Jumla road; Greater Lumbini Ring Road; Golden Mount Everest Ring Road; Kathmandu Outer Ring Road; Butwal-Tansen-Pokhara; Kohalpur-Surkhet; Pokhara-Kushma-Beni; Mahakali Corridor (Bramhadev-Jhulaghat-Darchula-Tinkar); Bheri Corridor (Jagarkot-Dunai-Marim-Tinje Dho); Mechi Corridor; Seti Highway; Damak Ring Road; Highway along west bank of Trishuli river (Narayangadh-Trishuli section); Electoral Constituency roads	5 - 10 years	MoPIT	MoUD, MoFALD
	2.2.2	Develop and expand railway connectivity. Planning initiatives include: East West electrical railways; Rasuwagadhi-Kathmandu- Pokhara-Lumbini railway; Baradibas- Simara railway; Kathmandu Valley metro railway	5- 20 years	MoPIT	
	2.3	Create economic opportunities in different parts of the country			

	Issues		Objectives/ Activities	Time Frame	Lead Agencies	Supporting Agencies*
		2.3.1	Implement "One Province One Industrial Estate" policy to establish modern industrial estates	5-10 years	Mol	
		2.4	Ensure that the sub-national plans and programs are spatially coordinated and coherent			
		2.4.1	Prepare comprehensive urban and territorial physical development plans at provincial level addressing functional hierarchy of settlements	5-10 years	MoUD	MoFALD, MoLRM
3.	Unregulated,	3.1	Implement zoning			
	informal, haphazard and substandard	3.1.1	Prepare zoning maps for compatible and restricted uses of land including separate zones for high-rise buildings	< 5 years	MoUD	MoFALD
	fragmentation of private lands coupled with hindrances for formal land development	3.1.2	Discourage construction of buildings and roads on the riverside through building byelaws and allocation of sufficient land for riverfront development including parks and open space	< 5 years	MoUD	MoST, MoFALD
	uevelopilielit	3.2	Transform unregulated land market into more rational and scientific system			
		3.2.1	Formulate and set minimum standards for urban infrastructure and services	< 5 years	MoUD	MoFALD, MoLRM,
		3.2.2	Launch land development schemes like land pooling and GLD under PPP			Municipalities
		3.2.3	Provide legal basis for periodic revision on land readjustment			
		3.3	Discourage formation and growth of informal settlements, addressing underlying causes as well			
		3.3.1	Develop organized settlements targeting communities vulnerable to natural risks, and backward districts in terms of human development	< 5 years	MoUD	MoFALD, MoLRM
		3.3.2	Form Organized Settlement Commission to control encroachment of public land and Trust, and to resolve problem of unmanaged settlement and squatter	< 2 years	ОРМСМ	MoLRM, MoUD, MoFALD
		3.4	Provide universal access to safe, inclusive and accessible, green and public spaces, in particular for women and children, older persons and persons with disabilities			
		3.4.1	Document and recover existing and encroached public spaces in all municipalities	5-10 years	MoFALD, MoLRM	MoUD
		3.4.2	Ensure accessibility to green (open) and public spaces for all citizens	5-10 years	Municipalities	MoUD
4.	Urban sprawl	4.1	Encourage infill development			
	due to delayed development of land parcels	4.1.1	Develop land development model (based on land pooling and GLD experiences) to suit site-specific conditions in urban areas to exert development pressure on vacant lots	< 5 years	MoUD	MoFALD, MoLRM
		4.1.2	Bring vacant lots into alternate uses such as parking lots, urban agriculture or multi-			

	Issues		Objectives/ Activities	Time Frame	Lead Agencies	Supporting Agencies*
			purpose open space in consultation with the landowners			
		4.2	Discourage price speculation			
		4.2.1	Impose vacant land tax for prolonged non-use of land or property therein	< 5 years	Municipalities	MoFALD
5.	Haphazard fragmentation	5.1	Discourage premature conversion of farmlands to urban use			
	and premature urban conversion	5.1.1	Formulate Act to support Land Use Policy, 2072 BS	< 2 years	OPMCM	MoLRM, MoUD, MoFALD
	of private farmlands	5.1.2	Provide incentives and technical support to preserve and utilize fertile farmlands	< 5 years	MoAD	MoUD, MoFALD, MoLRM
6.	Lack of integrated land	6.1	Consolidate services like transport and infrastructure with land use plans			
	use planning linking land use with mobility	6.1.1	Review and amend existing bye-laws and programs in coherence with transport planning	< 5 years	MoUD	MoPIT, MoFALD
	with mobility	6.2	Promote mixed-use, high density settlements catered by efficient public transport system			
		6.2.1	Formulate urban transport policies and regulations	< 5 years	MoPIT	MoUD, MoFALD
		6.2.2	Prepare guidelines for transit-oriented development	< 5 years	MoUD, MoPIT	MoFALD
		6.3	Promote non-motorized mode of transport			
		6.3.1	Design and construct cycle tracks, pedestrian lanes and walkways for persons with disability, senior citizens and children	< 5 years	MoPIT	MoUD, MoFALD, MoWCSW
		6.3.2	Enforce vehicle taxes, congestion tax and parking cost to de-incentivize automobile use	< 5 years	MoPIT, MoF	MoUD, MoFALD
		6.3.3	Encourage cycling and walking, and design pedestrian friendly streets	< 5 years	MoUD, MoPIT	MoFALD
7.	Insufficient technical human and non-human	7.1	Increase number and strengthen capability of municipal technical staff coherent with the size of municipalities			
	resources in municipal offices	7.1.1	Review and refine organizational structure of municipalities as per their categorization	< 5 years	MoFALD	MOGA
		7.1.2	Adopt e-governance	< 5 years	MoFALD, MoUD	Municipalities
		7.2	Develop well-equipped office space at municipal and ward levels			
		7.2.1	Build and upgrade municipal office in all municipalities with modern amenities	5-10 years	MoUD	MoFALD, municipalities
		7.2.2	Build well-equipped office space at ward-level in each municipality with online networking with the corresponding municipal office	5-10 years	MoFALD, municipalities	MoUD

^{*}Besides development partners.

Acronyms: DOA: Department of Archaeology; DUDBC: Department of Urban Development and Building Construction; FNCCI: Federation of Nepalese Chamber of Commerce and Industry; GLD: Guided land development; KVDA: Kathmandu Valley Development Authority; MoFALD: Ministry of Federal Affairs and Local Development; MoGA: Ministry of General Administration; MoI: Ministry of Industry; MoLRM: Ministry of Land Reform and Management; MoPIT: Ministry of Physical Infrastructure and Transport; MoST: Ministry of Science and Technology; MoUD: Ministry of Urban Development; MTMP: Municipal Transport Master Plan; MoWCSW: Ministry of Women, Children and Social Welfare; MoWSS: Ministry of Water Supply and Sanitation; PPP: Public-private partnership; TDC: Town Development Committee.

III. Environment and Urbanization

	Issues		Objectives/ Activities	Time Frame	Lead Agencies	Supporting Agencies*
1.	Increase in climate change risks in human	1.1	Implement national and international commitments of Nepal on climate change including UNFCCC and SDGs commitments			
	settlements	1.1.1	Review and formulate policies, plans and programs at national and local levels to implement the commitments	< 5 years	MoUD	MoPE, MoFALD
		1.1.2	Strengthen the institutional capacities of local bodies	5-10 years	MoFALD	MoUD, MoPE
		1.1.3	Implement and monitor progress on national and international commitments	5-20 years	MoPE	MoFALD, MoUD
		1.2	Enhance participation and ownership of stakeholders and create awareness on climate change risks			
		1.2.1	Promote R&D on climate change linkages on settlements involving the academic and other organizations	5-20 years	Academic and research institutes	MoFALD, MoPE, MoPE, MoUD
		1.2.2	Develop IEC materials and training packages, and carry out various awareness activities	< 10 years	MoUD	Mofald, Mope
		1.3	Integrate climate change adaptation in overall development policies and strategies			
		1.3.1	Integrate climate change adaptation in urban planning and development, and contribute to formulate and implement National Adaptation Plan (NAP) with focus on urban settlements and infrastructure	< 5 years	MoUD	MoPE, MoFALD, MoLRM, MoPIT
		1.3.2	Plan and develop ecologically sustainable and resilient cities	5 -20 years	MoUD	MoFALD
		1.3.3	Implement Urban Environment Management Guidelines and Planning Norms and Standards focusing on agriculture, water resources, and infrastructure	< 5 years	MoUD	MoFALD, MoPE, MoWSS, MoA
		1.3.4	Implement urban component of NAPA and LAPA	Continuous	Local bodies	MoFALD
		1.3.5	Formulate and implement Low Carbon Economic Development Strategy in cities including activities focusing on sustainable transport, green building and renewable energy	Continuous	MoUD	MoFALD, local bodies, MoWSS, MoPIT, AEPC
2.	Increase in disaster	2.1	Integrate DRR in urban planning and development			
	vulnerability in human settlements	2.1.1	Review and formulate policies on DRR strategies in urban planning and development	< 5 years	МоНА	MoFALD, MoUD, local bodies
		2.1.2	Carry out multi-hazard vulnerability assessments and adaptive strategies in cities in different ecological regions	5-20 years	MoUD	MoFALD, MoPE

Issues		Objectives/ Activities	Time Frame	Lead Agencies	Supporting Agencies*
	2.1.3	Formulate and Implement risk sensitive land use plan	Continuous	Local bodies, KVDA	MoFALD, MoUD, MoHA
	2.1.4	Implement the long term Disaster Risk Reduction Action Plan building on the National Strategy for Disaster Risk Management	5-20 years	МоНА	MoFALD
	2.1.5	Formulate and implement policies to control encroachment of water ways	<5 years	Local bodies	MoFALD, MoWSS, MoHA, MoPIT
	2.1.6	Develop strategies for creating financial opportunities helping in reducing risk	5-10 years	MoF	
	2.1.7	Formulate strategies to enable households, communities, institutions and states to resist, absorb, accommodate to and recover from the effects of a hazard, including shocks or latent stresses in a timely and efficient manner	< 5years	MoUD	MoFALD
	2.1.8	Develop strategies for building disaster resilience in communities through building cohesion and protection of socio cultural practices leading to community bonding	< 5years	MoUD	MoFALD
	2.1.9	Develop strategies incorporate indigenous knowledge and traditional construction practices in urban development initiatives	< 5years	MoUD	MoFALD
	2.1.10	Develop strategies to build awareness and capability of the community and civic bodies based on volunteerism to reduce vulnerability	< 5years	MoUD	MoFALD
	2.1.11	Formulate strategies to create disaster resilient infrastructure	<5 years	MoUD	MoFALD
	2.2	Ensure timely and effective local disaster response			
	2.2.1	Review and implement the post disaster recovery framework and integrate effective principles in post disaster recovery process	< 5years	МоНА	MoFALD
	2.2.2	Develop efficient mechanism to address immediate needs of the communities in case of disaster	<5 years	MoUD	MoFALD
	2.2.3	Strengthen the district development offices/local bodies/communities	<5 years	MoUD	MoFALD
	2.3	Enhance preparedness for effective response			
	2.3.1	Implement the National Strategy for Disaster Risk Management in Nepal, 2008	5-10 years	MoUD	MoFALD
	2.3.2	Implement National Plan of Action for Safer Building Construction	5-10 years	MoUD	MoFALD
	2.3.3	Implement Disaster Preparedness and Response Planning, 2011	5-10 years	MoUD	MoFALD
	2.3.4	Formulate and Strengthen the committees to enhance preparedness for effective response	5-10 years	Municipalities	MoFALD

	Issues		Objectives/ Activities	Time Frame	Lead Agencies	Supporting Agencies*
		2.3.5	Enhance preparedness through establishing emergency water facilities, stockpiling essential items in crucial places and first aid	Continuous	Municipalities	MoFALD
		2.3.6	Enhance preparedness and management by promoting and preserving safer zones like urban open spaces and buildings for effective humanitarian response	5-10 years	MoUD	MoFALD
		2.3.7	Increase public awareness and public education on disaster risk reduction by focusing on campaigns, participatory learning, informal education and formal school-based interventions	5-10 years	МоНА	MoUD, MoFALD
1	Rise in the number of private vehicles,	3.1	Review and implement policies and regulations to discourage motorized vehicles and promote public transport			
i	nadequate and nefficient public ransport	3.1.1	Provide incentives for public transport and discourage private motorized transport	< 5 years	MoF	MoPIT
f	acilities and growing traffic	3.1.2	Integrate transport planning with land use and density	< 5 years	MoUD	MoPIT
	congestion	3.1.3	Review, formulate and implement the existing policies and regulations	< 5 years	MoPIT	MoUD, MoFALD
		3.2	Promote and enhance effective traffic management			
		3.2.1	Identify roads of different hierarchy based on traffic volume within urban limits	< 5 years	MoPIT	MoUD, MoFALD
		3.2.2	Implement intelligent traffic management system	5 -10 years	MoPIT	MoUD, MoFALD
		3.2.3	Provide traffic signals in road junctions and other areas for effective traffic management	5 -10 years	MoPIT	MoUD, MoFALD
		3.2.4	Enhance and upgrade road conditions and walkways to provide safety and reduce congestion	5 -10 years	MoPIT	MoUD, MoFALD
		3.2.5	Implement effective parking management systems including on-site parking control systems	5 -10 years	MoPIT	MoUD, MoFALD
		3.2.6	Implement Nepal Road Safety Action Plan (2013-2020)	5 -10 years	MoPIT	MoUD, MoFALD
		3.2.7	Promote public awareness on traffic rules and regulations and safety issues	5 -10 years	MoPIT	MoUD, MoFALD
		3.2.8	Strengthen institutional capacities for effective traffic management	5 -10 years	MoPIT	MoUD, MoFALD
		3.3	Promote public transport			
		3.3.1	Promote Bus Rapid Transit in the primary and secondary routes	5 -10 years	MoPIT	MoUD, MoFALD
		3.3.2	Classify public transport routes across the Valley and other areas of the country and prescribe the standard of vehicles plying the classified routes	5 -10 years	MoPIT	Moud, Mofald

Issues		Objectives/ Activities	Time Frame	Lead Agencies	Supporting Agencies*
	3.3.3	Improve existing public transport through provision of high capacity public vehicles and people centric design	5 -10 years	MoPIT	MoUD, MoFALD
	3.3.4	Promote research on sustainable mass transit system feasible in Nepal's context	5 -10 years	MoPIT	MoUD, MoFALD, academia
	3.4	Promote non-motorized transport and car free zones in urban areas			
	3.4.1	Formulate and implement strategies for pedestrianizing the city core areas including heritage zones and other feasible areas	< 5 years	MoCTCA	MoFALD
	3.4.2	Implement the "car free zones" in the dense core areas of the cities	< 5 years	MoPIT	MoFALD
	3.4.3	Enhance alternative transport modalities like cycling and walking; provide enabling infrastructure to include PWDs	5 -10 years	MoPIT	MoUD, MoFALD
4. Deteriorating air quality in the cities	4.1	Implement existing policies and formulation of additional policies on air quality management			
	4.1.1	Enforce existing vehicle emission standards	< 5 years	MoPIT	MoPE
	4.1.2	Implement pollution tax and other regulations for regulating the polluting industries	< 5 years	MoF	MoPE
	4.1.3	Provide innovative mechanism for incentives like smoke-free urban areas	< 5 years	MoPE	MoFALD
	4.1.4	Review, formulate and implement policies on reducing domestic air pollution	< 5 years	MoPE	MoFALD
	4.1.5	Implement the Solid Waste Management Act, 2011 for controlling air pollution from open dumping of solid waste	< 5 years	MoPE	MoFALD
	4.1.6	Relocate polluting industries towards the outskirts of the municipal boundaries	< 5 years	Mol	МоНА, МоРЕ
	4.1.7	Review, formulate and implement policies on reducing air pollution due to generators and road dust, among others	< 5 years	MoPE	
	4.1.8	Review, update and implement Urban Environment Management Guidelines at ward level in all municipalities	< 5 years	Municipalities	MoPE, MoUD, MoFALD
	4.2	Monitor increase in air pollution			
	4.2.1	Install air quality monitoring mechanisms in different places in urban areas	< 5 years	MoPE	MoFALD, local bodies, academia
	4.2.2	Disseminate the monitoring results and use findings for policy and planning	< 5 years	MoPE	MoFALD

Acronyms: AEPC: Alternative Energy Promotion Center; DRR: Disaster risk reduction; KVDA: Kathmandu Valley Development Authority; LAPA: Local Adaptation Plans of Action; MoCTCA: Ministry of Culture, Tourism and Civil Aviation; MoF: Ministry of Finance; MoFALD; Ministry of Federal Affairs and Local Development; MoHA: Ministry of Home Affairs; MoI: Ministry of Industry; MoPE: Ministry of Population and Environment; MoPIT: Ministry of Physical Infrastructure and Transport; MoUD: Ministry of Urban Development; MoWSS: Ministry of Water Supply and Sanitation; NAPA: National Adaptation Programme of Action; PWD: person with disability; SDG: Sustainable Development Goal; UNFCCC: Sustainable Development Goal

IV. Urban Governance and Legislation

	Issues		Objectives/ Activities	Time	Lead	Supporting
				Frame	Agencies	Agencies*
1.	Restructuring of local bodies in line with the	1.1	Enact new acts and/or improve existing legal framework to avoid conflicts of responsibilities and roles among various authorities			
	Constitution of Nepal, 2015	1.1.1	Articulate functions and territorial jurisdictions of central government and local bodies for better coordination	<5 years	MoFALD	MoL
		1.2	Build adequate technical human resource municipalities to undertake development projects			
		1.2.1	Strengthen municipalities with adequate manpower, logistics and finance	<5 years	MoFALD	MoUD
2.	Central dominance in	2.1	Ensure inclusive public participation in planning process			
	decision-making process	2.1.1	Institutionalize public hearing, public audit and social audit for social accountability	<5 years	MoFALD	MoUD
		2.1.2	Increase capacity building programs and trainings to empower local people Promote the role of private sector and CBOs and build			
		2.1.3	partnership at local levels leading to integrated and collaborative action on sustainable and inclusive urban development			
		2.1.4	Design and implement policy framework to ensure inclusive participation			
		2.2	Ensure good local governance			
		2.2.1 2.2.2	Make citizen charter effective to map governance Involve CBOs, youth forums, women forums in the planning process	<5 years	MoFALD	MoUD
		2.2.3	Create online portal system and organize weekly hearings to inform locals or interact with them			
		2.2.4 2.2.5	Transform MCPM system into result-based system Initiate smart delivery of services using ICT including e- BPS, street addressing system			
3.	Social exclusion in the access to	3.1	Ensure gender equality and social inclusion in the delivery of urban services			
	urban services	3.1.1	Amend existing urban planning laws and legal procedures to make service inclusive	<5 years	MoFALD	MoUD
		3.2	Ensure urban safety and security from disasters and crimes			
		3.2.1 3.2.2	Prepare and implement urban safety and security plans Mobilize TLO to increase communal cohesiveness	<5 years	MoFALD	MoUD
4.	Settlement policy at the central level	4.1	Devise a coordination mechanism between federal states in liaison with the central body, state authorities and local bodies			
		4.1.1 4.1.2	Prepare framework for housing policies for each province Prepare policies to direct loans and grants in each province for housing and settlement development	<5 years	MoFALD	MoUD, MoL
		4.1.3	Establish urban development authorities			

^{*}Besides development partners.

Acronyms: CBO: community-based organization; DUDBC: Department of Urban Development and Building Construction; e-BPS: Electronic building permit system; MCPM: Minimum Conditions and Performance Measures; MoF: Ministry of Finance; MoFALD: Ministry of Federal Affairs and Local Development; MoL: Ministry of Law, MoUD: Ministry of Urban Development; TDC: Town Development Committee, TLO: Tole Lane Organization.

V. Urban Economy

	Issues		Objectives/ Activities	Time Frame	Lead Agencies	Supporting Agencies*
1.	Weakening of internal revenue generation by	1.1	Reduce dependency on central grant, and identify and implement innovative approach to increase internal revenue generation			
	municipalities limiting their capacity to increased urban financing	1.1.1	Identify policy hindrances to increase internal revenue, and design principles of local taxation involving local authorities, citizens and businesses Design framework for local government finance for optimal revenue composition, local taxes and setting local taxes.	5 to 10 years	Local bodies	MoFALD, MoF, MoLRM
		1.1.3	optimal non-tax income Find out alternative to LDF (big municipal revenue contributor abolished in FY 2007/08)			
		1.1.4	Promote IPT in municipalities through improved market-based valuation system and technical capacity building			
		1.1.5 1.1.6	Improve cadastral information system to increase immovable property tax system Develop land information system to increase tax			
		1.1.7	base Promote equitable tax and non-tax revenues			
		1.1.8 1.1.9	Increase share of unconditional grants to local bodies Introduce value capture tax to increase OSR			
2.	Weak institutional	2.1	Improve institutional capacity for project management			
	capacity, limited knowledge in project design	2.1.1	Implement programs targeted to human resource and skill development	<5 years	Local bodies	MoUD, MoF, MoPIT
	and management	2.1.2	Implement programs targeted at improving accounting system Implement programs targeted to inventory and			
		2.1.4	management of municipal assets Classify the level of projects and designate the rights and duties to different level of government			
		2.1.5	(e.g., effective use of 'Planning Norms and Standards, 2015 prepared by MoUD) Review role of TDF so as to focus on increasing municipal technical capacity and to increase TDF's financial management efficiency			
3.	Weak bottoms up approach in	3.1	Ensure increased participatory prioritization of infrastructure projects for multiplier effects			
	prioritizing the infrastructure investment and	3.1.1 3.1.2	Devise mechanisms for increased participatory investment program formulation and prioritization Identify programs suitable for public private	<5 years	Local bodies	MoFALD, MoUD, MoPIT,
	financing	3.1.3	partnership Reform policies to increase the private sector participation in infrastructure development			academia
4.	Arbitrary and competing	4.1	Ensure effective demand for the central grant	_		
	funding/ allocation of central grants	4.1.1	Redesign the grant system to cater to effective demand of the municipality	<5 years	MoFALD, MoUD	Local bodies, NPC

	Issues		Objectives/ Activities	Time Frame	Lead Agencies	Supporting Agencies*
		4.1.2 4.1.3	Identify the priority based revenue generating infrastructure development projects Increase the capacity of TDF to diversify investment options			
5.	Limited	5.1	Ensure integrated municipal development plan			
	integration between municipal spatial planning and revenue generation strategy	5.1.1 5.1.2	Emphasize on projects/programs that integrate PEDP and MSIP with local revenue generation strategies/planning Formulate/revise policies to ensure equitable revenue generation planning according to the land uses and maximization of opportunity cost	<5 years	Local bodies	MoUD, MoFALD, MoPIT
6.	Weak formal housing finance	6.1	Ensure easy and affordable housing finance to perfect existing formal land market			
	•	6.1.1 6.1.2 6.1.3 6.1.4	Identify housing sector as productive sector Formulate policy incentives for banking sector to increase affordable & innovative finance for both developers and buyers alike Integrate formal and informal housing finance in urban economy Initiate urban land banking in new municipalities	5 to 10 years	MoF	Nepal Rastra Bank, MoUD, Local bodies
7.		7.1	Ensure increased participation of private			
	policy issues	7.1.2. 7.1.3. 7.1.4. 7.1.5.	Devise operational policies to correct and perfect the formal land market Devise policy mechanism for ensuring the private investment Improve the existing cadastral information system Establish Land Information System Implement one window policy for land and housing development permission Formulate policy to discourage the land speculation and excess holdings through fiscal tools (vacant land tax) Provide hassle free access to land Formulate policy for co-operative finance system for housing development and disposal Prepare land pooling manual for landowner-cooperative finance in urban land development Implement site and services scheme for targeted urban poor Increase private sectors participation in rental housing development for urban poor and lowincome groups Introduce land sharing/infrastructure benefits sharing for upgrading informal settlements	<5 years	MoUD	MOLRM, MoF, Cadastral Department, Office of Land Revenue, FNCCI
8.		8.1	Prepare comprehensive LED policy for			
	dedicated policy for LED	8.1.1 8.1.2	municipalities Identify the 'lead economic sector' of the municipality/city Build policy support for local investment climate	<5 years	MoFALD	DOI, MoF, MoUD, MoA,
		J	p subpost to took introdution office			

	Issues		Objectives/ Activities	Time Frame	Lead Agencies	Supporting Agencies*
		8.1.3 8.1.4 8.1.5 8.1.6 8.1.7	Identify programs aimed at supporting medium and small size enterprises Formulate policies for clustering of enterprises with common service and corporate infrastructure Formulate policies to develop local capital market Launch economic and productive skill development programs Integrate LED with rural-urban linkage			MoCTCA, Local bodies
9.	Lack of area based local	9.1	Integrate LED policy with municipal spatial planning			
	economic growth	9.1.1 9.1.2 9.1.3	Integrate municipal planning with LED policy Develop Special Area Development programs (e.g., SEZ) Integrate the need of informal economic agents in municipal planning	<5 years	Local bodies	MoUD, MoFALD, MoPIT
10.	Limited integration of	10.1	Integrate informal economy with the national economy			
	informal economy in the national GDP	10.1.2	Recognize and integrate informal sector of economy in LED Policy Design capacity building training center for informal sector workers. Recognizing the certain disadvantaged groups through LED Policy	<5 years	MoFALD	Mol, NPC
11.	Lack of employment	11.1	Create decent jobs through effective LED policy and its implementation			
	opportunity, poverty and low- income level, and inadequate investment in productive sector and infrastructure	11.1.2 11.1.3	Increase investments in lead sector of economy Mobilize Youth and Small Entrepreneur Self Employment Fund Promotion of urban farming for increased employment and urban food sufficiency Invest in market development and financial literacy	<5 years	Local bodies	MoYS, MoI, MoA, FNCCI
	projects					
12.	Inadequate policy support	12.1	Formulate adequate policies for integration and to unleash the existing economic potential			
	for integration and inadequate exploitation of comparative advantages of urban areas	12.1.1 12.1.2 12.1.3	Formulate/enhance policy screening tool to assess the integration at policy, planning process and implementation, program and project levels Facilitate local/regional authorities to identify local and regional comparative advantages through supportive policies Develop projects in line with comparative advantages	<5 years	NPC	MoF, MoFALD, MoUD

^{*}Besides development partners.

Acronyms: FY: Fiscal year; IPT: Integrated property tax; LDF: Local development fund; LED: Local economic development; MoFALD: Ministry of Federal Affairs and Local Development; MoH: Ministry of Health; MoI: Ministry of Industry; MoLRM: Ministry of Land Reform and Management; MoUD: Ministry of Urban Development; MoYS: Ministry of Youth and Sports; MSIP: Multi-sectoral Investment Plan; NPC: National Planning Commission; NWC: National Women Commission; PEDP: Physical and Environmental Development Plan; SEZ: Special economic zone; TDC: Town Development Fund.

VI. Housing and Basic Services

	Issues		Objectives/ Activities	Time Frame	Leading Agencies	Supporting Agencies*
1.	Increasing demand of housing due to rise in urban	1.1.	Review and develop relevant policy framework for promoting affordable safe, inclusive and sustainable housing development			
	population, fragmentation of families, and	1.1.1	Review, formulate, update and monitor housing standards and regulations	< 5 years	MoUD	MoFALD, MOLRM
	lack of supply of affordable and safe houses	1.1.2	Review and develop relevant incentives and facility packages to encourage private sectors in development of affordable, safe, inclusive and sustainable housing	< 5 years	MoUD	MoFALD, MoLRM, MoF
		1.1.3	Review and update housing policies based on participatory planning and the principles of social inclusion and participation, economic effectiveness, environmental protection and cultural adequacy	< 5 years	MoUD	MoFALD
		1.1.4	Review policies, implement and supervise safety compliance in the housing construction sector	< 5 years	MoUD	MoFALD
		1.1.5	Prepare guidelines for retrofitting private and public buildings and enhance technical capacity of municipalities to provide retrofitting services	< 5 years	MoUD	MoF
		1.2.	Increase access to affordable housing: Provide safe, adequate affordable and environment-friendly housing by developing planned settlements			
		1.2.1	Strengthen and improve access to housing finance and effectively mobilize the financial resources necessary for the development of housing	< 5 years	MoF	MoFALD, MoUD
		1.2.2	Provide technical support for safer building construction practices at household level	< 5 years	MoUD	MoFALD
		1.2.3	Monitor functional and structural changes in buildings to ensure compliance to Bye-laws	< 5 years	MoUD	MoFALD
		1.2.4	Provide incentives to the private sector/developers to designate certain percent of the project for cost effective housing	< 5 years	MoUD	MoFALD
		1.2.5	Implement and enforce the updated bye-laws and building codes	< 5 years	MoUD	MoFALD
		1.3.	Promote wide range of alternative housing options			
		1.3.1	Promote social housing through public private partnership	Continuous	MoUD	MoFALD, MOCPA
		1.3.2	Promote cooperative housing	< 5 years	MoUD	MoFALD
		1.3.3	Provide other types of housing than private ownership like rental and other tenure options	< 5 years	MoUD	MoFALD, MOCPA
		1.3.4	Promote safe incremental housing options	< 5 years	MoUD	MoFALD
		1.3.5	Promote housing for urban poor	< 5 years	MoUD	MoFALD

	Issues		Objectives/ Activities	Time Frame	Leading Agencies	Supporting Agencies*
		1.3.6	Study feasibility of house pooling in core areas to ensure architectural integrity	< 5 years	MoUD	MoFALD
2.	Reconstruction and recovery of housing stock partially/fully damaged by the 2015 earthquakes and other disasters	2.1.	Carry out reconstruction and recovery works ensuring safer housing and resilient communities			
		2.1.1	Promote owner / community driven reconstruction approach using local materials and technology for the 2015 earthquakes	< 5 years	NRA	MoFALD, MoUD
		2.1.2	Conduct training programs specifically focused on retrofitting of various types of buildings for the construction workers	< 5 years	MoUD	MoFALD
		2.1.3	Promote involvement of private sector in reconstruction	< 5 years	Private sector	Local bodies, MoUD
3.	Destruction of traditional	3.1.	Carry out reconstruction and regeneration of traditional settlements			
	settlements	3.1.1	Prepare plan to guide reconstruction and regeneration of traditional settlements in line with traditional knowledge	< 5 years	MoUD	MoFALD, MoUD
		3.1.2	Involve locals in reconstruction and regeneration process, building sense of ownership	< 5 years	MoFALD	MoE
		3.1.3	Develop urban regeneration projects and cultural policies in line with the existing policies	< 5 years	MoUD	MoFALD, MoUD
		3.1.4	Prepare guidelines to safeguard intangible heritage that includes local cultural practices, traditional norms and skills	< 5 years	MoCTCA	MoFALD, MoUD
4.	Rise in informal settlements with minimal basic services	4.1.	Manage informal settlements through policy incentives and programs			
		4.1.1	Facilitate private sector for affordable rental housing through provision of incentives and affordable housing facilities	< 5 years	MoUD	MoFALD
		4.1.2	Prepare inventory map of public land and ensure its monitoring and protection to prevent further encroachment of land	< 5 years	MoUD	MoFALD
		4.1.3	Promote community led schemes for addressing management of informal settlements	< 10 years	MoUD	MoFALD
		4.1.4	Implement slums and informal settlement upgrading programs	< 20 years	Local bodies	MoUD, MoFALD
5.	Inadequate public and	5.1.	Increase investment in infrastructure and other basic services			
	private investments in infrastructure	5.1.1 5.1.2	Implement PPP for procuring and financing infrastructure and services in the country. Review the existing policies and regulations for account of PPP.	< 5 years	Local bodies	Related line ministries
		5.1.3	promotion of PPP Formulate and implement clear policy guidelines on PPP by the government.			
		5.1.4	Review the existing policies and formulate new policies to increase investment in infrastructure and other basic services			

Issues			Objectives/ Activities	Time Frame	Leading Agencies	Supporting Agencies*
		5.2.	Provide basic infrastructure services in all urban areas			
		5.2.1	Define standards and quality of basic infrastructure in urban and rural areas	5-20 years	MoWSS	MoFALD, MoF
		5.2.2	Implement efficient funding and financing mechanism for provision, upgrading and maintenance of infrastructure and services			
6. Access t drinking	water	6.1.	Protect and manage water resources in a sustainable way			
supply ir human settleme inadequa	ents	6.1.1	Delineate, protect and manage the water resources through policy and regulatory measures.	< 5 years	Local bodies	MoFALD, MoWSS
lack of e access t	quity in	6.1.2	Regulate the diversion of water from the river water sources through policy regulations			
supply		6.1.3	Promote rainwater harvesting and water recharging			
		6.1.4	Preparation of "source and settlement master plan" for water management			
		6.2.	Revive the traditional water supply system in the traditional settlements.			
		6.2.1	Make an inventory of the existing traditional water supply systems	< 5 years	MoWSS	MoFALD
		6.2.2	Protect the sources of traditional water spouts in urban areas			
		6.2.3 Revive the traditional water systems system including ponds, wells, etc.				
		6.2.4	Rehabilitate ponds through rainwater harvesting; use ponds for recharging groundwater wherever feasible			
		6.3.	Ensure provision of potable water supply to all			
		6.3.1	Install water treatment plants and monitoring system in communal spaces	< 5 years	MoWSS	MoFALD
		6.3.2	Test water samples periodically, and raise awareness on methods of rectifying quality of water			
		6.3.3	Proper management of operation and maintenance works related to water supply			
		6.3.4	Regulate the water supply by the water vendors			
		6.3.5	Promote decentralized water supply provision			
7. Househo with poo	r	7.1.	Improve access to sanitation and drainage facilities.			
access t		7.1.1	Implement the Open Defecation Free campaigns	< 5 years	MOWSS	MoFALD
drainage facilities	sanitation and drainage facilities and lack of equity to	7.1.2	Ensure operation of all existing treatment system and faecal sludge management and add new treatment systems	< 5 years	MoWSS	MoFALD
access		7.1.3	Promote construction of public toilets	5-20 years	MoWSS	MoFALD

Issues		Objectives/ Activities	Time Frame	Leading Agencies	Supporting Agencies*	
	7.2.	Promote sustainable waste water management.				
	7.2.1	Provide incentives to separate grey water and black water and encourage recycling and reuse of grey water at household level	< 5 years	MoWSS	MoFALD	
	7.2.2	Promote decentralized wastewater system like constructed wetlands, ecosan toilets etc. in periurban areas and reuse treated water for recharging rivers				
	7.2.3	Put mechanisms and legislation in place to segregate industrial and domestic sewerage waste				
8. Inefficient solid	8.1.	Promote sustainable solid waste practices.				
management	8.1.1	Launch solid waste management projects	< 5 years	MoFALD	Local bodies	
	8.1.2	Encourage/facilitate segregation of waste at household level				
	8.1.3	Promote the practice of 3R				
	8.1.4	Create a full-fledged operating model of 3R including composting at household level				
	8.1.5	Allocate proper sites for transfer stations and landfill sites				
	8.1.6	Manage transfer stations for waste processing as well, and manage landfill sites for resource recovery from waste				
9. Inadequate, unreliable and inefficient	9.1.	Promote reliable and sustainable energy through alternative sources of energy based on the available resources				
supply of energy	9.1.1	Develop incentives (price, installation) to promote solar energy for cooking and other domestic uses	< 5 years	MoEn	MoFALD	
	9.1.2	Promote energy efficient and passive design concepts				
	9.1.3	Prepare models and guidelines, and disseminate designs for energy efficient construction for all ecological regions				
	9.1.4	Conduct research on innovative, economic and environment friendly sources of energy (hydropower, solar energy, various forms of biomass energy, biogas and wind energy etc.)				
10. Inadequate and unreliable	10.1.	Increase road density and maintain road standards for intra-urban connectivity				
means of transport in urban regions	10.1.1.	Define the hierarchy of roads based on traffic volume within urban limits	< 5 years	MoPIT	MoFALD	
a. wall rogions	10.1.2.	Expand/upgrade roads to meet the standards				
	10.1.3.	Seek out alternative modes of transport – cycling. Make pedestrian and bicycle-friendly lanes with optimum design parameters				

Issues		Objectives/ Activities	Time Frame	Leading Agencies	Supporting Agencies*
	10.2.	Make the rural-urban connectivity efficient			
	10.2.1.	Research on the feasibility of BRT and MRT	< 5 years	MoPIT	MoFALD
11. Weak institutional	11.1.	Ensure reliable supply of basic infrastructure in all areas			
capacity to deliver infrastructure services and lack of	11.1.1.	Specify the nature of strategic investment in higher order/shared infrastructure and institutions responsible for its successful implementation	< 5 years	MoPIT	MoFALD
institutional coordination in	11.1.2.	Define committees and groups which will identify needs and types of infrastructure			
infrastructure planning and	11.1.3.	Identify shared infrastructure like shared landfill site, hospitals etc.			
development	11.2.	Designate different institutions responsible for different sectors			
	11.2.1.	Review and map institutional capacities and gaps in infrastructure services delivery	< 5 years	MoPIT	MoFALD
	11.2.2.	Formulate proposals and projects to fill the gap			

Acronyms: 3R: Reduce, reuse, recycle; BRT: bus rapid transit; HH: Household; MOCPA: Ministry of Cooperatives and Poverty Alleviation; MoCTCA: Ministry of Culture, Tourism and Civil Aviation; MoEn: Ministry of Energy; MoF: Ministry of Finance; MoFALD: Ministry of Federal Affairs and Local Development; MoLRM: Ministry of Land Reform and Management; MoUD: Ministry of Urban Development; MoWSS: Ministry of Water Supply and Sanitation; MRT: Mass rapid transit; NRA: National Reconstruction Authority; PPP: Public-private partnership.

Annex	C: IN	DICA	TOR	RS	

Indicators

S.N.	Main Indicators	Sub-indicators	1996	2006	2013
1	Percentage of people living in slums		67.3 (1995)	60.7 (2005)	54.3 (2014)
2	Percentage of urban population with access to adequate housing	Housing ownership (%): Owner Renter Rent free Others	78.54 15.74 4.36 1.37 (1995/96)	72 23.5 3.8 0.7 (2003/04)	69.2 26.5 3.9 0.4 (2010/11)
3	Percentage of people residing in urban areas with access to safe drinking water	Improved water source, urban (% of urban population with access)	95.2	92.9	91.3
4	Percentage of people residing in urban areas with access to adequate sanitation	Improved sanitation facilities, urban (% of urban population with access)	40.3	48.6	54.4
5	Percentage of people residing in urban areas with access to regular waste collection	Percentage of urban household with access to garbage disposal system	20.39 (1995/96)	45 (2003/04)	42.7 (2010/11)
6	Percentage of people residing in urban areas with access to clean domestic energy	Percentage of urban households using other fuels for cooking (Other fuels include electricity, bio- gas, coal/charcoal and other categories)	2.12 (1995/96)	3.9 (2003/04)	4.6 (2010/11)
7	Percentage of people residing in urban areas with access to public transport	No. of public transport vehicles (bus, microbus and tempo) registered in urban areas	603 (1995/96)	1654 (2005/06)	8103 (2015/16)
8	Level of effective decentralization for sustainable urban development measured by:				
8.1	Percentage of policies and legislation on urban issues in whose formulation local and regional governments participated from 1996 to the present		NA	NA	NA
8.2	Percentage share of both income and expenditure allocated to local and	Ratio of grant from central government to total internal income of local bodies	NA	7.06 (2010/11)	4.36 (2012/13) 4.42 (2013/14)
	regional governments from the national budget	Share of internal income to total income of local bodies	NA	12.41 (2010/11)	18.65 (2012/13) 18.45 (2013/14)
8.3	Percentage share of local authorities' expenditure	Ratio of actual total expenditure to total income	NA	1.03 (2010/11)	1.02 (2012/13) 1.11 (2013/14)
	financed from local revenue	Share of internal income to total expenditure		13.69 (2010/11)	22.53 (2012/13) 20.47 (2013/14)

S.N.	Main Indicators	Sub-indicators	1996	2006	2013
9	Percentage of city, regional and national authorities that have implemented urban policies supportive of local economic development and creation of decent jobs and livelihoods	Number of municipalities that have prepared periodic plans	NA	40	56
10	Percentage of city and regional authorities that have adopted or implemented urban safety and security policies or strategies	Number of municipalities that have prepared Local Disaster Risk Management Plan	-	-	54
11	Percentage of city and regional authorities that have implemented plans and designs for sustainable and resilient cities that are inclusive and respond to urban population growth adequately	Number of municipalities that have prepared periodic plans	NA	40	56
		Number of municipalities that have prepared Municipal Transport Master Plans	-	•	11
12	Share of national gross domestic product (GDP) that is produced in urban areas		NA	NA	33.1 (2014/15)

Note: Alternative indicators used where data against recommended indicators are not available. Data sources are as follows (corresponding indicators are in square parenthesis):

^[1] World Development Indicator, Nepal, http://data.worldbank.org/indicator/EN.POP.SLUM.UR.ZS?locations=NP. [2] Nepal Living Standard Surveys. [3] World Development Indicator, Nepal, http://data.worldbank.org/indicator/SH.H2O.SAFE.UR.ZS?locations=NP. [4] World Development Indicator, Nepal, http://data.worldbank.org/indicator/SH.STA.ACSN.UR?locations=NP. [5] Nepal Living Standard Surveys. [6] Nepal Living Standard Surveys. [7] http://www.dotm.gov.np/en/vehicle-registration-record. [8.2] MoF (2015). [8.3] MoF (2015). [9] Communication with MoFALD. [10] Communication with MoFALD. [11] Communication with MoFALD. [12] MoF (2015).

Reference and Bibliography

- Acharya, Ballabh P., 1988. **Urban Land Pooling in Nepal: The Land Pooling Projects in Pokhara**, HSD Research Report No. 21, Thailand: Asian Institute of Technology.
- CAS, 2015. Constitution of Nepal, 2015 (Unofficial translation), Kathmandu: Constituent Assembly Secretariat.
- CCD, 2009. **Local Self-Governance**, Nepal Participatory Constitution Building, Booklet Series No. 4, Kathmandu: Centre for Constitutional Dialogue.
- Dhungel, D. N., M. R. Sapkota, M. Haug, and P. P. Regmi, 2011. **Decentralization in Nepal: Laws and Practices**, NIBR-rapport 2011:23, Oslo: Norwegian Institute for Urban and Regional Research.
- DUDBC, 2011. People housing program: access to safe housing to the extremely poor and marginalised people, Kathmandu: Government of Nepal, Department of Urban Development and Building Construction.
- DUDBC, 2014. **Business Plan**, Kathmandu: Government of Nepal, Department of Urban Development and Building Construction.
- DUDBC, 2064 BS. **National Urban Policy, 2064**, Kathmandu: Government of Nepal, Department of Urban Development and Building Construction.
- GTZ/udle, 2006. Responding to urban development needs in Nepal, Kathmandu: GTZ, udle.
- GTZ/udle, 2008. Local Property Tax in Nepal, Status Quo, Lessons Learnt and Recommendations, Kathmandu: GTZ/udle.
- Joshi, Jibgar, 1997. Planning for Sustainable Development, Kathmandu: Lajmina Joshi.
- Joshi, Jibgar, 2008. Planning Approaches in Nepal, Kathmandu: Lajmina Joshi.
- Joshi, Jibgar, 2009. **Regional Strategies for Sustainable Development in Nepal**, Kathmandu: Lajmina Joshi.
- Joshi, Jibga 2011. **Managing Environment and Cities for Sustainable Development,** Kathmandu: Lajmina Joshi.
- Joshi, Jibgar, 2013. Housing and Urban Development in Nepal, Kathmandu: Lajmina Joshi.
- Joshi, Jibgar, 2016. **Sustainability of Heritage Neighborhoods in Kathmandu**, International Journal of Social Science and Humanity, Vol. 6 No. 3.
- Joshi, Jibgar, *forthcoming*. **Urbanization and Inclusiveness of Cities in Nepal**. In: Asian Development Bank (ADB). Inclusive Urban Development for South Asia.
- Joshi, Kirti Kusum, 2007. **Optimization of Floor Area Ratio Regulation in a Growing City**, PhD dissertation. Tohoku University, Japan.
- Joshi, Kirti Kusum, and Kono, Tatsuhito, 2009. **Optimization of floor area ratio regulation in a growing city**, Regional Science and Urban Economics 39, 502 –511.
- LBFCS, 2011. Minimum Conditions and Performance Measures of Local Bodies in Nepal: An Overview, Assessment Years 2007/08-2010/11, Kathmandu: Government of Nepal, Local Bodies Fiscal Commission Secretariat.
- MoHPP, 1996. **National Plan of Action Nepal (Habitat II)**, Kathmandu: Government of Nepal, Ministry of Housing and Physical Planning.
- MoE, 2011. Climate Change Policy, 2011, Kathmandu: Government of Nepal, Ministry of Environment.
- MoE, 2011. **Status of Climate Change in Nepal**, Kathmandu: Ministry of Environment, Government of Nepal.
- MoF, 2015. **Economic Survey- Fiscal Year 2014/15**, Kathmandu: Government of Nepal, Ministry of Finance.

- MoF, 2016. **Budget Speech of Fiscal Year 2016/17**. Kathmandu: Government of Nepal, Ministry of Finance.
- MoFALD, 2016. Local Governance and Community Development Program-II, Progress Report (July 2015-March 2016), May 2016, Kathmandu: Government of Nepal, Ministry of Federal Affairs and Local Development.
- MoHA (1996). **National Action Plan on Disaster Management in Nepal**. Kathmandu: Government of Nepal, Ministry of Home Affairs.
- MoHA, 2009. **National Strategy for Disaster Risk Management**, Kathmandu: Government of Nepal, Ministry of Home Affairs.
- MoHA, 2013. Nepal Disaster Report, Kathmandu: Government of Nepal, Ministry of Home Affairs.
- MoLRM, 2072 BS. Land Use Policy, 2072 BS (in Nepali). Kathmandu: Government of Nepal, Ministry of Land Reform and Management.
- MoPE, 2016. Intended Nationally Determined Contributions (INDC) Communicated to the UNFCCC Secretariat, Kathmandu: Government of Nepal, Ministry of Population and Environment.
- MoPIT, 2013, **Nepal Road Safety Action Plan 2013-2020**, Kathmandu: Government of Nepal, Ministry of Physical Infrastructure and transport.
- MoPIT, 2014. **National Environmentally Sustainable Transport (EST) for Nepal**, Kathmandu: Government of Nepal, Ministry of Physical Infrastructure and Transport.
- MoPPW, 2007. **National Urban Policy, 2007**, Kathmandu: Government of Nepal, Ministry of Physical Planning and Works.
- MoPPW, 2009. **Nation Urban Water Supply and Sanitation Sector Policy**, Kathmandu: Government of Nepal, Ministry of Physical Planning and Works.
- MoPPW & ADB, 2010. Kathmandu Sustainable Urban Transport Project (R-PPTA 7243-REG), Final Report, Kathmandu: Government of Nepal, Ministry of Physical Planning and Works, and Asian Development Bank.
- MoSTE, 2013. **Subsidy Policy for Renewal Energy 2013**, Kathmandu: Government of Nepal, Ministry of Science, Technology and Environment.
- MoUD, 2012. **National Shelter Policy, 2012**, Kathmandu: Government of Nepal, Ministry of Urban Development.
- MoUD, 2013. **Gender Equality and Social Inclusion (GESI) Operational Guidelines, 2013**, Kathmandu: Government of Nepal, Ministry of Urban Development.
- MoUD, 2015. **National Urban Development Strategy, 2015**, Kathmandu: Government of Nepal, Ministry of Urban Development.
- MoUD, 2069 BS. **Vision Paper, 2069**, Kathmandu: Government of Nepal, Ministry of Urban Development.
- MoUD, 2071 BS. **National Housing Plan 2071**, Kathmandu: Government of Nepal, Ministry of Urban Development.
- NPC and ADB (2007). **Regional Development Strategy, TA 4752-NEP Final Report**. Kathmandu: Government of Nepal, National Planning Commission, and Asian Development Bank.
- NPC, 2003. **The Tenth Plan (Poverty Reduction Strategy Paper) 2002–2007 Summary,** Kathmandu: His Majesty's Government of Nepal, National Planning Commission.
- NPC, 2006. An Assessment of the Implementation of the Tenth Plan/PRSP PRSP Review 2005/06, Kathmandu: Government of Nepal, National Planning Commission.
- NPC, 2007. **Three Year Interim Plan (2007/08–2009/10)** Unofficial Translation, Kathmandu: Government of Nepal, National Planning Commission.

- NPC, 2010. **Three Year Plan Approach Paper (2010/11–2012/13)** Unofficial Translation, Kathmandu: Government of Nepal, National Planning Commission.
- NPC, 2011. Climate Resilient Planning, 2011, Kathmandu: Government of Nepal, National Planning Commission.
- NPC, 2013. **Thirteenth Plan (FY 2013/14 2015/16) Approach Paper**, Kathmandu: Government of Nepal, National Planning Commission.
- NPC, 2015. Sustainable Development Goals 2016-2030, National (Preliminary) Report, Kathmandu: Government of Nepal, National Planning Commission.
- NPC, 2015. **Sustainable Development Goals, 2016-2030**, National (Preliminary) Report. Kathmandu: Government of Nepal, National Planning Commission.
- NRA, 2016. **Nepal Earthquake 2015: Post Disaster Recovery Framework 2016-2020**. Kathmandu: Government of Nepal, National Reconstruction Authority.
- NSET, 2008. National Strategy for Disaster Risk Management in Nepal (Final Draft).
- Shrestha, Sunil Babu and Joshi, Kirti Kusum (2009). **Status of land readjustment in the world: Nepal**, in: "Urban Planning Methods: Land Readjustment and Urban Re-Development Projects", Municipal Planning Secretariat of São Paulo, Brazil.
- Shrestha, Sunil Babu, 2011. A Sustainable City Planning Methodology for the 21st Century (Concept of Food Green City).
- Shrestha, Sunil Babu, 2011. Developing Our Cities with Identities, Kathmandu: The Rising Nepal.
- Singh, Prashanta M. (2003). **Post Land Development Evaluation- A Case Study of Land Pooling Projects in Kathmandu Valley**, unpublished dissertation, Institute of Engineering, Tribhuvan University, Nepal.
- Steering Committee for National Sanitation Action, 2010. **Sanitation and Hygiene Master Plan**, Kathmandu: Government of Nepal, Steering Committee for National Sanitation Action.
- UNHABITAT, 2010. Nepal Urban Housing Sector Profile.
- UNHABITAT, 2011. Cities and Climate Change.

National Steering Committee for the Preparation of Habitat III Nepal National Report

Secretary, Ministry of Urban Development	Mr. Deependra Nath Sharma
Chairman	Mr. Arjun Kumar Karki
Chairman	Mr. Kishore Thapa
Joint Secretary, Housing and Building Division, Ministry	Mr. Shiya Hari Sharma
of Urban Development	Mr. Padma Kumar Mainalee
Member	Mr. Suresh Prakash Acharya
Joint Secretary, Physical Planning and Urban	Mr. Shambhu K.C.
Development Division, Ministry of Urban Development	Mr. Mahendra Subba
Member	Wii. Wanendra Subba
Joint Secretary, Water Supply Division, Ministry of	Mr. Awadh Kishore Mishra
Urban Development	
Member	
Joint Secretary, National Planning Commission	Mr. Jaya Narayan Acharya
Member	Mr. Gopinath Mainali
Joint Secretary, Ministry of Water Supply and Sanitation	Mr. Rajan Raj Pande
Member	, ,
Joint Secretary, MOFALD	Mr. Gopi Krishna Khanal
Member	•
Joint Secretary, Ministry of Physical Infrastructure and	Mr. Rabindra Nath Shrestha
Transport	
Member	
Joint Secretary, Ministry of Land Reform and	
Management	
Member	
Director General, Department of Urban Development	Mr. Shambhu K.C.
and Building Construction	Mr. Ramesh Prasad Singh
Member	
Director General, Department of Water Supply and	Mr. Iswari Prasad Poudel
Sanitation	
Member	
Programme manager, UN Habitat	Mr. Padma Sunder Joshi
Member	
FNCCI	Mr. Om Rajbhandari
Member	Mr. Surya Bhakta Sangachhe
Lumanti	Ms. Lajana Manandhar
Member	
Habitat for Humanity	
Member	36 II 1 D 1 1 36 "
Expert	Mr. Umesh Bahadur Malla,
Member	36.0
Senior Divisional Engineer, Ministry of Urban	Mr. Suman Salike
Development	
Member Secretary	

Technical Committee for the Preparation of Habitat III Nepal National Report

Joint Secretary, Ministry of Urban Development	Mr. Shiva Hari Sharma
Chairman	Mr. Padma Kumar Mainalee
	Mr. Suresh Prakash Acharya
Joint Secretary, National Planning Commission	Mr. Jaya Narayan Acharya
Member	Mr. Gopi Nath Mainali
Deputy Director General, Department of Urban Development	Mr. Rabi Shah
and Building Construction	Mr. Sunil Kumar Karna
Member	
Executive Director, Town Development Fund	Mr. Sushil Gyawali
Member	
Senior Divisional Engineer, Ministry of Urban Development	Mr. Ramita Shrestha
Member	
Regional and Urban Planners' Society of Nepal (RUPSON)	Mr. Kishor Kumar Jha
Member	
Expert	Mr. Umesh Bahadur Malla
Member	
Expert	Dr. Jibgar Joshi
Member	· · · · · · · · · · · · · · · · · · ·
Senior Divisional Engineer, Ministry of Urban Development	Mr. Suman Salike
Member Secretary	

Consultative Forums for the Preparation of Habitat III Nepal National Report

Forum	Coordinator	Member Secretary
Professional	Prof. Dr. Jib Raj Pokhrel, VC, NAST	Mr. Kishore Kumar Jha,
Organizations		RUPSON
Local Authorities	Mr. Dormani Paudel, MuAN	Mr. Kalanidhi Devkota,
		MuAN
NGO/ CBO/Civil	Mr. Narayan Prasad Kafle, Member	Mr. Ram Raj Bhattarai, Deputy
Society	Secretary, Social Welfare Council	Director, Social Welfare
		Council
Private sector	Mr. Om Rajbhandari, Chairman	Mr. Surya Bhakta Sangachhe,
	Housing sector, FNCCI	FNCCI
Youth	Mr. Tej Raj Pandey, Joint Secretary,	Mr. Raju Singh Bajiko,
	Ministry of Youth & Sports	National Youth Federation
		Nepal

Habitat III Nepal National Report Preparation Team

Ministry of Urban Development | Habitat III Secretariat

Mr. Shiva Hari Sharma Joint Secretary	Mr. Sharma is Joint Secretary at Ministry of Urban Development. He is also the Project Director of Earthquake Reconstruction Project related to housing, settlement, public building and urban infrastructure. He has worked as Deputy Director General at Department of Urban Development and Building Construction in all three sectors (housing, building, and urban development). He holds Master Degree in GIS for Urban planning from ITC, The Netherlands.
Mr. Padma Kumar Mainalee Joint Secretary	Mr. Mainalee is currently Deputy Director General at Department of Urban Development and Building Construction. He holds M. Arch in Human Settlement from Katholieke Universiteit Leuven, Belgium. He also holds Post Graduate Certificate in European Spatial Planning from University of Newcastle, Newcastle upon Tyne, United Kingdom.
Mr. Suresh Prakash Acharya Joint Secretary (former)	Mr. Acharya served as Joint Secretary at Ministry of Urban Development, and was retired from the position of Secretary at Ministry of Water Supply and Sanitation. He graduated in Civil Engineering from Punjab University, India and completed M.Sc. in Urban Planning from Tribhuvan University, Institute of Engineering, Nepal. While at Ministry of Urban Development, Mr. Acharya made notable contribution in developing several policies related to urban planning and housing, and also contributed in initiating the preparation of Habitat III Country Report.
Mr. Suman Salike Senior Divisional Engineer	Mr. Salike is Senior Divisional Engineer at Ministry of Urban Development. He has over 13 years of experience in the government service. Before joining the government service, Mr. Salike spent five years in the private sector in the field of building construction. He holds Master's Degree in Technology and Resources Management from Cologne University of Applied Science, Germany.
Ms. Monika Maharjan Engineer	Ms. Maharjan is an architect and an urban planner with M.Sc. in Urban Planning from Tribhuvan University, Institute of Engineering, Nepal. She has been working as an engineer at the Ministry of Urban Development since 2013.

Technical Team | Contributing Authors

Dr. Jibgar Joshi Team Leader	Dr. Joshi is an eminent urban and regional planner. He received his PhD in 1981 from Tribhuvan University. He was a Humphrey/SPURS fellow at MIT during the year 1987/88. He is the author of more than eight books including: Housing and Urban Development in Nepal (2013), Managing Environment and Cities for Sustainable Development (2011), and Regional Strategy for Development: A case study of Nepal (1985).		
Dr. Kirti Kusum Joshi Expert, Urban Planning and Urban Governance	Dr. Joshi earned Ph.D. in urban and regional planning from Tohoku University, Japan in 2007. He also holds M.Sc. in Urban Planning and B.E. in Civil Engineering, both from Tribhuvan University, Institute of Engineering, Nepal. Dr. Joshi has been a Fulbright postdoctoral scholar at Harvard University, USA; postdoctoral research fellow at Tohoku University, Japan; and visiting post-doctoral scholar at University of Indonesia, Indonesia. His papers have been published in leading international journals.		

Ms. Sangeeta Singh Dr. Sunil Babu Shrestha

Experts, Urban Environment and Housing

Ms. Singh is an Associate Professor and a PhD candidate at the Institute of Engineering with M.Sc. in Infrastructure Planning from the University of Stuttgart, Germany. She has published many research works especially in the field of eco-city. Ms. Singh has been a visiting scholar at Kyushu university, Japan and KU Leuven University, Belgium.

Dr. Shrestha is an urban and regional planner by profession, and has contributed in the preparation of Fourteenth National Plan of Nepal in the capacity of Member of National Planning Commission, Government of Nepal. He earned Doctor of Engineering in Environmental Development Engineering from Osaka Sangyo University, Japan, and M.Sc. in Urban Planning from Tribhuvan University, Institute of Engineering, Nepal.

Mr. Sanjaya Uprety Mr. Dibyeshwor Shrestha

Experts, Urban Demography and Urban Economy

Mr. Uprety completed Bachelor's degree in Architecture from School of Planning & Architecture, New Delhi, India in 1994. He holds M. Sc. in Urban Planning, and is expected to complete PhD in Urban Planning in December 2016. He serves as a faculty at the Institute of Engineering of Nepal. Professionally, he has worked in Nepal, Bhutan and India, and has expertise in participatory urban planning and development.

Mr. Shrestha served as Senior Economist at Department of Urban Development and Building Construction, Government of Nepal for more than three decades. He did M.A. in Economics from Tribhuvan University, Nepal; Environmental Planning for Developing Countries from Nottingham University, UK, and Environmental Management and Development from Australian National University, Australia. Mr. Shrestha was a Visiting Research Fellow at Institute of Developing Economies, Tokyo, Japan.

Mr. Rajendra Man Shrestha Ms. Barsha Chitrakar

Urban Planners

Mr. Shrestha is an urban planner with M.Sc. in Urban Planning Bachelor's Degree in Civil Engineering, both from Tribhuvan University, Institute of Engineering, Nepal. He served as Senior Divisional Engineer (now retired) at Ministry of Urban Development, Government of Nepal. Mr. Shrestha has over 20 years of experience in urban development sector, and 17 years of experience in soil conservation and watershed management sector.

Ms. Chitrakar is an urban planner with Master's Degree in International Cooperation and Urban Development from Technical University of Darmstadt, Germany and International University of Catalunya, Spain. She is currently working for Ministry of Urban Development as a consultant. Ms. Chitrakar is also working as a part-time faculty member at Kathmandu University, School of Arts.

About the Report

This Report evolved from intensive research, consultations and study on six thematic areas following the format given to all member states by Habitat III Secretariat for preparing their individual national reports.

The Report begins with "Introduction" where an attempt is made to define the New Urban Agenda for Nepal, the purpose being to make the New Urban Agenda clear to all the stakeholders and implementers. Based on the theme-specific outcomes and findings from the extensive consultations and research undertaken for the last two years by the Study Team and MoUD personnel, problems and issues being addressed by this agenda is summarized in this part after a brief background. The vision, goals and objectives are set. The expected impact, outcomes and outputs are also indicated.

The main body of the report is organized in six chapters corresponding to the six assigned thematic areas following the given format – description of the given issues, challenges and lessons learnt, future challenges and the New Urban Agenda.

The last part of the report is "Concluding Remarks", which mainly deals with implementation. For effective implementation of the Agenda, strategies with respect to building governance structure, managing urbanization and means of implementation are spelt out. It ends with mechanisms for Follow-up and Review and the Results Chain for the purpose of performance monitoring.

Plan of Action, case studies and indicators are given as annexes at the end of the Report.

© 2016 Government of Nepal, Ministry of Urban Development

Government of Nepal

Ministry of Urban Development

Singhadurbar, Kathmandu

Nepal

Email: info@moud.gov.np

Website: http://www.moud.gov.np